Community Plan Exemption Checklist

1650 Mission St. Suite 400 San Francisco, CA 94103-2479

Reception:

415.558.6378

415.558.6409

Planning

Planning Information: 415.558.6377

Case No.: **2015-004085ENV**

Project Address: 349 8th Street

Zoning: WMUG (Western SoMa Mixed Use District – General)

Western SoMa Special Use District 55-X Height and Bulk District

Block/Lot: 3755/054, 065, 006 Lot Size: 10,325 square feet

Plan Area: Western SoMa Community Area Plan Project Sponsor: Rodgers Street, LLC, (760) 214-8753

Staff Contact: Alana Callagy, (415) 575-8734, alana.callagy@sfgov.org

PROJECT DESCRIPTION

The 10,325 square foot (sf) project site is located midblock between Folsom and Harrison streets and extends from Eighth Street to Rodgers Street. The site contains three parcels (349 Eighth Street and 54 and 60 Rodgers Street) used as a surface vehicular parking lot with a total of approximately 30 spaces. The site is located in Block 3755, bound by Folsom, Seventh, Harrison, and Eighth streets, in San Francisco's South of Market (SoMa) neighborhood and is within the Western SoMa Mixed Use (WMUG) Zoning District and the 55-X Height and Bulk District. **Figure 1** (page 2) shows the location of the project.

The 349 Eighth Street Project (proposed project) would merge three lots (054, 065, and 066) on Block 3755 and construct a new five-story, 55-foot tall (65 feet tall with rooftop structures), mixed-use residential building with 38 residential units (approximately 40,880 square feet (sf)) and approximately 1,240 sf of ground floor commercial space.

The residential lobby and commercial space of the proposed project would share a frontage on Eighth Street. In addition to the lobby and commercial space, the first floor (which includes a ground floor with a Mezzanine level) would contain seven one-bedroom units. The second through fourth floors of the proposed project would contain four one-bedroom and four two-bedroom units, each. The fifth floor would contain one studio, three one-bedroom, two two-bedroom, and one three-bedroom units.

The project proposes a 1,400-sf inner courtyard, a 770-sf outer courtyard fronting Rodgers Street, and a 1,000-sf skybridge connecting portions of the fifth floor. Three of the seven one-bedroom units on the first floor would have private patios facing the inner courtyard and another three units would have balconies over the outer courtyard. The project proposes balconies for four of the units on the second floor, with two balconies over the inner courtyard and two over the outer courtyard. The project proposes balconies for two units on each of the third through fifth floors, with those balconies over the outer courtyard.

Figure 1. Project Site Location



The project proposes 38 Class I bicycle parking spaces on the ground floor in the center of the building and two Class II bicycle parking spaces along both Eighth and Rodgers streets. The project would remove the existing curb cuts on Eighth and Rodgers streets. No vehicle parking, below-grade levels, garage/basement, or curb-cuts are proposed.

Construction of the proposed project would occur over approximately 16 to 18 months. Construction equipment to be used would include backhoes, excavators, and construction cranes. The entire project site would be excavated to a depth of approximately four feet to accommodate the foundation with additional depths of two to three feet beyond (total depths of six to seven feet) for soil improvement measures. The total amount of excavation for the project would be approximately 1,530 cubic yards (cy) of soil.

Figure 2 (page 4) shows the site plan for the proposed project, and **Figures 3** through 7 (pages 5 through 9) show the floor plans, building elevations, and building sections.

PROJECT APPROVAL

The proposed project would require the following approvals:

- Large Project Authorization (Planning Commission)
- Building Permit (Department of Building Inspection)

The proposed project is subject to Large Project Authorization from the Planning Commission, which is the Approval Action for the project. The Approval Action date establishes the start of the 30-day appeal period for this CEQA exemption determination pursuant to Section 31.04(h) of the San Francisco Administrative Code.

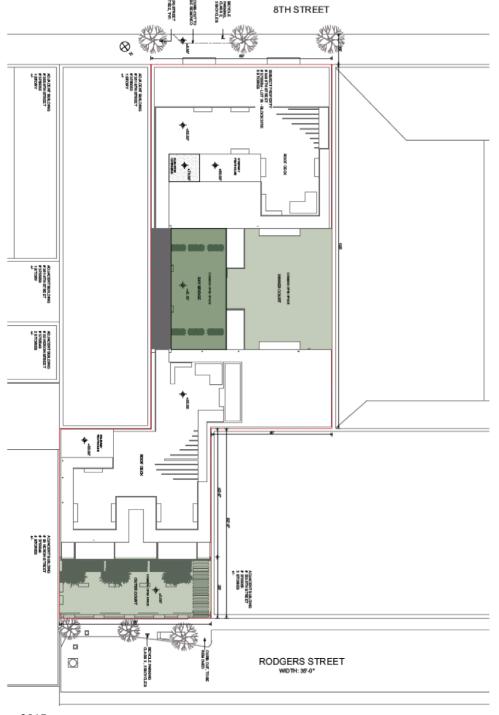


Figure 2. Proposed Site Plan and Rooftop Plan

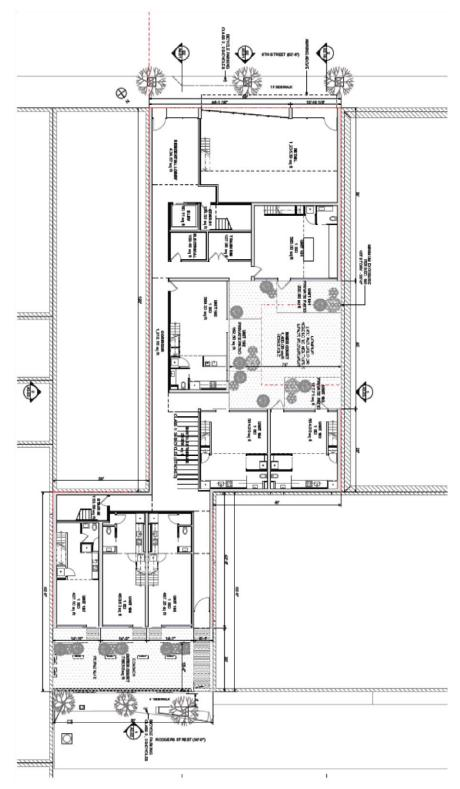


Figure 3. Proposed Ground Floor Plan

1

Figure 4. Proposed Mezzanine Floor Plan

1

Figure 5. Proposed 2nd Through 4th Floor Plans

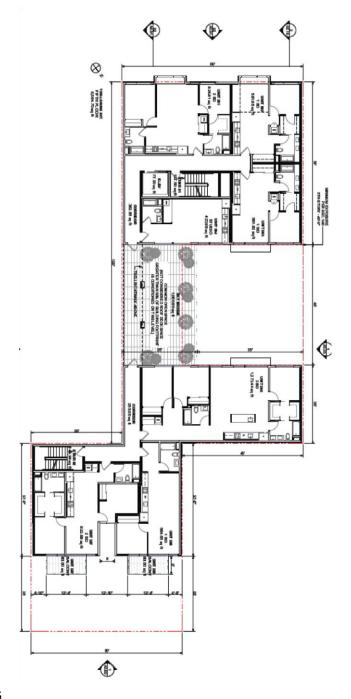


Figure 6. Proposed 5th Floor Plan

8TH STREET RODGERS STREET

Figure 7. Eighth and Rodgers Streets Elevations

EVALUATION OF ENVIRONMENTAL EFFECTS

This Community Plan Exemption (CPE) Checklist evaluates whether the environmental impacts of the proposed project are addressed in the Programmatic Environmental Impact Report for the Western SoMa Community Plan, Rezoning of Adjacent Parcels, and 350 Eighth Street Project (Western SoMa PEIR). The CPE Checklist indicates whether the proposed project would result in significant impacts that: (1) are peculiar to the project or project site; (2) were not identified as significant project-level, cumulative, or off-site effects in the PEIR; or (3) are previously identified significant effects, which as a result of substantial new information that was not known at the time that the Western SoMa PEIR was certified, are determined to have a more severe adverse impact than discussed in the PEIR. Such impacts, if any, will be evaluated in a project-specific Mitigated Negative Declaration or Environmental Impact Report. If no such topics are identified, the proposed project is exempt from further environmental review in accordance with Public Resources Code Section 21083.3 and CEQA Guidelines Section 15183.

Mitigation measures identified in the PEIR are discussed under each topic area, and measures that are applicable to the proposed project are listed at the end of this document.

CHANGES IN THE REGULATORY ENVIRONMENT

Since the certification of the Western SoMa PEIR in 2012, several new policies, regulations, statutes, and funding measures have been adopted, passed, or are underway that affect the physical environment and/or environmental review methodology for projects in the Western SoMa Plan Area. As discussed in each topic area referenced below, these policies, regulations, statutes, and funding measures have implemented or will implement mitigation measures or further reduce less-than-significant impacts identified in the PEIR:

- State statute regarding Aesthetics, Parking Impacts, effective January 2014, and state statute and Planning Commission resolution regarding automobile delay, and vehicle miles traveled, (VMT) effective March 2016 (see "Senate Bill 743" heading below);
- San Francisco Bicycle Plan update adoption in June 2009, Better Streets Plan adoption in 2010, Transit Effectiveness Project (aka "Muni Forward") adoption in March 2014, Vision Zero adoption by various City agencies in 2014, Proposition A and B passage in November 2014, the Transportation Sustainability Program² process, and state statute and Planning Commission resolution regarding automobile delay, and VMT effective March 2016 (see Checklist section "Transportation");
- San Francisco ordinance establishing Enhanced Ventilation Required for Urban Infill Sensitive Use Developments, Health Code Section 38 amended December 2014 (see "Air Quality" below);
- San Francisco Recreation and Open Space Element of the General Plan, adopted April 2014 (see "Recreation" below);
- San Francisco ordinance establishing Noise Regulations Related to Residential Uses Near Places of Entertainment effective June 2015 (see Checklist section "Noise");

-

San Francisco Planning Department. 2012. Western SoMa Community Plan, Rezoning of Adjacent Parcels, and 350 Eighth Street Project Final Environmental Impact Report (PEIR). Planning Department Case Nos. 2008.0877E and 2007.1035E, State Clearinghouse No. 2009082031. Certified December 6, 2012. Available: http://www.sf-planning.org/index.aspx?page=1893.

² San Francisco Planning Department. "Transportation Sustainability Program." Available: http://tsp.sfplanning.org>.

- San Francisco ordinance establishing Enhanced Ventilation Required for Urban Infill Sensitive Use Developments, amended December 2014 (see Checklist section "Air Quality"); and
- Article 22A of the Health Code amendments effective August 2013 (see Checklist section "Hazardous Materials").

SENATE BILL 743

Aesthetics and Parking

In accordance with CEQA Section 21099 – Modernization of Transportation Analysis for Transit Oriented Projects – aesthetics and parking shall not be considered in determining if a project has the potential to result in significant environmental effects, provided the project meets all of the following three criteria:

- a) The project is in a transit priority area;
- b) The project is on an infill site; and
- c) The project is residential, mixed-use residential, or an employment center.

The proposed project meets each of the above three criteria and thus, this checklist does not consider aesthetics or parking in determining the significance of project impacts under CEQA.³ Project elevations are included in the project description.

Automobile Delay and Vehicle Miles Traveled

In addition, CEQA Section 21099(b)(1) requires that the State Office of Planning and Research (OPR) develop revisions to the CEQA Guidelines establishing criteria for determining the significance of transportation impacts of projects that "promote the reduction of greenhouse gas emissions, the development of multimodal transportation networks, and a diversity of land uses." CEQA Section 21099(b)(2) states that upon certification of the revised guidelines for determining transportation impacts pursuant to Section 21099(b)(1), automobile delay, as described solely by level of service or similar measures of vehicular capacity or traffic congestion shall not be considered a significant impact on the environment under CEQA.

In January 2016, OPR published for public review and comment a <u>Revised Proposal on Updates to the CEQA Guidelines on Evaluating Transportation Impacts in CEQA</u>⁴ recommending that transportation impacts for projects be measured using a VMT metric. On March 3, 2016, in anticipation of the future certification of the revised CEQA Guidelines, the San Francisco Planning Commission adopted OPR's recommendation to use the VMT metric instead of automobile delay to evaluate the transportation impacts of projects (Resolution 19579). (Note: the VMT metric does not apply to the analysis of project impacts on non-automobile modes of travel such as riding transit, walking, and bicycling.) Therefore, impacts and mitigation measures from the Western SoMa PEIR associated with automobile delay are not discussed in this checklist, including PEIR Mitigation Measure M-TR-1c: Traffic Signal Optimization (8th/Harrison/I-80 WB off-ramp). Instead, a VMT impact analysis is provided in the Transportation section.

_

³ San Francisco Planning Department. Eligibility Checklist: CEQA Section 21099 – Modernization of Transportation Analysis for 349 8th Street, August 29, 2016. This document (and all other documents cited in this report, unless otherwise noted), is available for review at the San Francisco Planning Department, 1650 Mission Street, Suite 400 as part of Case File No. 2015-004085ENV.

⁴ This document is available online at: https://www.opr.ca.gov/s/sb743.php.

Тор	pics:	Significant Impact Peculiar to Project or Project Site	Significant Impact not Identified in PEIR	Significant Impact due to Substantial New Information	No Significant Impact not Previously Identified in PEIR
1.	LAND USE AND LAND USE PLANNING—Would the project:				
a)	Physically divide an established community?				
b)	Conflict with any applicable land use plan, policy, or regulation of an agency with jurisdiction over the project (including, but not limited to the general plan, specific plan, local coastal program, or zoning ordinance) adopted for the purpose of avoiding or mitigating an environmental effect?				
c)	Have a substantial impact upon the existing character of the vicinity?				\boxtimes

The Western SoMa PEIR determined that adoption of the Western SoMa Community Plan would not result in a significant impact related to land use and would not result in a cumulative loss of production, distribution, and repair uses. The Western SoMa PEIR anticipated that future development under the Community Plan would result in more cohesive neighborhoods and would include more clearly defined residential, commercial, and industrial areas. No mitigation measures were identified in the PEIR.

When the rezoning occurred, the project site was rezoned from SLR (Service/Light-Industrial/Residential) to WMUG (Western SoMa Mixed Use District – General). As currently presented, the proposed project meets the development density for the project site as proposed under the Western SoMa Community Plan. The Citywide Planning and Neighborhood Planning Divisions of the Planning Department have determined that the proposed project is permitted in the WMUG Zoning District and is consistent with the height, density, and land uses as specified in the Western SoMa Community Plan, maintaining the mixed character of the area by encouraging residential and commercial development. ^{5,6}

The project would not physically divide an established community, conflict with applicable land use regulations, or have a substantial impact upon the existing character of the vicinity. For these reasons, implementation of the proposed project would not result in significant impacts that were not identified in the Western SoMa PEIR related to land use and land use planning.

_

Adam Varat, Deputy Director of Citywide Planning, San Francisco Planning Department. 2016. Community Plan Exemption Eligibility Determination, Citywide Planning Analysis. 349 8th Street. July 25.

⁶ Jeff Joslin, Director of Current Planning. 2016. Community Plan Exemption Eligibility Determination, Current Planning Analysis. 349 8th Street. June 13.

Тор	ics:	Significant Impact Peculiar to Project or Project Site	Significant Impact not Identified in PEIR	Significant Impact due to Substantial New Information	No Significant Impact not Previously Identified in PEIR
2.	POPULATION AND HOUSING— Would the project:				
a)	Induce substantial population growth in an area, either directly (for example, by proposing new homes and businesses) or indirectly (for example, through extension of roads or other infrastructure)?				
b)	Displace substantial numbers of existing housing units or create demand for additional housing, necessitating the construction of replacement housing?				
c)	Displace substantial numbers of people, necessitating the construction of replacement housing elsewhere?				

One of the objectives of the Western SoMa Community Plan was to identify appropriate locations for housing to meet the Citywide demand for additional housing. The Western SoMa PEIR concluded that an increase in population in the Plan Area is expected to occur as a secondary effect of the rezoning and that any population increase would not, in itself, result in adverse physical effects, but would serve to advance key City policy objectives, such as providing housing in appropriate locations next to Downtown and other employment generators and furthering the City's Transit First policies. It was anticipated that the rezoning would result in an increase in both housing development and population in all of the Community Plan project area. The Western SoMa PEIR determined that the anticipated increase in population and density would not result in significant adverse physical effects on the environment. No mitigation measures were identified in the Western SoMa PEIR.

The project site currently contains no employees for the parking lot. The proposed mixed-use building would contain 38 dwelling units and 1,240 sf of ground-floor retail. These uses would be expected to add approximately 86 residents⁷ and approximately three employees⁸ to the site. These direct effects of the proposed project on population and housing are within the scope of the population growth anticipated under the Western SoMa Community Plan, and were evaluated in the Western SoMa PEIR.

For the above reasons, the proposed project would not result in significant impacts on population and housing that were not identified in the Western SoMa PEIR.

Based on an average household size of 2.26 persons per household in the City (2010 Census).

Based on a standard generation rate of 450 gsf of retail space per employee.

Тор	oics:	Significant Impact Peculiar to Project or Project Site	Significant Impact not Identified in PEIR	Significant Impact due to Substantial New Information	No Significant Impact not Previously Identified in PEIR
3.	CULTURAL AND PALEONTOLOGICAL RESOURCES—Would the project:				
a)	Cause a substantial adverse change in the significance of a historical resource as defined in §15064.5, including those resources listed in Article 10 or Article 11 of the San Francisco <i>Planning Code</i> ?				
b)	Cause a substantial adverse change in the significance of an archaeological resource pursuant to §15064.5?				
c)	Directly or indirectly destroy a unique paleontological resource or site or unique geologic feature?				
d)	Disturb any human remains, including those interred outside of formal cemeteries?				\boxtimes

Historic Architectural Resources

Pursuant to CEQA Guidelines Sections 15064.5(a)(1) and 15064.5(a)(2), historical resources are buildings or structures that are listed, or are eligible for listing, in the California Register of Historical Resources or are identified in a local register of historical resources, such as Articles 10 and 11 of the San Francisco Planning Code. The Western SoMa PEIR identified significant and unavoidable impacts related to causing a substantial adverse change in the significance of a historic resource through demolition.

The two parcels on-site bordering Rodgers Street (54 and 60 Rodgers Street/lots 65 and 66) are located within the Western SoMa Light Industrial and Residential Historic District; however, these two vacant lots on-site were found non-contributory to the district.⁹

The project site is currently a parking lot. Because no structures are present at the site, the mitigation measures outlined in the Western SoMa PEIR related to the demolition of historic resources would not be required.

The Western SoMa PEIR anticipated that project-specific construction activity could result in substantial damage to adjacent properties identified as historic resources. PEIR Mitigation Measures M-CP-7a (Protect Historical Resources from Adjacent Construction Activities) and M-CP-7b (Construction Monitoring Program for Historical Resources) require project sponsors, in consultation with the Planning Department, to determine whether historic buildings are within 100 feet (if pile driving is proposed) or 25 feet (if heavy equipment is proposed) of a construction site. If so, the project sponsor must ensure that contractors use all feasible means to avoid damage to those historic buildings during demolition and construction (PEIR Mitigation Measure M-CP-7a), and undertake a monitoring program to ensure that any such damage is documented and repaired (PEIR Mitigation Measure M-CP-7b). Pile driving would not be used for construction of the proposed project, but heavy equipment would be used for portions of

_

⁹ Western SoMa Light Industrial & Residential Historic District Department of Parks and Recreation Form 523L (2009), available at http://www.sf-planning.org/ftp/files/gis/SouthSoMa/Docs/DPR523D-WesternSOMALightResidential.pdf.

the construction. Of the two buildings immediately south of the project site, 351 Eighth Street is designated as a Category C – No Historic Resource Present/Not Age Eligible, and 20 Heron Street is designated as a Category A – Historic Resource Present. 20 Heron Street is within 25 feet of construction for the proposed project. The building immediately north and east of the project site (301, 333, and 335 Eighth, 1197 Folsom, and 6 Rodgers streets) is designated as a Category A - Historic Resource Present and is within 25 feet of construction for the proposed project. Accordingly and pursuant to PEIR Mitigation Measure M-CP-7a and PEIR Mitigation Measure M-CP-7b (identified in more detail as **Project Mitigation Measures 1** and **2** under Mitigation Measures at the end of this checklist), the project sponsor shall:

- 1. Incorporate into construction specifications a requirement that contractors use all feasible means to avoid damage to the nearby structures at 20 Heron; 301, 333, and 335 Eighth; 1197 Folsom; and 6 Rodgers streets; including use of construction techniques that reduce vibration, use of appropriate excavation shoring methods, and use of adequate security to minimize risks of vandalism and fire; and
- 2. Prepare and implement a monitoring program to minimize damage to adjacent historic buildings and to ensure that any such damage is documented and repaired.

With implementation of PEIR Mitigation Measures M-CP-7a and M-CP-7b (identified in this document as **Project Mitigation Measures 1** and **2**, respectively, on page 40), the proposed project would require implementation of protection methods and a monitoring program during construction in order to reduce these impacts to a less-than-significant level.

For these reasons, the proposed project would not result in significant impacts on historic architectural resources that were not identified in the Western SoMa Community Plan PEIR.

Archeological Resources

The Western SoMa PEIR determined that implementation of the Community Plan could result in significant impacts on archeological resources and identified two mitigation measures that would reduce these potential impacts to a less than-significant level. Western SoMa PEIR Mitigation Measures M-CP-4a: Project-Specific Preliminary Archeological Assessment and M-CP-4b: Procedures for Accidental Discovery of Archeological Resources apply to projects involving any soils-disturbing or soils-improving activities including excavation to a depth of five or more feet below grade.

Excavation to a depth of four feet would occur for foundations with additional depths of two to three feet beyond the foundation (total depths of six to seven feet) for soil improvement measures for the proposed project. Therefore, PEIR Mitigation Measure M-CP-4a would apply to the project. The archeological testing program required as part of PEIR Mitigation Measure M-CP-4a, as discussed below, would nullify the need for an accidental discovery program; therefore, PEIR Mitigation Measure M-CP-4b would not apply to the project.

As part of project implementation of PEIR Mitigation Measure M-CP-4a, the Planning Department's archeologists conducted a Preliminary Archeology Review (PAR) of the project site and the proposed project.¹⁰ The PAR determined that the potential of the project to adversely affect archeological resources

_

¹⁰ San Francisco Planning Department. 2016. Archeological Review. April 14, 2016.

would be avoided by implementation of the Planning Department's Third Standard Archeological Mitigation Measure (Archeological Testing). Therefore, in accordance with PEIR Mitigation Measure M-CP-4a (**Project Mitigation Measure 3** on page 41), the project sponsor would be required to retain the services of an archaeological consultant from the rotational Department Qualified Archaeological Consultants List maintained by the Planning Department archaeologists, and the selected archeological consultant would be required to undertake an archeological testing program as specified in **Project Mitigation Measure 3** on page 41. The project would not result in significant impacts related to archeological resources with implementation of this mitigation measure.

For the reasons above, the proposed project would not result in significant impacts on cultural resources that were not identified in the Western SoMa PEIR.

Тор	ics:	Significant Impact Peculiar to Project or Project Site	Significant Impact not Identified in PEIR	Significant Impact due to Substantial New Information	No Significant Impact not Previously Identified in PEIR
4.	TRANSPORTATION AND CIRCULATION—Would the project:				
a)	Conflict with an applicable plan, ordinance or policy establishing measures of effectiveness for the performance of the circulation system, taking into account all modes of transportation including mass transit and non-motorized travel and relevant components of the circulation system, including but not limited to intersections, streets, highways and freeways, pedestrian and bicycle paths, and mass transit?				
b)	Conflict with an applicable congestion management program, including but not limited to level of service standards and travel demand measures, or other standards established by the county congestion management agency for designated roads or highways?				
c)	Result in a change in air traffic patterns, including either an increase in traffic levels, obstructions to flight, or a change in location, that results in substantial safety risks?				
d)	Substantially increase hazards due to a design feature (e.g., sharp curves or dangerous intersections) or incompatible uses?				
e)	Result in inadequate emergency access?				\boxtimes
f)	Conflict with adopted policies, plans, or programs regarding public transit, bicycle, or pedestrian facilities, or otherwise decrease the performance or safety of such facilities?				

The Western SoMa PEIR anticipated that growth resulting from the zoning changes would not result in significant impacts related to pedestrians, bicyclists, emergency access, or construction. Because the proposed project is within the development projected under the Western SoMa Community Plan, there would be no additional impacts on pedestrians, bicyclists, emergency access, or construction beyond those analyzed in the Western SoMa PEIR. Transportation system improvements included as part of the

Western SoMa Plan were identified to have significant impacts related to loading, but the impact was reduced to less than significant with mitigation. However, the impact related to removal of on-street loading spaces along Folsom Street and mitigation was applicable if yellow commercial vehicle freight loading spaces are removed. The proposed project site does not contain yellow commercial vehicle freight loading spaces and, therefore, the mitigation measure is not applicable.

There are no impacts particular to the project or the project site. Accordingly, consistent with the Western SoMa PEIR, the proposed project would not conflict with any applicable transportation plans, ordinances, policies, or programs.

The Western SoMa PEIR anticipated that adoption of the Western SoMa Community Plan could result in significant impacts on traffic, transit, and loading, and identified four transportation mitigation measures. One mitigation measure reduced loading impacts to less than significant. Even with mitigation, however, it was anticipated that the significant adverse traffic impacts and the cumulative impacts on transit lines could not be fully mitigated. Thus, these impacts were found to be significant and unavoidable.

As discussed above under "SB 743," in response to state legislation that called for removing automobile delay from CEQA analysis, the Planning Commission adopted Resolution 19579 replacing automobile delay with a VMT metric for analyzing transportation impacts of a project. Therefore, impacts and mitigation measures from the Western SoMa PEIR associated with automobile delay are not discussed in this checklist.

The Western SoMa PEIR did not evaluate VMT or the potential for induced automobile travel. The VMT Analysis presented below evaluates the project's transportation effects using the VMT metric.

The project site is not located within an airport land use plan area, or in the vicinity of a private airstrip. Therefore, the Community Plan Exemption Checklist topic 4c is not applicable.

Vehicle Miles Traveled Analysis

Many factors affect travel behavior. These factors include density, diversity of land uses, design of the transportation network, access to regional destinations, distance to high-quality transit, development scale, demographics, and transportation demand management. Typically, low-density development at great distance from other land uses, located in areas with poor access to non-private vehicular modes of travel, generate more automobile travel compared to development located in urban areas, where a higher density, mix of land uses, and travel options other than private vehicles are available.

Given these travel behavior factors, San Francisco has a lower VMT ratio than the nine-county San Francisco Bay Area region. In addition, some areas of the City have lower VMT ratios than other areas of the City. These areas of the City can be expressed geographically through transportation analysis zones. Transportation analysis zones are used in transportation planning models for transportation analysis and other planning purposes. The zones vary in size from single city blocks in the downtown core, multiple blocks in outer neighborhoods, to even larger zones in historically industrial areas like the Hunters Point Shipyard.

The San Francisco County Transportation Authority (Transportation Authority) uses the San Francisco Chained Activity Model Process (SF-CHAMP) to estimate VMT by private automobiles and taxis for different land use types. Travel behavior in SF-CHAMP is calibrated based on observed behavior from the California Household Travel Survey 2010-2012, Census data regarding automobile ownership rates and county-to-county worker flows, and observed vehicle counts and transit boardings. SF-CHAMP uses a synthetic population, which is a set of individual actors that represents the Bay Area's actual

population, who make simulated travel decisions for a complete day. The Transportation Authority uses tour-based analysis for office and residential uses, which examines the entire chain of trips over the course of a day, not just trips to and from the project. For retail uses, the Transportation Authority uses trip-based analysis, which counts VMT from individual trips to and from the project (as opposed to entire chain of trips). A trip-based approach, as opposed to a tour-based approach, is necessary for retail projects because a tour is likely to consist of trips stopping in multiple locations, and the summarizing of tour VMT to each location would over-estimate VMT. ^{11,12}

For residential development, the existing regional average daily VMT per capita is 17.2.¹³ For office development, regional average daily work-related VMT per employee is 19.1. For retail development, regional average daily retail VMT per employee is 14.9. ¹⁴ Average daily VMT for those two land uses is projected to decrease in future 2040 cumulative conditions. Refer to Table 1: Daily Vehicle Miles Traveled, which includes the transportation analysis zone in which the project site is located, 629.

Table 1 Daily Vehicle Miles Traveled

		Existing			Cumulative 2040		
Land Use	Bay Area Regional Average	Bay Area Regional Average minus 15%	TAZ 629	Bay Area Regional Average	Bay Area Regional Average minus 15%	TAZ 629	
Households (Residential)	17.2	14.6	2.1	16.1	13.7	1.8	
Employment (Retail)	14.9	12.6	9.0	14.6	12.4	8.7	

A project would have a significant effect on the environment if it would cause substantial additional VMT. The State Office of Planning and Research's *Revised Proposal on Updates to the CEQA Guidelines on Evaluating Transportation Impacts in CEQA* ("proposed transportation impact guidelines") recommends screening criteria to identify types, characteristics, or locations of projects that would not result in significant impacts to VMT. If a project meets one of the three screening criteria provided (Map-Based Screening, Small Projects, and Proximity to Transit Stations), then it is presumed that VMT impacts would be less than significant for the project and a detailed VMT analysis is not required. Map-Based Screening is used to determine if a project site is located within a transportation analysis zone that exhibits low levels of VMT; Small Projects are projects that would generate fewer than 100 vehicle trips

¹¹ To state another way: a tour-based assessment of VMT at a retail site would consider the VMT for all trips in the tour, for any tour with a stop at the retail site. If a single tour stops at two retail locations, for example, a coffee shop on the way to work and a restaurant on the way back home, then both retail locations would be allotted the total tour VMT. A trip-based approach allows us to apportion all retail-related VMT to retail sites without double-counting.

¹² San Francisco Planning Department, Executive Summary: Resolution Modifying Transportation Impact Analysis, Appendix F, Attachment A, March 3, 2016.

 $^{^{\}rm 13}$ Includes the VMT generated by the households in the development.

¹⁴ Retail travel is not explicitly captured in SF-CHAMP, rather, there is a generic "Other" purpose which includes retail shopping, medical appointments, visiting friends or family, and all other non-work, non-school tours. The retail efficiency metric captures all of the "Other" purpose travel generated by Bay Area households. The denominator of employment (including retail; cultural, institutional, and educational; and medical employment; school enrollment, and number of households) represents the size, or attraction, of the zone for this type of "Other" purpose travel.

per day; and the Proximity to Transit Stations criterion includes projects that are within a half mile of an existing major transit stop, have a floor area ratio of greater than or equal to 0.75, vehicle parking that is less than or equal to that required or allowed by the Planning Code without conditional use authorization, and are consistent with the applicable Sustainable Communities Strategy.

Table 1 identifies the regional VMT, 15 percent below the regional average VMT, and the VMT in the transportation analysis zone (TAZ) in which the project site is located (629). In TAZ 629, the existing average daily household VMT per capita is 2.1 and the existing average daily retail employee VMT per capita is 9.0. The TAZ 629 VMT averages are more than 15 percent below the existing regional VMT averages of 17.2 and 14.9, respectively, and the proposed project would not result in substantial additional VMT. ¹⁵ Table 1 also identifies the future 2040 regional average VMT, 15 percent below the regional average VMT, and the VMT in the TAZ in which the project is located. In TAZ 629, the future 2040 average daily household VMT per capita is 1.8 and the future 2040 average daily retail employee VMT per capita is 8.7. These averages are more than 15 percent below the future 2040 regional VMT averages of 16.1 and 14.6, respectively, and the proposed project would not result in substantial additional VMT. ¹⁶ Therefore, the proposed project would not cause substantial additional VMT and impacts would be less than significant.

Trip Generation

The proposed project involves construction of a 40,880-sf mixed-use building containing 38 dwelling units and 1,240 sf of ground-floor retail. The proposed residential units would be comprised of one studio, 22 one-bedroom, 14 two-bedroom, and one three-bedroom units over the five floors. The project would provide Class I bicycle parking on the ground floor in the center of the building and Class II bicycle parking along both Eighth and Rodgers streets.

Localized trip generation of the proposed project was calculated using a trip-based analysis and information in the 2002 Transportation Impacts Analysis Guidelines for Environmental Review (SF Guidelines) developed by the San Francisco Planning Department.¹⁷ The proposed project would generate an estimated 509 person trips (inbound and outbound) on a weekday daily basis, consisting of 168 person trips by auto, 120 transit trips, 166 walk trips, and 55 trips by other modes. During the p.m. peak hour, the proposed project would generate an estimated 73 person trips, consisting of 23 person trips by auto (125 vehicle trips accounting for vehicle occupancy data for this Census Tract), 18 transit trips, 23 walk trips, and 8 trips by other modes. It should be noted, it is possible that the proposed project would generate fewer daily and p.m. peak-hour vehicle trips at the project site than the existing surface parking lot for 30 vehicles, given the proposed project is not providing any off-street parking.

Transit

PEIR Mitigation Measure M-C-TR-2: Impose Development Impact Fees to Offset Transit Impacts was adopted to address significant transit impacts. Subsequently, as part of the Transportation Sustainability Program the San Francisco Board of Supervisors approved amendments to the San Francisco Planning Code, referred to as the Transportation Sustainability Fee (Ordinance 200-154, effective December 25,

San Francisco Planning Department, Eligibility Checklist for CEQA Section 21099: Modernization of Transportation Analysis, 349 8th Street, August 31, 2016.

¹⁶ Ibid.

¹⁷ San Francisco Planning Department, Transportation Calculations for 349 8th Street, August 31, 2016.

2015).¹⁸ The Transportation Sustainability Fee updated, expanded, and replaced the prior Transit Impact Development Fee. The proposed project would be subject to the Transportation Sustainability Fee.

The SFMTA is implementing the Transit Effectiveness Project (TEP), which was approved by the San Francisco Municipal Transportation Agency (SFMTA) Board of Directors in March 2014. The TEP (now called Muni Forward) involved system-wide review and evaluation, and made recommendations to improve service and increase transportation efficiency. Service improvements have been made along several routes with the Western SoMa Plan Area, including the 8-AX, 8-BX, 14, 14R, 19, 27, and 47 transit lines.

San Francisco Transportation and Road Improvement Bond, Proposition A, approved in November 2014, authorized the city to borrow \$500 million through issuing general obligation bonds in order to meet transportation infrastructure needs of the city. The projects to be funded include Muni Forward projects; pedestrian, bicycle, and vehicle, safety programs; transit vehicle maintenance. San Francisco Adjusting Transportation Funding for Population Growth, Proposition B, also approved in November 2014, increases the base contribution to SFMTA by a percentage equal to the city's annual population increase.

The project site is located within a quarter mile of several local transit lines including San Francisco Municipal Railway (Muni) lines 12-Folsom/Pacific, 19-Polk, 27-Bryant, and 47-Van Ness bus lines. The proposed project would be expected to generate 120 daily transit trips, including 18 during the p.m. peak hour. Given the wide availability of nearby transit, the addition of 18 p.m. peak hour transit trips would be accommodated by existing capacity. As such, the proposed project would not result in unacceptable levels of transit service or cause a substantial increase in delays or operating costs such that significant adverse impacts in transit service could result.

The Western SoMa Community Plan PEIR identified less-than-significant impacts relating to exceedance of the capacity utilization standards for Muni lines or regional transit providers, or a substantial increase in delays or operating costs. However, the Western SoMa Community Plan PEIR identified significant cumulative (2030) transit impacts for the "Other Lines" corridor, which includes the J-Church, 10-Townsend, 12–Folsom/Pacific, 19-Polk, and 27-Bryant routes within the Southeast Screenline related to additional programmatic growth. The Western SoMa PEIR identified PEIR Mitigation Measure M-C-TR-2 to impose development impact fees. Even with this mitigation, however, the cumulative transit impact of the Western SoMa Plan Area development was found to be significant and unavoidable and a Statement of Overriding Considerations related to this impact was adopted as part of the PEIR Certification and Plan approval. The proposed project's 18 p.m. peak hour transit trips would represent a less than one percent contribution to both the "Other Lines" corridor and the Southeast Screenline. As such, the proposed project would not make a cumulatively considerable contribution to the unacceptable levels of cumulative transit service identified in the Western SoMa PEIR. PEIR Mitigation Measure M-C-TR-2 is, therefore, not applicable to the proposed project. However, as discussed above, the proposed project would be subject to the Transportation Sustainability Fee.

Conclusion

For the above reasons, the proposed project would not result in significant impacts that were not identified in the Western SoMa Community Plan PEIR related to transportation and circulation and

-

¹⁸ Two additional files were created at the Board of Supervisors for TSF regarding hospitals and health services, grandfathering, and additional fees for larger projects: see Board file nos. 151121 and 151257.

would not contribute considerably to cumulative transportation and circulation impacts that were identified in the Western SoMa PEIR. No mitigation would be warranted.

Тор	ics:	Significant Impact Peculiar to Project or Project Site	Significant Impact not Identified in PEIR	Significant Impact due to Substantial New Information	No Significant Impact not Previously Identified in PEIR
5.	NOISE—Would the project:				
a)	Result in exposure of persons to or generation of noise levels in excess of standards established in the local general plan or noise ordinance, or applicable standards of other agencies?				
b)	Result in exposure of persons to or generation of excessive groundborne vibration or groundborne noise levels?				
c)	Result in a substantial permanent increase in ambient noise levels in the project vicinity above levels existing without the project?				
d)	Result in a substantial temporary or periodic increase in ambient noise levels in the project vicinity above levels existing without the project?				
e)	For a project located within an airport land use plan area, or, where such a plan has not been adopted, in an area within two miles of a public airport or public use airport, would the project expose people residing or working in the area to excessive noise levels?				
f)	For a project located in the vicinity of a private airstrip, would the project expose people residing or working in the project area to excessive noise levels?				
g)	Be substantially affected by existing noise levels?				\boxtimes

The Western SoMa PEIR determined that implementation of the Western Soma Area Plan would result in significant noise impacts during construction activities and due to conflicts between noise-sensitive uses in proximity to traffic-generated noise levels along major streets throughout the plan area. The Western SoMa PEIR identified six noise mitigation measures, three of which may be applicable to subsequent development projects.¹⁹ These mitigation measures would reduce noise impacts from construction and noisy land uses to less-than-significant levels.

¹⁹ Western SoMa PEIR Mitigation Measures M-NO-1a, M-NO-1b, and M-NO-1d address the siting of sensitive land uses in noisy environments. In a decision issued on December 17, 2015, the California Supreme Court held that CEQA does not generally require an agency to consider the effects of existing environmental conditions on a proposed project's future users or residents except where a project or its residents may exacerbate existing environmental hazards (California Building Industry Association v. Bay Area Air Quality Management District, December 17, 2015, Case No. S213478. Available at:

http://www.courts.ca.gov/opinions/documents/S213478.PDF). As noted above, the Western SoMa PEIR determined that incremental increases in traffic-related noise attributable to implementation of the Western SoMa Area Plan would be less than significant, and thus would not exacerbate the existing noise environment. Therefore, Western SoMa PEIR Mitigation Measures M-NO-1a, M-NO-1b, and M-NO-1d are not applicable. Nonetheless, for all noise sensitive uses, the general requirements for adequate interior noise levels of PEIR Mitigation Measures M-NO-1a, M-NO-1b are met by compliance with the acoustical standards required under the California Building Standards Code (California Code of Regulations Title 24).

The proposed project would be subject to the following interior noise standards, which are described for informational purposes. The California Building Standards Code (Title 24) establishes uniform noise insulation standards. The Title 24 acoustical requirement for residential structures is incorporated into Section 1207 of the San Francisco Building Code and requires these structures be designed to prevent the intrusion of exterior noise so that the noise level with windows closed, attributable to exterior sources, shall not exceed 45 dBA in any habitable room. Title 24 allows the project sponsor to choose between a prescriptive or performance-based acoustical requirement for non-residential uses. Both compliance methods require wall, floor/ceiling, and window assemblies to meet certain sound transmission class or outdoor-indoor sound transmission class ratings to ensure that adequate interior noise standards are achieved. In compliance with Title 24, the San Francisco Department of Building Inspection (DBI) would review the final building plans to ensure that the building wall, floor/ceiling, and window assemblies meet Title 24 acoustical requirements. If determined necessary by DBI, a detailed acoustical analysis of the exterior wall and window assemblies may be required.

Construction Noise

PEIR Mitigation Measures M-NO-2a: General Construction Noise Control Measures and M-NO-2b: Noise Control Measures during Pile Driving require implementation of noise controls during construction in order to reduce construction-related noise impacts. The proposed project would involve construction of a five-story mixed-use building and, therefore, would contribute to construction-related noise impacts. The project would be subject to PEIR Mitigation Measure M-NO-2a—detailed under **Project Mitigation Measure 4** on page 44—in order to reduce these impacts to a less-than-significant level. The project would not include pile driving; therefore, PEIR Mitigation Measure M-NO-2b would not apply to the proposed project.

In addition, all construction activities for the proposed project (occurring over the course of approximately 16 to 18 months) would be subject to and would comply with the San Francisco Noise Ordinance (Article 29 of the San Francisco Police Code) (Noise Ordinance). The Noise Ordinance requires that construction work be conducted in the following manner: (1) noise levels of construction equipment, other than impact tools, must not exceed 80 dBA²⁰ (L_{dn})²¹ at a distance of 100 feet from the source (the equipment generating the noise); (2) impact tools must have intake and exhaust mufflers that are approved by the Director of Public Works or the Director of DBI to best accomplish maximum noise reduction; and (3) if the noise from the construction work would exceed the ambient noise levels at the site property line by 5 dBA, the work must not be conducted between 8:00 p.m. and 7:00 a.m. unless the Director of Public Works authorizes a special permit for conducting the work during that period.

DBI is responsible for enforcing the Noise Ordinance for private construction projects during normal business hours (8:00 a.m. to 5:00 p.m.). The Police Department is responsible for enforcing the Noise Ordinance during all other hours. Nonetheless, during the construction period for the proposed project, occupants of the nearby properties could be disturbed by construction noise. Times may occur when noise could interfere with indoor activities in nearby residences and other businesses near the project site

²⁰ The dBA, or A-weighted decibel, refers to a scale of noise measurement that approximates the range of sensitivity of the human ear to sounds of different frequencies. On this scale, the normal range of human hearing extends from about 0 dBA to about 140 dBA. A 10-dBA increase in the level of a continuous noise represents a perceived doubling of loudness.

²¹ The L_{dn} is the L_{eq}, or Energy Equivalent Level, of the A-weighted noise level over a 24-hour period with a 10 dB penalty applied to noise levels between 10:00 p.m. to 7:00 a.m. The L_{eq} is the level of a steady noise which would have the same energy as the fluctuating noise level integrated over the time period of interest.

and may be considered an annoyance by occupants of nearby properties. The increase in noise in the project area during project construction would not be considered a significant impact of the proposed project, because the construction noise would be temporary (approximately 16 to 18 months), intermittent, and restricted in occurrence and level, because the contractor would be subject to and would comply with the Noise Ordinance. Compliance with the Noise Ordinance would further reduce any construction-related noise effects on nearby residences.

Operational Noise

Western SoMa PEIR Mitigation Measure M-NO-1c: Siting of Noise-Generating Uses requires a noise analysis for new development including commercial, industrial, or other uses that would be expected to generate noise levels in excess of ambient noise in the project vicinity in order to reduce potential conflicts between existing sensitive receptors and new noise-generating uses. The proposed project includes retail use on the ground floor that could be considered a noise-generating use, depending on the ultimate occupant/tenant of the space. However, the proposed retail use would comply with the land use noise compatibility requirements in the San Francisco General Plan and Police Code Section 2909, would not adversely affect nearby noise-sensitive uses, and there would be no particular circumstances about the project site that appear to warrant heightened concern about noise levels that would be generated by the proposed retail use. Therefore, PEIR Mitigation Measure M-NO-1c would not apply to the proposed project.

Additionally, the proposed project is located within 300 feet of a place of entertainment (Driftwood at 1225 Folsom Street and Cat Club at 1190 Folsom Street) and would be subject to the Noise Regulations Relating to Residential Uses Near Places of Entertainment (Ordinance 70-15, effective June 19, 2015). The intent of these regulations is to address noise conflicts between residential uses in noise critical areas, such as in proximity to highways and other high-volume roadways, railroads, rapid transit lines, airports, nighttime entertainment venues or industrial areas. In accordance with the adopted regulations, residential structures to be located where the day-night average sound level (Ldn) or community noise equivalent level (CNEL) exceeds 60 decibels shall require an acoustical analysis with the application of a building permit showing that the proposed design would limit exterior noise to 45 decibels in any habitable room. Furthermore, the regulations require the Planning Department and Planning Commission to consider the compatibility of uses when approving residential uses adjacent to or near existing permitted places of entertainment and take all reasonably available means through the City's design review and approval processes to ensure that the design of new residential development projects take into account the needs and interests of both the places of entertainment and the future residents of the new development.

The project site is not located within an airport land use plan area, within two miles of a public airport, or in the vicinity of a private airstrip. Therefore, the Community Plan Exemption Checklist topics 5e and 5f are not applicable.

For the above reasons, the proposed project would not result in significant noise impacts that were not identified in the Western SoMa PEIR.

Тор	ics:	Significant Impact Peculiar to Project or Project Site	Significant Impact not Identified in PEIR	Significant Impact due to Substantial New Information	No Significant Impact not Previously Identified in PEIR
6.	AIR QUALITY—Would the project:				
a)	Conflict with or obstruct implementation of the applicable air quality plan?				\boxtimes
b)	Violate any air quality standard or contribute substantially to an existing or projected air quality violation?				
c)	Result in a cumulatively considerable net increase of any criteria pollutant for which the project region is non-attainment under an applicable federal, state, or regional ambient air quality standard (including releasing emissions which exceed quantitative thresholds for ozone precursors)?				
d)	Expose sensitive receptors to substantial pollutant concentrations?				\boxtimes
e)	Create objectionable odors affecting a substantial number of people?				\boxtimes

The Western SoMa PEIR identified significant and unavoidable impacts related to violation of an air quality standard, uses that emit Diesel Particulate Matter (DPM), and construction emissions. The Western SoMa PEIR identified five mitigation measures that would help reduce air quality impacts; however, they would not be able to reduce these impacts to a less-than-significant level.

Construction Fugitive Dust

To reduce construction dust impacts, the San Francisco Board of Supervisors approved a series of amendments to the San Francisco Building and Health Codes, generally referred to as the Construction Dust Control Ordinance (Ordinance 176-08, effective July 30, 2008). The intent of the Construction Dust Control Ordinance is to reduce the quantity of fugitive dust generated during site preparation, demolition, and construction work in order to protect the health of the general public and of on-site workers, minimize public nuisance complaints, and avoid orders to stop work by DBI. Project-related construction activities would result in construction dust, primarily from ground-disturbing activities. The proposed project would disturb less than a half of an acre. Therefore, in compliance with the Construction Dust Control Ordinance, the project sponsor and contractor responsible for construction activities at the project site would be required to control construction dust on the site through a combination of watering disturbed areas, covering stockpiled materials, street and sidewalk sweeping, and other measures. Compliance with the regulations and procedures set forth by the San Francisco Dust Control Ordinance would ensure that construction dust impacts would not be significant.

Construction and Operational Criteria Air Pollutants

The Bay Area Air Quality Management District's (BAAQMD) CEQA Air Quality Guidelines (Air Quality Guidelines)²² provide screening criteria for determining whether a project's criteria air pollutant emissions would violate an air quality standard, contribute to an existing or projected air quality violation, or result in a cumulatively considerable net increase in criteria air pollutants. Pursuant to the

²² Bay Area Air Quality Management District. CEQA Air Quality Guidelines. Updated May 2011.

Air Quality Guidelines, projects that meet the screening criteria do not have a significant impact related to criteria air pollutants. Because 38 dwelling units and 1,240 sf of retail space are proposed, criteria air pollutant emissions during construction and operation of the proposed project would be below the Air Quality Guidelines screening criteria. Therefore, the project would not have a significant impact related to criteria air pollutants, and a detailed air quality assessment is not required.

PEIR Mitigation Measure M-AQ-2: Transportation Demand Management Strategies for Future Development Projects is required for projects generating more than 3,500 vehicle trips resulting in excessive criteria pollutant emissions. The proposed project would generate approximately 125 daily vehicle trips. Therefore, PEIR Mitigation Measure M-AQ-2 would not apply to the proposed project;, however, the proposed project could be subject to the Transportation Demand Management Ordinance, if effective at the time of project approval.

Health Risk

Subsequent to certification of the Western SoMa PEIR, San Francisco Board of Supervisors approved a series of amendments to the San Francisco Building and Health Codes, referred to as the Enhanced Ventilation Required for Urban Infill Sensitive Use Developments or Health Code, Article 38 (amended December 8, 2014) (Article 38). The purpose of Article 38 is to protect the public health and welfare by establishing an Air Pollutant Exposure Zone and imposing an enhanced ventilation requirement for all urban infill sensitive use development within the Air Pollutant Exposure Zone. The Air Pollutant Exposure Zone as defined in Article 38 are areas that, based on modeling of all known air pollutant sources, exceed health protective standards for cumulative fine particulate matter (PM2.5) concentration, cumulative excess cancer risk, and incorporates health vulnerability factors and proximity to freeways. Projects within the Air Pollutant Exposure Zone, such as the proposed project, require special consideration to determine whether the project's activities would expose sensitive receptors to substantial air pollutant concentrations or add emissions to areas already adversely affected by poor air quality.

Construction

Western SoMa PEIR Mitigation Measure M-AQ-7: Construction Emissions Minimization Plan for Health Risks and Hazards require projects to maintain and operate construction equipment so as to minimize exhaust emissions of particulates and other pollutants. For projects with construction activities located in an Air Pollutant Exposure Zone, compliance with PEIR Mitigation Measure M-AQ-7 would require submittal of a Construction Emissions Minimization Plan to the Environmental Review Officer for review and approval. Construction activities from the proposed project would result in DPM and other toxic air contaminants (TAC) from equipment exhaust, construction-related vehicular activity, and construction worker automobile trips. Construction would last approximately 16 to 18 months, and diesel-generating equipment would be required for the duration of the proposed project's construction phase. The project site is located within an identified Air Pollutant Exposure Zone; therefore, PEIR Mitigation Measure M-AQ-7 would apply to the proposed project. PEIR Mitigation Measure M-AQ-7 is detailed in **Project Mitigation Measure 5** on page 45. Compliance with this mitigation measure would result in less-than-significant air quality impacts from project-related construction vehicles and equipment.

Sensitive Land Uses

For sensitive-use projects within the Air Pollutant Exposure Zone as defined by Article 38, such as the proposed project, the ordinance requires that the project sponsor submit an Enhanced Ventilation Proposal for approval by the Department of Public Health (DPH) that achieves protection from PM_{2.5} equivalent to that associated with a Minimum Efficiency Reporting Value 13 filtration. DBI will not issue

a building permit without written notification from the Director of the DPH that the applicant has an approved Enhanced Ventilation Proposal.

In compliance with Article 38, the project sponsor submitted an initial application to the DPH.²³ The regulations and procedures set forth in Article 38 would ensure that exposure to sensitive receptors would not be significant. These requirements supersede the provisions of PEIR Mitigation Measure M-AQ-3: Reduction in Exposure to Toxic Air Contaminants for New Sensitive Receptors. Therefore, PEIR Mitigation Measure M-AQ-3 is not applicable to the proposed project, and impacts related to siting new sensitive land uses would be less than significant through compliance with Article 38.

Siting New Sources

PEIR Mitigation Measure M-AQ-4: Siting of Uses that Emit PM_{2.5} or DPM and Other TACs involves the siting of commercial, industrial, or other uses that emit TACs as part of everyday operations. The project proposes construction of a 55-foot-tall (65 feet with rooftop structures) mixed-use building containing 38 dwelling units and 1,240 sf of retail space. The project would not generate more than 10,000 vehicle trips per day, 1,000 truck trips per day, or include a new stationary source, such as a diesel emergency generator, that would emit TACs as part of everyday operations. Thus, the ambient health risk to sensitive receptors from air pollutants is not considered substantial. Therefore, PEIR Mitigation Measure M-AQ-4 is not applicable to the proposed project.

Conclusion

For the above reasons, the project would not result in significant air quality impacts that were not identified in the Western SoMa PEIR.

Тор	ics:	Significant Impact Peculiar to Project or Project Site	Significant Impact not Identified in PEIR	Significant Impact due to Substantial New Information	No Significant Impact not Previously Identified in PEIR
7.	GREENHOUSE GAS EMISSIONS— Would the project:				
a)	Generate greenhouse gas emissions, either directly or indirectly, that may have a significant impact on the environment?				
b)	Conflict with any applicable plan, policy, or regulation of an agency adopted for the purpose of reducing the emissions of greenhouse gases?				

BAAQMD has prepared guidelines and methodologies for analyzing greenhouse gas (GHG) emissions. These guidelines are consistent with CEQA Guidelines Sections 15064.4 and 15183.5, which address the analysis and determination of significant impacts from a proposed project's GHG emissions and allow for projects that are consistent with a GHG reduction strategy to conclude that the project's GHG impact is less than significant. San Francisco's *Strategies to Address Greenhouse Gas Emissions*²⁴ presents a

-

²³ City and County of San Francisco Department of Public Health. 2015. Application for Article 38 Compliance Assessment. December 10, 2015.

²⁴ San Francisco Planning Department, Strategies to Address Greenhouse Gas Emissions in San Francisco, November 2010. Available at http://sfmea.sfplanning.org/GHG Reduction Strategy.pdf, accessed March 3, 2016

comprehensive assessment of policies, programs, and ordinances that collectively represent San Francisco's GHG reduction strategy in compliance with the BAAQMD and CEQA guidelines. These GHG reduction actions have resulted in a 23.3 percent reduction in GHG emissions in 2012 compared to 1990 levels,²⁵ exceeding the year 2020 reduction goals outlined in the BAAQMD's *Bay Area 2010 Clean Air Plan*, Executive Order S-3-05,²⁶ and Assembly Bill 32 (also known as the Global Warming Solutions Act).^{27,28} In addition, San Francisco's GHG reduction goals are consistent with, or more aggressive than, the long-term goals established under Executive Orders S-3-05²⁹ and B-30-15,^{30,31} and Senate Bill 32.^{32,33} Therefore, projects that are consistent with San Francisco's GHG Reduction Strategy would not result in GHG emissions that would have a significant effect on the environment and would not conflict with state, regional, and local GHG reduction plans and regulations.

The Western SoMa PEIR determined that the goals and policies of the area plan were consistent with the San Francisco's GHG reduction strategy and that implementation of the area plan policies would ensure that subsequent development would be consistent with GHG plans and would result in less-than-significant impacts with respect to GHG emissions.

The proposed project would increase the intensity of use of the site by constructing a new building with 38 dwelling units over ground floor retail. Therefore, the proposed project would contribute to annual long-term increases in GHGs as a result of increased vehicle trips (mobile sources) and residential and commercial operations that result in an increase in energy use, water use, wastewater treatment, and solid waste disposal. It should be noted that it is possible that the proposed project would generate fewer daily and p.m. peak-hour vehicle trips at the project site than the existing surface parking lot for 30 vehicles, given the proposed project is not providing any off-street parking. Construction activities would also result in temporary increases in GHG emissions.

25

²⁵ ICF International, Technical Review of the 2012 Community-wide GHG Inventory for the City and County of San Francisco, January 21, 2015. Available at <a href="http://sfenvironment.org/sites/default/files/

²⁶ Office of the Governor, *Executive Order S-3-05*, June 1, 2005. Available at http://www.pcl.org/projects/2008symposium/proceedings/Coatsworth12.pdf, accessed March 16, 2016.

²⁷ California Legislative Information, Assembly Bill 32, September 27, 2006. Available at http://www.leginfo.ca.gov/pub/05-06/bill/asm/ab-0001-0050/ab-32-bill-20060927 chaptered.pdf, accessed March 3, 2016.

²⁸ Executive Order S-3-05, Assembly Bill 32, and the Bay Area 2010 Clean Air Plan set a target of reducing GHG emissions to below 1990 levels by year 2020.

²⁹ Executive Order S-3-05, sets forth a series of target dates by which statewide emissions of GHGs need to be progressively reduced, as follows: by 2010, reduce GHG emissions to 2000 levels (approximately 457 million MTCO₂E); by 2020, reduce emissions to 1990 levels (approximately 427 million MTCO₂E); and by 2050 reduce emissions to 80 percent below 1990 levels (approximately 85 million MTCO₂E).

³⁰ Office of the Governor, Executive Order B-30-15, April 29, 2015. Available at https://www.gov.ca.gov/news.php?id=18938, accessed March 3, 2016. Executive Order B-30-15 sets a State GHG emissions reduction goal of 40 percent below 1990 levels by the year 2030.

³¹ San Francisco's GHG Reduction Goals are codified in Section 902 of the Environment Code and include: (i) by 2008, determine City GHG emissions for year 1990; (ii) by 2017, reduce GHG emissions by 25 percent below 1990 levels; (iii) by 2025, reduce GHG emissions by 40 percent below 1990 levels; and by 2050, reduce GHG emissions by 80 percent below 1990 levels.

³² Senate Bill 32 amends California Health and Safety Code Division 25.5 (also known as the California Global Warming Solutions Act of 2006) by adding Section 38566, which directs that statewide greenhouse gas emissions to be reduced by 40 percent below 1990 levels by 2030.

³³ Senate Bill 32 was paired with Assembly Bill 197, which would modify the structure of the State Air Resources Board; institute requirements for the disclosure of greenhouse gas emissions criteria pollutants, and toxic air contaminants; and establish requirements for the review and adoption of rules, regulations, and measures for the reduction of greenhouse gas emissions.

The proposed project would be subject to regulations adopted to reduce GHG emissions as identified in the GHG reduction strategy. As discussed below, compliance with the applicable regulations would reduce the project's GHG emissions related to transportation, energy use, waste disposal, wood burning, and use of refrigerants.

Compliance with the Transportation Sustainability Fee and bicycle parking requirements would reduce the proposed project's transportation-related emissions.³⁴ These regulations reduce GHG emissions from single-occupancy vehicles by promoting the use of alternative transportation modes with zero or lower GHG emissions on a per capita basis. Additionally, the proposed project could be subject to the Transportation Demand Management Ordinance, if effective at the time of project approval.

The proposed project would be required to comply with the energy efficiency requirements of the City's Green Building Code, Stormwater Management Ordinance, and Water Conservation and Irrigation ordinances, which would promote energy and water efficiency, thereby reducing the proposed project's energy-related GHG emissions. The proposed project's waste-related emissions would be reduced through compliance with the City's Recycling and Composting Ordinance, Construction and Demolition Debris Recovery Ordinance, and Green Building Code requirements. These regulations reduce the amount of materials sent to a landfill, reducing GHGs emitted by landfill operations. These regulations also promote reuse of materials, conserving their embodied energy³⁵ and reducing the energy required to produce new materials.

Compliance with the City's Street Tree Planting requirements would serve to increase carbon sequestration. Other regulations, including those limiting refrigerant emissions and the Wood Burning Fireplace Ordinance would reduce emissions of GHGs and black carbon, respectively. Regulations requiring low-emitting finishes would reduce volatile organic compounds (VOC).³⁶ Thus, the proposed project was determined to be consistent with San Francisco's GHG reduction strategy.³⁷

Therefore, the proposed project's GHG emissions would not conflict with state, regional, and local GHG reduction plans and regulations; and the proposed project's contribution to GHG emissions would not be cumulatively considerable or generate GHG emissions, either directly or indirectly, that would have a significant impact on the environment. As such, the proposed project would result in a less-than-significant impact with respect to GHG emissions. For the above reasons, the proposed project would not result in significant impacts that were not identified in the Western SoMa PEIR.

_

³⁴ Compliance with water conservation measures reduce the energy (and GHG emissions) required to convey, pump and treat water required for the project.

³⁵ Embodied energy is the total energy required for the extraction, processing, manufacture and delivery of building materials to the building site.

³⁶ While not a GHG, VOCs are precursor pollutants that form ground level ozone. Increased ground level ozone is an anticipated effect of future global warming that would result in added health effects locally. Reducing VOC emissions would reduce the anticipated local effects of global warming.

³⁷ San Francisco Planning Department, Greenhouse Gas Analysis: Compliance Checklist for 349 8th Street. September 1, 2016.

Тор	vics:	Significant Impact Peculiar to Project or Project Site	Significant Impact not Identified in PEIR	Significant Impact due to Substantial New Information	No Significant Impact not Previously Identified in PEIR
8.	WIND AND SHADOW—Would the project:				
a)	Alter wind in a manner that substantially affects public areas?				
b)	Create new shadow in a manner that substantially affects outdoor recreation facilities or other public areas?				\boxtimes

Wind

The Western SoMa PEIR determined that implementation of the Western SoMa Community Plan would have a potentially significant impact related to the alteration of wind in a manner that would substantially affect public areas. However, the PEIR determined that this impact could be reduced to a less-than-significant level with implementation of PEIR Mitigation Measure M-WS-1: Screening-Level Wind Analysis and Wind Testing, which would require a wind analysis for any new structures within the Community Plan Area that have a proposed height of 80 feet or taller.

Based upon experience of the Planning Department in reviewing wind analyses and expert opinion on other projects, it is generally (but not always) the case that projects under 80 feet in height do not have the potential to generate significant wind impacts. Although the proposed 55-foot-tall building (65 feet tall with rooftop structures) would be taller than the adjacent buildings, it would be similar in height to existing buildings in the surrounding area. For the above reasons, the proposed project is not anticipated to cause significant impacts related to wind that were not identified in the Western SoMa PEIR. Therefore, PEIR Mitigation Measure M-WS-1 would not apply to the proposed project.

Shadow

The Western SoMa PEIR determined that implementation of the Plan and Rezoning of the Adjacent Parcels would have a significant and unavoidable impact related to the creation of new shadows in a manner that would substantially affect outdoor recreation facilities or other public areas. No mitigation measures were identified in the PEIR.

Planning Code Section 295 generally prohibits new structures that would cast additional shadows on open space that is under the jurisdiction of the San Francisco Recreation and Park Commission between one hour after sunrise and one hour before sunset, at any time of the year, unless that shadow would not result in a significant adverse effect on the use of the open space.

The proposed project would construct a building 55 feet in height (65 feet tall with rooftop structures). To determine whether the proposed project would conform to Section 295, the Planning Department conducted a preliminary shadow fan analysis. The preliminary shadow fan analysis determined that the project would not cast shadows on any public open spaces or recreational resources, including but not limited to parks under the jurisdiction of the San Francisco Recreation and Parks Department.³⁸

³⁸ San Francisco Planning Department. 2016. 349 Eighth Street Shadow Fan. September 30, 2016.

The proposed project would shade portions of nearby streets and sidewalks and private property at times within the project vicinity. Shadows upon streets and sidewalks would not exceed levels commonly expected in urban areas and would be considered a less-than-significant effect under CEQA. Although occupants of nearby property may regard the increase in shadow as undesirable, the limited increase in shading of private properties as a result of the proposed project would not be considered a significant impact under CEQA.

The 350 Eighth Street project proposes an approximately 6,000-sf open space southwest of the intersection of Eighth and Ringold streets,³⁹ approximately 80 feet southwest of the proposed project. Construction of the open space, which would run east-west and contain café seating and concrete planters and benches, has not yet begun. Therefore, any proposed project shadow would not interfere with any preexisting recreational activity or preexisting public expectation of sunlight on the proposed open space. This open space would be publicly-accessible, but would not be under the jurisdiction of the Recreation and Park Commission. Due to the timing, this future open space was not included in the shadow analysis. However, shadow that would be cast by the proposed project is disclosed herein for informational purposes. Based on the shadow fan, the proposed project would cast a small amount of shadow on the most northeastern portion of the 350 Eighth Street project open space.⁴⁰ To the extent that the proposed project would create a small shadow on the future open space, the limited duration of project shadow would not be anticipated to substantially interfere with the public's use or enjoyment of the new park. This would be a less-than-significant shadow effect of the proposed project.

Therefore, overall the project would not contribute to the significant shadow impact identified in the Western SoMa Community Plan PEIR.

For the above reasons, the proposed project is not anticipated to cause significant impacts that were not identified in the Western SoMa Community Plan PEIR related to shadow.

Тор	oics:	Significant Impact Peculiar to Project or Project Site	Significant Impact not Identified in PEIR	Significant Impact due to Substantial New Information	No Significant Impact not Previously Identified in PEIR
9.	RECREATION—Would the project:				
a)	Increase the use of existing neighborhood and regional parks or other recreational facilities such that substantial physical deterioration of the facilities would occur or be accelerated?				
b)	Include recreational facilities or require the construction or expansion of recreational facilities that might have an adverse physical effect on the environment?				
c)	Physically degrade existing recreational resources?				\boxtimes

The Western SoMa PEIR determined that implementation of the Western SoMa Community Plan would not result in substantial or accelerated deterioration of existing recreational resources or require the

_

³⁹ San Francisco Planning Commission. 2012. Motion No. 18766. Hearing Date December 6, 2012.

⁴⁰ San Francisco Planning Department. 2016. 349 Eighth Street Shadow Fan. September 30, 2016.

construction or expansion of recreational facilities that may have an adverse effect on the environment. No mitigation measures were identified in the PEIR.

The Recreation and Open Space Element (ROSE) of the San Francisco General Plan was updated in April 2014. The amended ROSE provides a 20-year vision for open spaces in the City. It includes information and policies about accessing, acquiring, funding, and managing open spaces in San Francisco. Policy 2.1 of the ROSE prioritizes acquisition of open space in high needs areas, and the Western SoMa neighborhood is recognized in the ROSE as a high needs area. Policy 2.11 of the ROSE encourages that privately developed residential open spaces, including common spaces, in the downtown and multifamily zoning districts be increased.

The project would result in approximately 86 new on-site residents and approximately three retail employees. The limited increase of population in the area related to the proposed project would not substantially increase the use and deterioration of the local recreational facilities nor require construction of new or expansion of facilities. Furthermore, the Planning Code requires a specified amount of new usable open space (either private or common) for each new residential unit. Some developments are also required to provide privately owned, publicly accessible open spaces. The Planning Code open space requirements would help offset some of the additional open space needs generated by increased residential population to the project area.

As the proposed project would not degrade recreational facilities and is within the development projected under the Western SoMa Community Plan, there would be no additional impacts on recreation beyond those analyzed in the Western SoMa PEIR.

Тор	vics:	Significant Impact Peculiar to Project or Project Site	Significant Impact not Identified in PEIR	Significant Impact due to Substantial New Information	No Significant Impact not Previously Identified in PEIR
10	. UTILITIES AND SERVICE SYSTEMS—Would the project:				
a)	Exceed wastewater treatment requirements of the applicable Regional Water Quality Control Board?				\boxtimes
b)	Require or result in the construction of new water or wastewater treatment facilities or expansion of existing facilities, the construction of which could cause significant environmental effects?				
c)	Require or result in the construction of new storm water drainage facilities or expansion of existing facilities, the construction of which could cause significant environmental effects?				
d)	Have sufficient water supply available to serve the project from existing entitlements and resources, or require new or expanded water supply resources or entitlements?				
e)	Result in a determination by the wastewater treatment provider that would serve the project that it has inadequate capacity to serve the project's projected demand in addition to the provider's existing commitments?				

Тор	ics:	Significant Impact Peculiar to Project or Project Site	Significant Impact not Identified in PEIR	Significant Impact due to Substantial New Information	No Significant Impact not Previously Identified in PEIR		
f)	Be served by a landfill with sufficient permitted capacity to accommodate the project's solid waste disposal needs?						
g)	Comply with federal, state, and local statutes and regulations related to solid waste?						
not wa As the	The Western SoMa PEIR determined that the anticipated increase in population in the Plan Area would not result in a significant impact to the provision of water, wastewater collection and treatment, and solid waste collection and disposal. No mitigation measures were identified in the PEIR. As the proposed project is within the development projected under the Western SoMa Community Plan, there would be no additional impacts on utilities and service systems beyond those analyzed in the						
VVC	estern SoMa PEIR.						
Тор	ics:	Significant Impact Peculiar to Project or Project Site	Significant Impact not Identified in PEIR	Significant Impact due to Substantial New Information	No Significant Impact not Previously Identified in PEIR		
11.	PUBLIC SERVICES—Would the project:						
a)	Result in substantial adverse physical impacts associated with the provision of, or the need for, new or physically altered governmental facilities, the construction of which could cause significant environmental impacts, in order to maintain acceptable service ratios, response times, or other performance objectives for any public services such as fire protection, police protection, schools, parks, or other services?						
not	The Western SoMa PEIR determined that the anticipated increase in population in the Plan Area would not result in a significant impact to public services, including fire protection, police protection, and public schools. No mitigation measures were identified in the PEIR.						
	the proposed project is within the develore would be no additional impacts on p IR.	/			•		

Тор	ics:	Significant Impact Peculiar to Project or Project Site	Significant Impact not Identified in PEIR	Significant Impact due to Substantial New Information	No Significant Impact not Previously Identified in PEIR
12.	BIOLOGICAL RESOURCES—Would the project:				
a)	Have a substantial adverse effect, either directly or through habitat modifications, on any species identified as a candidate, sensitive, or special-status species in local or regional plans, policies, or regulations, or by the California Department of Fish and Game or U.S. Fish and Wildlife Service?				
b)	Have a substantial adverse effect on any riparian habitat or other sensitive natural community identified in local or regional plans, policies, regulations or by the California Department of Fish and Game or U.S. Fish and Wildlife Service?				
c)	Have a substantial adverse effect on federally protected wetlands as defined by Section 404 of the Clean Water Act (including, but not limited to, marsh, vernal pool, coastal, etc.) through direct removal, filling, hydrological interruption, or other means?				
d)	Interfere substantially with the movement of any native resident or migratory fish or wildlife species or with established native resident or migratory wildlife corridors, or impede the use of native wildlife nursery sites?				
e)	Conflict with any local policies or ordinances protecting biological resources, such as a tree preservation policy or ordinance?				
f)	Conflict with the provisions of an adopted Habitat Conservation Plan, Natural Community Conservation Plan, or other approved local, regional, or state habitat conservation plan?				

As discussed in the Western SoMa PEIR, the Western SoMa Community Plan Area is almost fully developed with buildings and other improvements such as streets and parking lots. Most of the project area consists of structures that have been industrial uses for many years. As a result, landscaping and other vegetation is sparse, except for a few parks. Because future development projects in the Western SoMa Community Plan would largely consist of new construction of mixed uses in these heavily built-out former industrial neighborhoods, vegetation loss or disturbance of wildlife other than common urban species would be minimal. Therefore, the Western SoMa PEIR concluded that implementation of the Plan would not result in any significant effects related to riparian habitat, wetlands, movement of migratory species, local policies or ordinances protecting biological resources, or habitat conservation plans.

The Western SoMa PEIR determined that the Western SoMa Community Plan would result in significant but mitigable impacts on special-status birds and bats that may be nesting in trees or roosting in buildings that are proposed for removal/demolition as part of an individual project. The project site contains a parking lot; therefore, there are no buildings at the project site that could provide habitat for nesting birds or roosting bats. In addition, no trees or shrubs are located at the project site. Therefore, PEIR Mitigation Measure M-BI-1b, which requires pre-construction special-status bat surveys, would not be applicable to the proposed project.

Because the proposed project is within the development projected under the Western SoMa Community Plan and there are no trees or shrubs on site, there would be no additional impacts on biological resources beyond those analyzed in the Western SoMa PEIR.

Тор	oics:	Significant Impact Peculiar to Project or Project Site	Significant Impact not Identified in PEIR	Significant Impact due to Substantial New Information	No Significant Impact not Previously Identified in PEIR
13.	. GEOLOGY AND SOILS—Would to project:	ne			
a)	Expose people or structures to pote substantial adverse effects, including the risloss, injury, or death involving:				
	i) Rupture of a known earthquake faul delineated on the most recent Alquist-F Earthquake Fault Zoning Map issued b State Geologist for the area or base other substantial evidence of a kr fault? (Refer to Division of Mines Geology Special Publication 42.)	riolo y the d on nown			
	ii) Strong seismic ground shaking?				
	iii) Seismic-related ground failure, inclu liquefaction?	uding			
	iv) Landslides?				\boxtimes
b)	Result in substantial soil erosion or the lost topsoil?	ss of			\boxtimes
c)	Be located on geologic unit or soil that unstable, or that would become unstable result of the project, and potentially result in or off-site landslide, lateral spreasubsidence, liquefaction, or collapse?	as a n on-			
d)	Be located on expansive soil, as define Table 18-1-B of the Uniform Building C creating substantial risks to life or property?				\boxtimes
e)	Have soils incapable of adequately support the use of septic tanks or alternative wastev disposal systems where sewers are not avail for the disposal of wastewater?	vater			\boxtimes
f)	Change substantially the topography or unique geologic or physical features of the s				\boxtimes

The Western SoMa PEIR concluded that implementation of the Area Plan would indirectly increase the population that would be subject to an earthquake, including seismically induced groundshaking, liquefaction, and landslides. The PEIR also noted that new development is generally safer than comparable older development due to improvements in building codes and construction techniques. Compliance with applicable codes and recommendations made in project-specific geotechnical analyses would not eliminate earthquake risk, but would reduce them to an acceptable level, given the seismically active characteristics of the Bay Area. Therefore, the PEIR concluded that the project would not result in significant impacts related to geological hazards. No mitigation measures were identified in the PEIR.

A geotechnical report was prepared for the proposed project.⁴¹ The geotechnical report recommended ground improvement or use of a deep foundation system. The proposed project would use ground improvement measures. The geotechnical report recommended that seismic design be in accordance with the provisions of the California Building Code.

The project is required to conform to the San Francisco Building Code, which ensures the safety of all new construction in the City. DBI will review the project-specific geotechnical report during its review of the building permit for the project. In addition, DBI may require additional site specific soils report(s) through the building permit application process, as needed. The DBI requirement for a geotechnical report and review of the building permit application pursuant to DBI's implementation of the Building Code would ensure that the proposed project would have no significant impacts related to soils, seismic or other geological hazards.

In light of the above, the proposed project would not result in a significant effect related to seismic and geologic hazards. Therefore, the proposed project would not result in significant impacts related to geology and soils that were not identified in the Western SoMa PEIR, and no mitigation measures are necessary.

Тор	ics:	Significant Impact Peculiar to Project or Project Site	Significant Impact not Identified in PEIR	Significant Impact due to Substantial New Information	No Significant Impact not Previously Identified in PEIR
14.	HYDROLOGY AND WATER QUALITY—Would the project:				
a)	Violate any water quality standards or waste discharge requirements?				\boxtimes
b)	Substantially deplete groundwater supplies or interfere substantially with groundwater recharge such that there would be a net deficit in aquifer volume or a lowering of the local groundwater table level (e.g., the production rate of preexisting nearby wells would drop to a level which would not support existing land uses or planned uses for which permits have been granted)?				
c)	Substantially alter the existing drainage pattern of the site or area, including through the alteration of the course of a stream or river, in a manner that would result in substantial erosion or siltation on- or off-site?				
d)	Substantially alter the existing drainage pattern of the site or area, including through the alteration of the course of a stream or river, or substantially increase the rate or amount of surface runoff in a manner that would result in flooding on- or off- site?				
e)	Create or contribute runoff water which would exceed the capacity of existing or planned stormwater drainage systems or provide substantial additional sources of polluted runoff?				
f)	Otherwise substantially degrade water quality?				\boxtimes

⁴¹ Rollo & Ridley. 2015. Preliminary Geotechnical Study. 349 8th Street, San Francisco, California. April 30, 2015.

Тор	pics:	Significant Impact Peculiar to Project or Project Site	Significant Impact not Identified in PEIR	Significant Impact due to Substantial New Information	No Significant Impact not Previously Identified in PEIR
g)	Place housing within a 100-year flood hazard area as mapped on a federal Flood Hazard Boundary or Flood Insurance Rate Map or other authoritative flood hazard delineation map?				
h)	Place within a 100-year flood hazard area structures that would impede or redirect flood flows?				
i)	Expose people or structures to a significant risk of loss, injury or death involving flooding, including flooding as a result of the failure of a levee or dam?				
j)	Expose people or structures to a significant risk of loss, injury or death involving inundation by seiche, tsunami, or mudflow?				\boxtimes

The Western SoMa PEIR determined that the anticipated increase in population would not result in a significant impact to hydrology and water quality, including the combined sewer system and the potential for combined sewer outflows. No mitigation measures were identified in the PEIR.

The project site is currently almost entirely covered by impervious surfaces, and the proposed building and inner courtyard would fully occupy the project site. As a result, the proposed project would result in no change to the amount of impervious surface area on the site. Additionally, in accordance with the Stormwater Management Ordinance (Ordinance No. 83-10), the proposed project would be subject to and would comply with the Stormwater Design Guidelines, incorporating Low Impact Design approaches and stormwater management systems into the project. Adherence to the City and County of San Francisco drainage requirements in accordance with the Stormwater Management Ordinance would also ensure that stormwater is managed and that the project provides adequate retention or detention capacity to minimize potential sources of pollution. Therefore, the proposed project would not adversely affect runoff and drainage.

The project site is in an area that is prone to flooding during storms, especially where ground stories are located below an elevation of 0.0 San Francisco City Datum⁴² or, more importantly, below the hydraulic grade line or water level of the sewer. The City has implemented a review process to avoid flooding problems caused by the relative elevation of the structure to the hydraulic grade line in the sewers. The project sponsor would coordinate with the San Francisco Public Utilities Commission (SFPUC) prior to construction for a review to determine whether the project has the potential to result in ground-level flooding during storms. It is currently anticipated that the project site would be designed to manage flooding. The SFPUC and/or its delegate would review the permit application and comment on the proposed application and potential for flooding during wet weather. The project sponsor would incorporate any recommended design measures, as applicable.

_

⁴² San Francisco City Datum establishes the City's zero point for surveying purposes at approximately 8.6 feet above the mean sea level established by 1929 U.S. Geological Survey datum, and approximately 11.3 feet above the current 1988 North American Vertical Datum. Because tides are measured from mean lower low water, which is about 3.1 feet below mean sea level, an elevation of 0, San Francisco City datum, is approximately 8.2 feet above mean sea level.

Therefore, the proposed project would not result in any significant impacts related to hydrology and water quality that were not identified in the Western SoMa PEIR.

Тор	ics:	Significant Impact Peculiar to Project or Project Site	Significant Impact not Identified in PEIR	Significant Impact due to Substantial New Information	No Significant Impact not Previously Identified in PEIR
15.	HAZARDS AND HAZARDOUS MATERIALS—Would the project:				
a)	Create a significant hazard to the public or the environment through the routine transport, use, or disposal of hazardous materials?				
b)	Create a significant hazard to the public or the environment through reasonably foreseeable upset and accident conditions involving the release of hazardous materials into the environment?				\boxtimes
c)	Emit hazardous emissions or handle hazardous or acutely hazardous materials, substances, or waste within one-quarter mile of an existing or proposed school?				
d)	Be located on a site which is included on a list of hazardous materials sites compiled pursuant to Government Code Section 65962.5 and, as a result, would it create a significant hazard to the public or the environment?				
e)	For a project located within an airport land use plan or, where such a plan has not been adopted, within two miles of a public airport or public use airport, would the project result in a safety hazard for people residing or working in the project area?				
f)	For a project within the vicinity of a private airstrip, would the project result in a safety hazard for people residing or working in the project area?				
g)	Impair implementation of or physically interfere with an adopted emergency response plan or emergency evacuation plan?				
h)	Expose people or structures to a significant risk of loss, injury, or death involving fires?				\boxtimes

The Western SoMa PEIR identified less-than-significant impacts related to the routine transport, use, or disposal of hazardous materials, the potential for the Plan or subsequent development projects within the Plan Area to interfere with an adopted emergency response plan, and the potential for subsequent projects to expose people or structures to a significant risk with respect to fires.

Hazardous Building Materials

The project site is currently vacant; therefore, hazardous building materials do not exist on-site and PEIR Mitigation Measure M-HZ-2, which pertains to hazardous building materials abatement, does not apply to the proposed project.

Soil and Groundwater Contamination

Since certification of the PEIR, Article 22A of the Health Code, also known as the Maher Ordinance, was expanded to include properties throughout the City where there is potential to encounter hazardous materials, primarily industrial zoning districts, sites with industrial uses or underground storage tanks, sites with historic bay fill, and sites in close proximity to freeways or underground storage tanks (UST). The over-arching goal of the Maher Ordinance is to protect public health and safety by requiring appropriate handling, treatment, disposal and when necessary, remediation of contaminated soils that are encountered in the building construction process. Projects that disturb 50 cubic yards or more of soil that are located on sites with potentially hazardous soil or groundwater within the Western SoMa Plan area are subject to this ordinance.

In compliance with the Maher Ordinance, the project sponsor submitted an initial Maher Application to DPH,⁴³ and a Phase I Environmental Site Assessment (ESA) was prepared to assess the potential for site contamination. ⁴⁴ According to the Phase I ESA, fill materials that underlay the project site at 349 Eighth Street (which includes 54 and 60 Rodgers streets) may contain elevated concentrations of petroleum hydrocarbons and heavy metals. The Phase I ESA stated that petroleum hydrocarbons and heavy metals typically result from past industrial activities in the area and are not necessarily associated with any specific past use at the project site.

The Phase I ESA noted a UST Closure Report and Notice of Completion letter from DPH dated July 31, 2003 and that L&W Construction Services removed a 500-gallon gasoline UST from the sidewalk of 349 Eighth Street (with a permit obtained from DPH dated June 18, 2003) under the supervision of the San Francisco Fire Department, and no petroleum odors or soil staining observed during removal. Two soil samples collected after the removal of the UST did not find hazard levels above laboratory reporting limits.

The Phase I ESA stated that historical land uses at 349 Eighth Street included a cleaning and dyeing business, storage, residential properties, auto service and repair, oil storage, and parking lots. The Phase I ESA found that the project site is not contained on standard regulatory databases but that within a quarter mile of 349 Eighth Street there are sites on regulatory databases, but the potential for those sites to affect environmental conditions at the project site is unlikely as the transport mechanism for the migration of off-site chemical impacts to the on-site environment would likely be near-surface groundwater flow and that none of the off-site facilities have the potential to adversely impact the project site.

The Maher Ordinance requires that, if the project site has a record of hazardous substances in the ground or soil water, a work plan be submitted to the DPH, including soil and groundwater sampling. If concerns are identified during sampling and testing, a site mitigation plan may be required as part of approval by the DPH for issuance of an approval to commence the project. Through compliance with the Maher Ordinance, Article 22A of the Health Code, as explained above, the proposed project would not result in significant impacts that were not identified in the Western SoMa PEIR related to hazardous soil and/or groundwater. The requirements of the Maher Ordinance supersede the provisions of PEIR Mitigation Measure M-HZ-3: Site Assessment and Corrective Action. Therefore, PEIR Mitigation Measure

-

⁴³ Tabora, Czarina, San Francisco Department of Health. "349 8th Street." September 1, 2016.

⁴⁴ Langan Treadwell Rollo. 2014. Phase I Environmental Site Assessment Report, 349 8th Street, 54 Rodgers Street, and 60 Rodgers Street, San Francisco, CA. December 8, 2014.

M-HZ-3 is not applicable to the proposed project, and impacts related to hazards and hazardous materials would be less than significant through compliance with the Maher Ordinance.

Therefore, the proposed project would not result in significant impacts related to hazards or hazardous materials that were not identified in the Western SoMa PEIR.

Тор	ics:	Significant Impact Peculiar to Project or Project Site	Significant Impact not Identified in PEIR	Significant Impact due to Substantial New Information	No Significant Impact not Previously Identified in PEIR
16.	MINERAL AND ENERGY RESOURCES—Would the project:				
a)	Result in the loss of availability of a known mineral resource that would be of value to the region and the residents of the state?				
b)	Result in the loss of availability of a locally important mineral resource recovery site delineated on a local general plan, specific plan or other land use plan?				
c)	Encourage activities which result in the use of large amounts of fuel, water, or energy, or use these in a wasteful manner?				

The Western SoMa PEIR determined that the Community Plan would facilitate the construction of both new residential units and commercial buildings. Development of these uses would not result in the use of large amounts of fuel, water, or energy in a wasteful manner or in the context of energy use throughout the City and region. The energy demand for individual buildings would be typical for such projects and would meet, or exceed, current state and local codes and standards concerning energy consumption, including Title 24 of the California Code of Regulations enforced by DBI. The Plan Area does not include any natural resources routinely extracted and the rezoning does not result in any natural resource extraction programs. Therefore, the Western SoMa PEIR concluded that implementation of the Community Plan would not result in a significant impact on mineral and energy resources. No mitigation measures were identified in the PEIR.

As the proposed project is within the development projected under the Western SoMa Community Plan, there would be no additional impacts on mineral and energy resources beyond those analyzed in the Western SoMa PEIR.

Тор	ics:	Significant Impact Peculiar to Project or Project Site	Significant Impact not Identified in PEIR	Significant Impact due to Substantial New Information	No Significant Impact not Previously Identified in PEIR
17.	. AGRICULTURE AND FOREST RESOURCES:—Would the project:				
a)	Convert Prime Farmland, Unique Farmland, or Farmland of Statewide Importance, as shown on the maps prepared pursuant to the Farmland Mapping and Monitoring Program of the California Resources Agency, to non-agricultural use?				
b)	Conflict with existing zoning for agricultural use, or a Williamson Act contract?				\boxtimes
c)	Conflict with existing zoning for, or cause rezoning of, forest land (as defined in Public Resources Code Section 12220(g)) or timberland (as defined by Public Resources Code Section 4526)?				
d)	Result in the loss of forest land or conversion of forest land to non-forest use?				\boxtimes
e)	Involve other changes in the existing environment which, due to their location or nature, could result in conversion of Farmland to non-agricultural use or forest land to non-forest use?				

The Western SoMa PEIR determined that no agricultural or forest resources exist in the Plan Area; therefore, the Western SoMa Community Plan would have no effect on agricultural and forest resources. No mitigation measures were identified in the PEIR.

As the proposed project is within the development projected under the Western SoMa Community Plan, there would be no additional impacts on agriculture and forest resources beyond those analyzed in the Western SoMa PEIR.

MITIGATION MEASURES

Project Mitigation Measure 1 - Protect Historical Resources from Adjacent Construction Activities (Mitigation Measure M-CP-7a of the Western SoMa PEIR)

The project sponsor shall incorporate into construction specifications for the proposed project a requirement that the construction contractor(s) use all feasible means to avoid damage to adjacent and nearby historic buildings. Such methods may include maintaining a safe distance between the construction site and the historic building at 20 Heron, 301, 333, and 335 Eighth, 1197 Folsom, and 6 Rodgers streets, using construction techniques that reduce vibration, appropriate excavation shoring methods to prevent movement of adjacent structures, and providing adequate security to minimize risks of vandalism and fire.

Project Mitigation Measure 2 - Construction Monitoring Program for Historical Resources (Mitigation Measure M-CP-7b of the Western SoMa PEIR)

The project sponsor shall undertake a monitoring program to minimize damage to adjacent historic buildings and to ensure that any such damage is documented and repaired. The monitoring program,

which shall apply within 25 feet, shall include the following components. Prior to the start of any ground-disturbing activity, the project sponsor shall engage a historic architect or qualified historic preservation professional to undertake a pre-construction survey of historical resource(s) identified by the San Francisco Planning Department within 125 feet of planned construction to document and photograph the buildings' existing conditions. Based on the construction and condition of the resource(s), the consultant shall also establish a maximum vibration level that shall not be exceeded at each building, based on existing condition, character-defining features, soils conditions, and anticipated construction practices (a common standard is 0.2 inch per second, peak particle velocity). To ensure that vibration levels do not exceed the established standard, the project sponsor shall monitor vibration levels at each structure and shall prohibit vibratory construction activities that generate vibration levels in excess of the standard.

Should vibration levels be observed in excess of the standard, construction shall be halted and alternative construction techniques put in practice, to the extent feasible. (For example, pre-drilled piles could be substituted for driven piles, if feasible based on soils conditions; smaller, lighter equipment might be able to be used in some cases.) The consultant shall conduct regular periodic inspections of each building during ground-disturbing activity on the project site. Should damage to either building occur, the building(s) shall be remediated to its pre-construction condition at the conclusion of ground-disturbing activity on the site.

Project Mitigation Measure 3 – Archeological Testing Program (Mitigation Measure M-CP-4a of the Western SoMa PEIR)

Based on a reasonable presumption that archeological resources may be present within the project site, the following measures shall be undertaken to avoid any potentially significant adverse effect from the proposed project on buried or submerged historical resources. The project sponsor shall retain the services of an archaeological consultant from the rotational Department Qualified Archaeological Consultants List (QACL) maintained by the Planning Department archaeologist. The project sponsor shall contact the Department archeologist to obtain the names and contact information for the next three archeological consultants on the QACL. The archeological consultant shall undertake an archeological testing program as specified herein. In addition, the consultant shall be available to conduct an archeological monitoring and/or data recovery program if required pursuant to this measure. The archeological consultant's work shall be conducted in accordance with this measure at the direction of the Environmental Review Officer (ERO). All plans and reports prepared by the consultant as specified herein shall be submitted first and directly to the ERO for review and comment, and shall be considered draft reports subject to revision until final approval by the ERO. Archeological monitoring and/or data recovery programs required by this measure could suspend construction of the project for up to a maximum of four weeks. At the direction of the ERO, the suspension of construction can be extended beyond four weeks only if such a suspension is the only feasible means to reduce to a less than significant level potential effects on a significant archeological resource as defined in CEQA Guidelines Sect. 15064.5 (a) and (c).

Consultation with Descendant Communities: On discovery of an archeological site⁴⁵ associated with descendant Native Americans, the Overseas Chinese, or other potentially interested descendant group an

-

⁴⁵ By the term "archeological site" is intended here to minimally include any archeological deposit, feature, burial, or evidence of burial.

appropriate representative⁴⁶ of the descendant group and the ERO shall be contacted. The representative of the descendant group shall be given the opportunity to monitor archeological field investigations of the site and to offer recommendations to the ERO regarding appropriate archeological treatment of the site, of recovered data from the site, and, if applicable, any interpretative treatment of the associated archeological site. A copy of the Final Archaeological Resources Report shall be provided to the representative of the descendant group.

Archeological Testing Program. The archeological consultant shall prepare and submit to the ERO for review and approval an archeological testing plan (ATP). The archeological testing program shall be conducted in accordance with the approved ATP. The ATP shall identify the property types of the expected archeological resource(s) that potentially could be adversely affected by the proposed project, the testing method to be used, and the locations recommended for testing. The purpose of the archeological testing program will be to determine to the extent possible the presence or absence of archeological resources and to identify and to evaluate whether any archeological resource encountered on the site constitutes an historical resource under CEQA.

At the completion of the archeological testing program, the archeological consultant shall submit a written report of the findings to the ERO. If based on the archeological testing program the archeological consultant finds that significant archeological resources may be present, the ERO in consultation with the archeological consultant shall determine if additional measures are warranted. Additional measures that may be undertaken include additional archeological testing, archeological monitoring, and/or an archeological data recovery program. No archeological data recovery shall be undertaken without the prior approval of the ERO or the Planning Department archeologist. If the ERO determines that a significant archeological resource is present and that the resource could be adversely affected by the proposed project, at the discretion of the project sponsor either:

- A) The proposed project shall be re-designed so as to avoid any adverse effect on the significant archeological resource; or
- B) A data recovery program shall be implemented, unless the ERO determines that the archeological resource is of greater interpretive than research significance and that interpretive use of the resource is feasible.

Archeological Monitoring Program. If the ERO in consultation with the archeological consultant determines that an archeological monitoring program shall be implemented the archeological monitoring program shall minimally include the following provisions:

• The archeological consultant, project sponsor, and ERO shall meet and consult on the scope of the AMP reasonably prior to any project-related soils disturbing activities commencing. The ERO in consultation with the archeological consultant shall determine what project activities shall be archeologically monitored. In most cases, any soils- disturbing activities, such as demolition, foundation removal, excavation, grading, utilities installation, foundation work, driving of piles (foundation, shoring, etc.), site remediation, etc., shall require

⁴⁶ An "appropriate representative" of the descendant group is here defined to mean, in the case of Native Americans, any individual listed in the current Native American Contact List for the City and County of San Francisco maintained by the California Native American Heritage Commission and in the case of the Overseas Chinese, the Chinese Historical Society of America. An appropriate representative of other descendant groups should be determined in consultation with the Department archeologist.

- archeological monitoring because of the risk these activities pose to potential archaeological resources and to their depositional context;
- The archeological consultant shall advise all project contractors to be on the alert for evidence of the presence of the expected resource(s), of how to identify the evidence of the expected resource(s), and of the appropriate protocol in the event of apparent discovery of an archeological resource;
- The archeological monitor(s) shall be present on the project site according to a schedule agreed upon by the archeological consultant and the ERO until the ERO has, in consultation with project archeological consultant, determined that project construction activities could have no effects on significant archeological deposits;
- The archeological monitor shall record and be authorized to collect soil samples and artifactual/ecofactual material as warranted for analysis;
- If an intact archeological deposit is encountered, all soils-disturbing activities in the vicinity of the deposit shall cease. The archeological monitor shall be empowered to temporarily redirect demolition/excavation/pile driving/construction activities and equipment until the deposit is evaluated. If in the case of pile driving activity (foundation, shoring, etc.), the archeological monitor has cause to believe that the pile driving activity may affect an archeological resource, the pile driving activity shall be terminated until an appropriate evaluation of the resource has been made in consultation with the ERO. The archeological consultant shall immediately notify the ERO of the encountered archeological deposit. The archeological consultant shall make a reasonable effort to assess the identity, integrity, and significance of the encountered archeological deposit, and present the findings of this assessment to the ERO.

Whether or not significant archeological resources are encountered, the archeological consultant shall submit a written report of the findings of the monitoring program to the ERO.

Archeological Data Recovery Program. The archeological data recovery program shall be conducted in accord with an archeological data recovery plan (ADRP). The archeological consultant, project sponsor, and ERO shall meet and consult on the scope of the ADRP prior to preparation of a draft ADRP. The archeological consultant shall submit a draft ADRP to the ERO. The ADRP shall identify how the proposed data recovery program will preserve the significant information the archeological resource is expected to contain. That is, the ADRP will identify what scientific/historical research questions are applicable to the expected resource, what data classes the resource is expected to possess, and how the expected data classes would address the applicable research questions. Data recovery, in general, should be limited to the portions of the historical property that could be adversely affected by the proposed project. Destructive data recovery methods shall not be applied to portions of the archeological resources if nondestructive methods are practical.

The scope of the ADRP shall include the following elements:

- *Field Methods and Procedures*. Descriptions of proposed field strategies, procedures, and operations.
- Cataloguing and Laboratory Analysis. Description of selected cataloguing system and artifact analysis procedures.
- Discard and Deaccession Policy. Description of and rationale for field and post-field discard and deaccession policies.

- *Interpretive Program.* Consideration of an on-site/off-site public interpretive program during the course of the archeological data recovery program.
- Security Measures. Recommended security measures to protect the archeological resource from vandalism, looting, and non-intentionally damaging activities.
- *Final Report*. Description of proposed report format and distribution of results.
- *Curation*. Description of the procedures and recommendations for the curation of any recovered data having potential research value, identification of appropriate curation facilities, and a summary of the accession policies of the curation facilities.

Human Remains and Associated or Unassociated Funerary Objects. The treatment of human remains and of associated or unassociated funerary objects discovered during any soils disturbing activity shall comply with applicable State and Federal laws. This shall include immediate notification of the Coroner of the City and County of San Francisco and in the event of the Coroner's determination that the human remains are Native American remains, notification of the California State Native American Heritage Commission (NAHC) who shall appoint a Most Likely Descendant (MLD) (Pub. Res. Code Sec. 5097.98). The archeological consultant, project sponsor, ERO, and MLD shall have up to but not beyond six days of discovery to make all reasonable efforts to develop an agreement for the treatment of human remains and associated or unassociated funerary objects with appropriate dignity (CEQA Guidelines. Sec. 15064.5(d)). The agreement should take into consideration the appropriate excavation, removal, recordation, analysis, custodianship, curation, and final disposition of the human remains and associated or unassociated funerary objects. Nothing in existing State regulations or in this mitigation measure compels the project sponsor and the ERO to accept recommendations of an MLD. The archeological consultant shall retain possession of any Native American human remains and associated or unassociated burial objects until completion of any scientific analyses of the human remains or objects as specified in the treatment agreement if such as agreement has been made or, otherwise, as determined by the archeological consultant and the ERO.

Final Archeological Resources Report. The archeological consultant shall submit a Draft Final Archeological Resources Report (FARR) to the ERO that evaluates the historical significance of any discovered archeological resource and describes the archeological and historical research methods employed in the archeological testing/monitoring/data recovery program(s) undertaken. Information that may put at risk any archeological resource shall be provided in a separate removable insert within the final report.

Once approved by the ERO, copies of the FARR shall be distributed as follows: California Archaeological Site Survey Northwest Information Center (NWIC) shall receive one (1) copy and the ERO shall receive a copy of the transmittal of the FARR to the NWIC. The Environmental Planning division of the Planning Department shall receive one bound, one unbound and one unlocked, searchable PDF copy on CD of the FARR along with copies of any formal site recordation forms (CA DPR 523 series) and/or documentation for nomination to the National Register of Historic Places/California Register of Historical Resources. In instances of high public interest in or the high interpretive value of the resource, the ERO may require a different final report content, format, and distribution than that presented above.

Project Mitigation Measure 4 - General Construction Noise Control Measures (Mitigation Measure M-NO-2a of the Western SoMa PEIR)

To ensure that project noise from construction activities is minimized to the maximum extent feasible, the sponsor of a subsequent development project shall undertake the following:

- The sponsor of a subsequent development project shall require the general contractor to ensure that equipment and trucks used for project construction use the best available noise control techniques (e.g., improved mufflers, equipment redesign, use of intake silencers, ducts, engine enclosures, and acoustically attenuating shields or shrouds, wherever feasible).
- The sponsor of a subsequent development project shall require the general contractor to locate stationary noise sources (such as compressors) as far from adjacent or nearby sensitive receptors as possible, to muffle such noise sources, and to construct barriers around such sources and/or the construction site, which could reduce construction noise by as much as 5 dBA. To further reduce noise, the contractor shall locate stationary equipment in pit areas or excavated areas, if feasible.
- The sponsor of a subsequent development project shall require the general contractor to use impact tools (e.g., jack hammers, pavement breakers, and rock drills) that are hydraulically or electrically powered wherever possible to avoid noise associated with compressed air exhaust from pneumatically powered tools. Where use of pneumatic tools is unavoidable, an exhaust muffler on the compressed air exhaust shall be used, along with external noise jackets on the tools, which could reduce noise levels by as much as 10 dBA.
- The sponsor of a subsequent development project shall include noise control requirements in specifications provided to construction contractors. Such requirements could include, but not be limited to: performing all work in a manner that minimizes noise to the extent feasible; undertaking the noisiest activities during times of least disturbance to surrounding residents and occupants, as feasible; and selecting haul routes that avoid residential buildings inasmuch as such routes are otherwise feasible.
- Prior to the issuance of each building permit, along with the submission of construction documents, the sponsor of a subsequent development project shall submit to the San Francisco Planning Department and Department of Building Inspection (DBI) a list of measures to respond to and track complaints pertaining to construction noise. These measures shall include: (1) a procedure and phone numbers for notifying DBI, the Department of Public Health, and the Police Department (during regular construction hours and off-hours); (2) a sign posted on-site describing noise complaint procedures and a complaint hotline number that shall be answered at all times during construction; (3) designation of an on-site construction complaint and enforcement manager for the project; and (4) notification of neighboring residents and non-residential building managers within 300 feet of the project construction area at least 30 days in advance of extreme noisegenerating activities (defined as activities generating noise levels of 90 dBA or greater) about the estimated duration of the activity.

Project Mitigation Measure 5 - Construction Emissions Minimization Plan for Health Risks and Hazards (Mitigation Measure M-AQ-7 of the Western SoMa PEIR)

The project sponsor or the project sponsor's Contractor shall comply with the following:

A. Engine Requirements

1. All off-road equipment greater than 25 hp and operating for more than 20 total hours over the entire duration of construction activities shall have engines that meet or exceed either U.S. Environmental Protection Agency (USEPA) or California Air Resources Board (ARB) Tier 2 offroad emission standards, and have been retrofitted with an ARB Level 3 Verified Diesel Emissions Control Strategy. Equipment with engines meeting Tier 4 Interim or Tier 4 Final offroad emission standards automatically meet this requirement.

- 2. Where access to alternative sources of power are available, portable diesel engines shall be prohibited.
- 3. Diesel engines, whether for off-road or on-road equipment, shall not be left idling for more than two minutes, at any location, except as provided in exceptions to the applicable state regulations regarding idling for off-road and on-road equipment (e.g., traffic conditions, safe operating conditions). The Contractor shall post legible and visible signs in English, Spanish, and Chinese, in designated queuing areas and at the construction site to remind operators of the two minute idling limit.
- 4. The Contractor shall instruct construction workers and equipment operators on the maintenance and tuning of construction equipment, and require that such workers and operators properly maintain and tune equipment in accordance with manufacturer specifications.

B. Waivers.

- 1. The Planning Department's Environmental Review Officer or designee (ERO) may waive the alternative source of power requirement of Subsection (A)(2) if an alternative source of power is limited or infeasible at the project site. If the ERO grants the waiver, the Contractor must submit documentation that the equipment used for onsite power generation meets the requirements of Subsection (A)(1).
- 2. The ERO may waive the equipment requirements of Subsection (A)(1) if: a particular piece of off-road equipment with an ARB Level 3 VDECS is technically not feasible; the equipment would not produce desired emissions reduction due to expected operating modes; installation of the equipment would create a safety hazard or impaired visibility for the operator; or, there is a compelling emergency need to use off-road equipment that is not retrofitted with an ARB Level 3 VDECS. If the ERO grants the waiver, the Contractor must use the next cleanest piece of off-road equipment, according to Table below.

Table – Off-Road Equipment Compliance Step-down Schedule

Compliance Alternative	Engine Emission Standard	Emissions Control
1	Tier 2	ARB Level 2 VDECS
2	Tier 2	ARB Level 1 VDECS
3	Tier 2	Alternative Fuel*

How to use the table: If the ERO determines that the equipment requirements cannot be met, then the project sponsor would need to meet Compliance Alternative 1. If the ERO determines that the Contractor cannot supply off-road equipment meeting Compliance Alternative 1, then the Contractor must meet Compliance Alternative 2. If the ERO determines that the Contractor cannot supply off-road equipment meeting Compliance Alternative 2, then the Contractor must meet Compliance Alternative 3.

C. Construction Emissions Minimization Plan. Before starting on-site construction activities, the Contractor shall submit a Construction Emissions Minimization Plan (Plan) to the ERO for review and approval. The Plan shall state, in reasonable detail, how the Contractor will meet the requirements of Section A.

^{**} Alternative fuels are not a VDECS.

- 1. The Plan shall include estimates of the construction timeline by phase, with a description of each piece of off-road equipment required for every construction phase. The description may include, but is not limited to: equipment type, equipment manufacturer, equipment identification number, engine model year, engine certification (Tier rating), horsepower, engine serial number, and expected fuel usage and hours of operation. For VDECS installed, the description may include: technology type, serial number, make, model, manufacturer, ARB verification number level, and installation date and hour meter reading on installation date. For off-road equipment using alternative fuels, the description shall also specify the type of alternative fuel being used.
- 2. The ERO shall ensure that all applicable requirements of the Plan have been incorporated into the contract specifications. The Plan shall include a certification statement that the Contractor agrees to comply fully with the Plan.
- 3. The Contractor shall make the Plan available to the public for review on-site during working hours. The Contractor shall post at the construction site a legible and visible sign summarizing the Plan. The sign shall also state that the public may ask to inspect the Plan for the project at any time during working hours and shall explain how to request to inspect the Plan. The Contractor shall post at least one copy of the sign in a visible location on each side of the construction site facing a public right-of-way.
- D. Monitoring. After start of Construction Activities, the Contractor shall submit quarterly reports to the ERO documenting compliance with the Plan. After completion of construction activities and prior to receiving a final certificate of occupancy, the project sponsor shall submit to the ERO a final report summarizing construction activities, including the start and end dates and duration of each construction phase, and the specific information required in the Plan.