

SAN FRANCISCO PLANNING DEPARTMENT

Initial Study – Community Plan Evaluation

Case No.: 2015-014148ENV
Project Address: 1245 Folsom Street

Zoning: NCT (Folsom Street Neighborhood Commercial Transit) District

RED-MX (Residential Enclave, Mixed) District

Western SoMa Special Use District 65-X and 45-X Height and Bulk District

Block/Lot: 3756/041

Lot Size: 8,250 square feet

Plan Area: Western SoMa Community Plan

Project Sponsor: Marc Dimalanta, D-Scheme Studio, (415) 252-0888

Staff Contact: Jennifer McKellar

(415) 575-8754, jennifer.mckellar@sfgov.org

PROJECT DESCRIPTION

The project site consists of an 8,250-square-foot rectangular through lot located within the block bounded by Folsom, Harrison, 8th and 9th streets in the South of Market neighborhood of San Francisco (Project Location, Appendix A). The site fronts Folsom Street (50 feet) and Ringold Street (50 feet) and currently contains a two-story 9,250-square-foot commercial building that was constructed in 1945 and is currently being used as an independent pre-kindergarten through 8th grade school. The site is located within the Western SoMa Light Industrial and Residential Historic District.

The proposed project would demolish the existing building and construct two new buildings with a ground-level inner courtyard between them (Project Plans, Sheets A1.0 through A3.1, Appendix B). The first building (1245 Folsom Street) would front Folsom Street and consist of a new 24,102-square-foot, six-story, approximately 64-foot-tall (80-foot-tall including elevator/stair penthouse), mixed-use building with 20 dwelling units (second through sixth floors) and a 3,583-square-foot ground-floor retail unit. The dwelling unit mix would include eight studio units, eleven two-bedroom units and one three-bedroom unit. The second building would front Ringold Street and consist of a new 16,335-square-foot, five-story, approximately 45-foot-tall residential building (63-foot-tall including elevator/stair penthouse) with 17 dwelling units. The dwelling unit mix would include six studio units, seven one-bedroom units, three two-bedroom units and one three-bedroom unit. Seven of the total 37 proposed dwelling units would be designated as below-market-rate (BMR) units. Table 1 provides a summary of the proposed project.

1650 Mission St. Suite 400 San Francisco, CA 94103-2479

Reception: 415.558.6378

+ax: **415.558.6409**

Planning Information: 415.558.6377 Table 1. Proposed Project Summary[†]

Tubic 1. 1 Toposcu 1 Toject Summary	1245 Folsom Street	Ringold Street	Total
Building Stories	6	5	N/A
Building Height (feet)	64 feet	45 feet	N/A
	(80 feet with penthouse)	(63 feet with penthouse)	
Building Area (gsf)	24,102	16,335	40,437
Residential	16,759	12,728	29,487
Retail	3,583	0	3,583
Parking/storage	3,760	3,607	7,367
Residential Units	20	17	37
Studio	8	6	14
One-bedroom	0	7	7
Two-bedroom	11	3	14
Three-bedroom	1	1	2
Vehicle Parking (unbundled spaces)	10	8	18
Bicycle Parking (spaces)	4	46	
Class 1	4	0	40
Class 2		6	6
Open Space (sf)	3,156	2,789	5,945
Private	942	704	1,646
Decks	942	704	1,646
	(200 sf on second floor and	(192 sf on ground floor and	
	742 sf on sixth floor)	512 sf on fifth floor)	
Common	2,214	2,085	4,299
Rear Yard (Courtyard)	885	714	1,599
	(second floor)	(ground floor)	
Roof Decks	1,329	1,371	2,700

[†] Units are abbreviated as follows: gross square feet (gsf) and square feet (sf); Vehicle and class 1 bicycle parking spaces are distributed in a common underground garage that spans the entire project site.

Open Space

The proposed project would provide 1,646 square feet of private open space and 4,299 square feet of common open space in the form of decks and a rear courtyard for the residential component of the project (see Table 1). However, the Western SoMa Community Plan does not allow roof decks to be included as open space. Therefore, the proposed project is seeking a variance from Planning Code section 135 open space requirements for the NCT-zoned portion of the project site (see Project Approvals below).

Site Circulation

The proposed project would provide 18 vehicle parking spaces (including one car share space) and 40 class 1 bicycle parking spaces in a common underground garage spanning the entire project site. A new twelve-foot-wide curb cut on Ringold Street would provide vehicular access to the garage. The proposed project would also provide six class 2 bicycle spaces, two located along the Folsom Street frontage and four located along the Ringold Street frontage. Two new street trees would be added to the Ringold Street frontage; the three existing street trees along the Folsom Street frontage would remain.

Construction Activities

The proposed new buildings would be supported by a stiffened mat slab foundation. Construction of the proposed project would last approximately 35 months and include approximately 8,250 square feet of excavation to a maximum depth of approximately 20 feet below ground surface (bgs) and remove about 6,111 cubic yards of soil.

PROJECT SETTING

The project vicinity is characterized by a mix of residential, retail, office, nighttime entertainment and production/distribution/repair (PDR) uses. The scale of development in the project vicinity varies in height from one to six stories, with the majority of buildings consisting of two to four stories. Land uses on the same block as the project site include residential, office, bar, retail, hotel and non-profit organization uses. Additional land uses within one block of the project site include restaurant and PDR uses. Howard & Langton Mini Park is located approximately one block north of the project site. Victoria Manalo Draves Park is located approximately two blocks northeast.

The project site is well served by public transportation. Within one-quarter mile of the project site, the San Francisco Municipal Railway (Muni) operates the following bus lines: 8-Bayshore, 8AX-Bayshore A Express, 8BX-Bayshore B Express, 9-San Bruno, 9R-San Bruno Rapid, 12-Folsom/Pacific, 14-Mission, 14R-Mission Rapid, 14X-Mission Express, 19-Polk, 27-Bryant, 47-Van Ness and 83X-Mid-Market Express. The nearest bus stops, which serve the 12-Folsom/Pacific and 19-Polk bus lines, are located within 300 feet of the project site at the Folsom Street/8th Street and Folsom Street/9th Street intersections, respectively. The BART Civic Center station is located within one half-mile northwest of the project site.

PROJECT APPROVALS

The proposed 1245 Folsom Street project would require the following approvals:

- Large Project Authorization. Planning Commission approval of exceptions from Planning Code requirements for rear yard (section 134); dwelling unit exposure (section 140); usable open space (section 135); and dwelling unit mix (section 207.6), pursuant to sections 329, 823, and 847
- **Variance**. Zoning Administrator approval of variances from Planning Code requirements for rear yard (section 134), dwelling unit exposure (section 140), and usable open space (section 135).
- **Demolition and site/building permits**. Department of Building Inspection approval to demolish the existing building and construct two new buildings.

The approval of the Large Project Authorization by the Planning Commission would constitute the Approval Action for the proposed project. The Approval Action date establishes the start of the 30-day appeal period for this CEQA determination pursuant to Section 31.04(h) of the San Francisco Administrative Code.

EVALUATION OF ENVIRONMENTAL EFFECTS

This initial study evaluates whether the environmental impacts of the proposed project are addressed in the programmatic environmental impact report for the *Western SoMa Community Plan, Rezoning of Adjacent Parcels, and 350 Eighth Street Project* (Western SoMa PEIR).¹ The initial study considers whether the

¹ San Francisco Planning Department, Western SoMa Community Plan, Rezoning of Adjacent Parcels, and 350 Eighth Street Project

proposed project would result in significant impacts that: (1) are peculiar to the project or project site; (2) were not identified as significant project-level, cumulative, or off-site effects in the PEIR; or (3) are previously identified significant effects, which as a result of substantial new information that was not known at the time that the Western SoMa PEIR was certified, are determined to have a more severe adverse impact than discussed in the PEIR. Such impacts, if any, will be evaluated in a project-specific, focused mitigated negative declaration or environmental impact report. If no such impacts are identified, no additional environmental review shall be required for the project beyond that provided in the Western SoMa PEIR and this project-specific initial study in accordance with CEQA section 21083.3 and CEQA Guidelines section 15183.

Mitigation measures identified in the PEIR are discussed under each topic area, and measures that are applicable to the proposed project are provided under the Mitigation Measures section at the end of this checklist.

The Western SoMa PEIR identified significant impacts related to cultural and paleontological resources, transportation and circulation, noise and vibration, air quality, wind and shadow, biological resources, and hazards and hazardous materials. Additionally, the PEIR identified significant cumulative impacts related to cultural and paleontological resources, transportation and circulation, noise, air quality, and shadow. Mitigation measures were identified for each of the above impacts, with the exception of shadow. These mitigation measures reduced the environmental impacts to less-than-significant levels except for those related to cultural and paleontological resources (cumulative impacts resulting from the demolition of historic resources), transportation (program-level and cumulative traffic impacts at three intersections; and cumulative transit impacts on several Muni lines), noise (cumulative noise impacts), and air quality (program-level toxic air contaminants and PM_{2.5} pollutant impacts; program-level and cumulative criteria air pollutant impacts).

The proposed project would construct two new buildings: one six-story mixed-use building with 20 dwelling units and one 3,583-square-foot ground-floor retail unit; and one five-story residential building with 17 dwelling units. As discussed below in this initial study, the proposed project would not result in new, significant environmental effects, or effects of greater severity than were already analyzed and disclosed in the Western SoMa PEIR.

CHANGES IN THE REGULATORY ENVIRONMENT

Since the certification of the Western SoMa PEIR in 2012, several new policies, regulations, statutes, and funding measures have been adopted, passed, or are underway that affect the physical environment and/or environmental review methodology for projects in the Western SoMa plan area. As discussed in each topic area referenced below, these policies, regulations, statutes, and funding measures have implemented or will implement mitigation measures or further reduce less-than-significant impacts identified in the PEIR. These include:

- State legislation amending CEQA to eliminate consideration of aesthetics and parking impacts for infill projects in transit priority areas, effective January 2014.
- State legislation amending CEQA and San Francisco Planning Commission resolution replacing level of service (LOS) analysis of automobile delay with vehicle miles traveled (VMT) analysis,

Final Environmental Impact Report (PEIR), Planning Department Cases No. 2008.0877E and 2007.1035E, State Clearinghouse No. 2009082031, certified December 6, 2012, http://sf-planning.org/AREA-PLAN-EIRS, accessed August 20, 2018.

- effective March 2016 (see "Aesthetics and Parking" and "Automobile Delay and Vehicle Miles Traveled" headings below).
- San Francisco Bicycle Plan update adoption in June 2009, Better Streets Plan adoption in 2010, Transit Effectiveness Project (aka "Muni Forward") adoption in March 2014, Vision Zero adoption by various City agencies in 2014, Proposition A and B passage in November 2014, and the Transportation Sustainability Program (see Transportation section below).
- San Francisco ordinance establishing Noise Regulations Related to Residential Uses near Places of Entertainment effective June 2015 (see Noise section below).
- San Francisco ordinances establishing Construction Dust Control, effective July 2008, and Enhanced Ventilation Required for Urban Infill Sensitive Use Developments, amended December 2014 (see Air Quality section below).
- San Francisco Clean and Safe Parks Bond passage in November 2012 and San Francisco Recreation and Open Space Element of the General Plan adoption in April 2014 (see Recreation section below).
- Urban Water Management Plan adoption in 2016 and Sewer System Improvement Program process (see Utilities and Service Systems section below).
- Article 22A of the Health Code amendments effective August 2013 (see Hazardous Materials section below).

Aesthetics and Parking

In accordance with CEQA Section 21099, Modernization of Transportation Analysis for Transit Oriented Projects, aesthetics and parking shall not be considered in determining if a project has the potential to result in significant environmental effects, provided the project meets all of the following three criteria:

- a) The project is in a transit priority area;
- b) The project is on an infill site; and
- c) The project is residential, mixed-use residential, or an employment center.

The proposed project meets each of the above three criteria and thus, this checklist does not consider aesthetics or parking in determining the significance of project impacts under CEQA.² Project elevations are included in Appendix B (Project Plans, Sheets A3.0 through A3.2).

Automobile Delay and Vehicle Miles Traveled

In addition, CEQA Section 21099(b)(1) requires that the State Office of Planning and Research (OPR) develop revisions to the CEQA Guidelines establishing criteria for determining the significance of transportation impacts of projects that "promote the reduction of greenhouse gas emissions, the development of multimodal transportation networks, and a diversity of land uses." CEQA Section 21099(b)(2) states that upon certification of the revised guidelines for determining transportation impacts pursuant to Section 21099(b)(1), automobile delay, as described solely by level of service or similar

-

² San Francisco Planning Department, *Eligibility Checklist: CEQA Section 21099 – Modernization of Transportation Analysis for 1245 Folsom Street*, August 20, 2018. This document (and all other documents cited in this report, unless otherwise noted) is available for review at the San Francisco Planning Department, 1650 Mission Street, Suite 400 as part of Case File No. 2015-014148ENV.

measures of vehicular capacity or traffic congestion shall not be considered a significant impact on the environment under CEQA.

In January 2016, OPR published for public review and comment a *Revised Proposal on Updates to the CEQA Guidelines on Evaluating Transportation Impacts in CEQA*³ recommending that transportation impacts for projects be measured using a vehicle miles traveled (VMT) metric. On March 3, 2016, in anticipation of the future certification of the revised CEQA Guidelines, the San Francisco Planning Commission adopted OPR's recommendation to use the VMT metric instead of automobile delay to evaluate the transportation impacts of projects (Resolution 19579). (Note: the VMT metric does not apply to the analysis of project impacts on non-automobile modes of travel such as transit, walking, and bicycling.) Therefore, impacts and mitigation measures from the Western SoMa PEIR associated with automobile delay are not discussed in this checklist, including PEIR Mitigation Measures M-TR-1c: Optimization of Signal Timing at the Eighth/Harrison/I-80 Westbound off-Ramp Intersection. Instead, a VMT analysis is provided in the Transportation section.

Ton	vics:	Significant Impact Peculiar to Project or Project Site	Significant Impact not Identified in PEIR	Significant Impact due to Substantial New Information	No Significant Impact not Previously Identified in PEIR
1.	LAND USE AND LAND USE PLANNING—Would the project:				
a)	Physically divide an established community?				\boxtimes
b)	Conflict with any applicable land use plan, policy, or regulation of an agency with jurisdiction over the project (including, but not limited to the general plan, specific plan, local coastal program, or zoning ordinance) adopted for the purpose of avoiding or mitigating an environmental effect?				
c)	Have a substantial impact upon the existing character of the vicinity?				\boxtimes

The Western SoMa PEIR determined that adoption of the Western SoMa Community Plan would not result in a significant impact related to land use. The Western SoMa PEIR anticipated that future development under the Community Plan would result in more cohesive neighborhoods and would include more clearly defined residential, commercial, and industrial areas. No mitigation measures were identified in the PEIR.

The division of an established community typically involves the construction of a physical barrier to neighborhood access, such as a new freeway, or the removal of a means of access, such as a bridge or a roadway. The Western SoMa PEIR determined that implementation of the Western SoMa Community Plan would not construct any physical barriers to neighborhood access or remove any existing means of access that could physically divide established communities.

³ State Office of Planning and Research, Revised Proposal on Updates to the CEQA Guidelines on Evaluating Transportation Impacts in CEQA, http://www.opr.ca.gov/cega/updates/sb-743/, accessed August 20, 2018.

The Citywide Planning and Current Planning divisions of the Planning Department have determined that the proposed project is consistent with the NCT (Folsom Street Neighborhood Commercial Transit) and RED-MX (Residential Enclave-Mixed) zoning districts, the height-bulk limits of 45-X and 65-X and is consistent with the density and land uses as specified in the Western SoMa Community Plan, building on the mixed character of the area by adding new residential and commercial development. 4,5,6

The Western SoMa PEIR determined that implementation of the Area Plan would not create any new physical barriers in the Plan Area because the rezoning and Area Plan do not provide for any new major roadways, such as freeways, that would divide the project area or isolate individual neighborhoods within it.

For these reasons, implementation of the proposed project would not result in significant impacts related to land use and land use planning that were not previously identified in the Western SoMa PEIR.

Тор	ics:	Significant Impact Peculiar to Project or Project Site	Significant Impact not Identified in PEIR	Significant Impact due to Substantial New Information	No Significant Impact not Previously Identified in PEIR
2.	POPULATION AND HOUSING— Would the project:				
a)	Induce substantial population growth in an area, either directly (for example, by proposing new homes and businesses) or indirectly (for example, through extension of roads or other infrastructure)?				
b)	Displace substantial numbers of existing housing units or create demand for additional housing, necessitating the construction of replacement housing?				
c)	Displace substantial numbers of people, necessitating the construction of replacement housing elsewhere?				\boxtimes

One of the objectives of the Western SoMa Community Plan is to identify appropriate locations for housing to meet the citywide demand for additional housing. The Western SoMa PEIR concluded that an increase in population in the Plan Area is expected to occur as a secondary effect of the proposed rezoning and that any population increase would not, in and of itself, result in adverse physical effects but would serve to advance key City policy objectives, such as providing housing in appropriate locations next to Downtown and other employment generators and furthering the City's Transit First

_

⁴ San Francisco Planning Department, Community Plan Evaluation Eligibility Determination, Citywide Planning and Policy Analysis, 1245 Folsom Street, March 23, 2017.

⁵ San Francisco Planning Department, Community Plan Evaluation Eligibility Determination, Current Planning Analysis, 1245 Folsom Street, January 18, 2017.

⁶ The above noted Community Plan Evaluation Determinations for the proposed project were based on an earlier design. After the determinations were completed, the design of the proposed project was revised. In the revised design, the retail space in the 1245 Folsom Street building has been reduced from 5,868 square feet to 3,583 square feet and the height of the 1245 Folsom building has been reduced from seven stories (65 feet above grade) to six stories (64 feet above grade). The overall dwelling unit count (37 units) and height of the proposed Ringold Street buildings has not changed. Therefore, the results of the Community Plan Evaluation Determinations would not change due to the proposed design revisions.

policies. It was anticipated that the rezoning would result in an increase in both housing development and population throughout the Plan Area. The Western SoMa PEIR determined that the anticipated increase in population and density would not result in significant adverse physical effects on the environment. No mitigation measures were identified in the PEIR.

Implementation of the proposed project would result in 37 new residential units and approximately 3,583 square feet of retail use, which would increase the number of residents by about 98 people and the number of employees by ten people within the Western SoMa area. This would not constitute a substantial population increase nor would it generate a substantial demand for new housing for the potential employees. In addition, the current site is occupied by an independent educational institution, whose proposed demolition would not displace any housing units or people. Furthermore, these direct effects of the proposed project on population and housing are within the scope of the population and housing growth anticipated under the Western SoMa Community Plan and, as such, have been evaluated in the Western SoMa PEIR.

For these reasons, the proposed project would not result in significant impacts related to population and housing that were not identified in the Western SoMa PEIR.

Тор	oics:	Significant Impact Peculiar to Project or Project Site	Significant Impact not Identified in PEIR	Significant Impact due to Substantial New Information	No Significant Impact not Previously Identified in PEIR
3.	CULTURAL AND PALEONTOLOGICAL RESOURCES—Would the project:				
a)	Cause a substantial adverse change in the significance of a historical resource as defined in §15064.5, including those resources listed in Article 10 or Article 11 of the San Francisco <i>Planning Code</i> ?				
b)	Cause a substantial adverse change in the significance of an archaeological resource pursuant to §15064.5?				
c)	Directly or indirectly destroy a unique paleontological resource or site or unique geologic feature?				
d)	Disturb any human remains, including those interred outside of formal cemeteries?				\boxtimes

Historic Architectural Resources

Pursuant to CEQA Guidelines Sections 15064.5(a)(1) and 15064.5(a)(2), historical resources are buildings or structures that are listed, or are eligible for listing, in the California Register of Historical Resources or are identified in a local register of historical resources, such as Articles 10 and 11 of the San Francisco

⁷ The increase in residents (about 98 people) was determined by multiplying the total number of dwelling units (37 units) by the average household size (2.64) reported in the U.S. Census Bureau, 2012-2016 American Community Survey 5-Year Estimates. The increase in number of employees (about ten people) was calculated using average employee densities (i.e. 350 gross square feet per employee for retail) from Table C-1 of the San Francisco Planning Department Transportation Impact Analysis Guidelines for Environmental Review (October 2002).

Planning Code. The Western SoMa PEIR identified significant and unavoidable impacts (even with mitigation) related to the substantial adverse change in the significance of historic architectural resources that would be caused by anticipated demolition within the Plan area.

The proposed project would demolish the existing on-site, two-story commercial building, which was constructed in 1945. In January 2011, the building was evaluated as part of the South of Market Historic Resource Survey, which was adopted by the Historic Preservation Commission on February 16, 2011.8 Based on this survey, the existing building was assigned a California Historic Resource Status Code of 6Z, which defines the building as "ineligible for [National Register], [California Register], or local designation through survey evaluation." The survey also determined that the proposed project is located within the Western SoMa Light Industrial and Residential Historic District, but is a non-contributor to the district because it was constructed outside of its period of significance (1906-1936). Since the subject property is a non-contributor, its demolition would not impact the Western SOMA Light Industrial and Residential Historic District. However, the proposed new buildings are required to be compatible with the Western SOMA Light Industrial and Residential Historic District in order to maintain the significance of the district. The project sponsor submitted a historic resource evaluation (HRE) prepared by a qualified consultant that evaluated the compatibility of the proposed design with the Western SoMa Light Industrial and Residential Historic District.¹⁰ The Planning Department reviewed the HRE and the proposed design along with additional departmental resources and determined that it would be compatible with the character-defining features of the Western SOMA Light Industrial and Residential Historic District.11

The project site is also adjacent to an eligible historic resource; in January 2011, the abovementioned South of Market Historic Resource survey identified the existing building at 1237 Folsom Street as eligible for inclusion in the National Register as a contributor to the Western SOMA Light Industrial and Residential Historic District. Therefore, project-related construction activities would have the potential to damage a historic resource. The Western SoMa PEIR identified two mitigation measures that would reduce construction-related impacts on historic resources to less-than-significant levels.

PEIR Mitigation Measure M-CP-7a: Protect Historical Resources from Adjacent Construction Activities requires project sponsors to ensure that construction contractors use all feasible means to avoid damage to adjacent and nearby historic buildings. Such methods may include maintaining a safe distance between the construction site and the historic buildings, using construction techniques that reduce vibration, using appropriate excavation shoring methods to prevent movement of adjacent structures, and providing adequate security to minimize risks of vandalism and fire. PEIR Mitigation Measure M-CP-7a, discussed under Project Mitigation Measure 1 in the Mitigation Measures section below, is applicable to the proposed project.

PEIR Mitigation Measure M-CP-7b: Construction Monitoring Program for Historical Resources requires project sponsors to monitor adjacent historic resources for damage caused by project-related construction

⁸ San Francisco Planning Department, South of Market Area Historic Resource Survey, http://sf-planning.org/south-market-area-historic-resource-survey, accessed August 20, 2018.

⁹ Ibid.

¹⁰ Left Coast Architectural History, 1245 Folsom Street: Historical Resource Evaluation Report – Part 2, July 27, 2017.

¹¹ San Francisco Planning Department, Preservation Team Review Form: 1245 Folsom Street, San Francisco, August 14, 2018.

activities, especially when heavy equipment is used, and to repair any damage that may occur. PEIR Mitigation Measure M-CP-7b, discussed under Project Mitigation Measure 2 in the Mitigation Measures section below, is applicable to the proposed project.

For these reasons, the proposed project would not result in significant impacts on historic architectural resources beyond those identified in the Western SoMa PEIR.

Archeological Resources

According to a geotechnical investigation conducted for the proposed project, the project site is underlain by approximately 2.5 feet of medium-dense, poorly graded gravel with varying amounts of sand and clay over very loose to medium-dense poorly graded sand to the maximum depth explored (10 feet bgs). 12 The proposed project would involve excavation to a maximum depth of approximately 20 feet bgs to accommodate construction of the basement and associated elevator pits.

The Western SoMa PEIR requires that any project involving soils-disturbing activities to a depth of five feet or greater below ground surface and for which no archeological assessment report has been prepared implement Western SoMa PEIR Mitigation Measure M-CP-4a: Project-Specific Preliminary Archeological Assessment. This mitigation measure requires that a preliminary archeological review (PAR) be conducted in order to determine if further actions will be required. The proposed project would excavate site soils to a maximum depth of 20 feet bgs and therefore, Mitigation Measure M-CP-4a would apply.

In compliance with this measure and departmental policies, the Planning Department conducted a PAR of the proposed project and site. The PAR determined that implementation of Project Mitigation Measure 3: Procedures for Archeological Testing would be required to prevent a significant impact on potential archeological resources located at the site.13 The proposed project would implement Project Mitigation Measure 3 in place of Western SoMa PEIR Mitigation Measure M-CP-4b: Procedures for Accidental Discovery of Archeological Resources, which applies to all projects involving soils-disturbing activities. A detailed description of Project Mitigation Measure 3 is included in the Mitigation Measures section below.

Since the proposed project would implement Project Mitigation Measure 3, it would not result in significant impacts on archeological resources that were not identified in the Western SoMa PEIR.

¹² Gruen, H. Allen, Geotechnical Investigation: Planned Development at 1245 Folsom Street, San Francisco, California, August 10, 2017.

¹³ San Francisco Planning Department, Preliminary Archeological Review: 1245 Folsom Street (2015-014148ENV), September 11, 2017.

Тор	ics:	Significant Impact Peculiar to Project or Project Site	Significant Impact not Identified in PEIR	Significant Impact due to Substantial New Information	No Significant Impact not Previously Identified in PEIR
4.	TRANSPORTATION AND CIRCULATION—Would the project:				
a)	Conflict with an applicable plan, ordinance or policy establishing measures of effectiveness for the performance of the circulation system, taking into account all modes of transportation including mass transit and non-motorized travel and relevant components of the circulation system, including but not limited to intersections, streets, highways and freeways, pedestrian and bicycle paths, and mass transit?				
b)	Conflict with an applicable congestion management program, including but not limited to level of service standards and travel demand measures, or other standards established by the county congestion management agency for designated roads or highways?				
c)	Result in a change in air traffic patterns, including either an increase in traffic levels, obstructions to flight, or a change in location, that results in substantial safety risks?				
d)	Substantially increase hazards due to a design feature (e.g., sharp curves or dangerous intersections) or incompatible uses?				
e)	Result in inadequate emergency access?				\boxtimes
f)	Conflict with adopted policies, plans, or programs regarding public transit, bicycle, or pedestrian facilities, or otherwise decrease the performance or safety of such facilities?				

The project site is not located within an airport land use plan area, or in the vicinity of a private airstrip. Therefore, topic 4c is not applicable to the proposed project.

The Western SoMa PEIR anticipated that growth resulting from the zoning changes would not result in significant impacts related to pedestrians, bicyclists, emergency access, or construction. Transportation system improvements included as part of the Western SoMa Community Plan were identified to have significant impacts related to loading, but the impacts were reduced to less-than-significant levels with mitigation.

The Western SoMa PEIR anticipated that adoption of the Western SoMa Community Plan could result in significant impacts on traffic, transit and loading, and identified three transportation mitigation measures. One mitigation measure reduced loading impacts to less-than-significant levels. Even with mitigation, however, it was anticipated that the significant cumulative impacts on transit lines could not be fully mitigated. Thus, these impacts were found to be significant and unavoidable.

As previously discussed under "Aesthetics and Parking" and "Automobile Delay and Vehicle Miles Traveled," in response to state legislation that called for removing automobile delay from CEQA analysis, the Planning Commission adopted Resolution No. 19579 replacing automobile delay with a vehicle miles traveled (VMT) metric for analyzing transportation impacts of a project. Therefore, impacts and

mitigation measures from the Western SoMa PEIR associated with automobile delay are not discussed in this checklist.

The Western SoMa PEIR did not evaluate VMT. The VMT analysis presented below evaluates the project's transportation effects using the VMT metric.

Vehicle Miles Traveled (VMT) Analysis

Many factors affect travel behavior. These factors include density, diversity of land uses, design of the transportation network, access to regional destinations, distance to high-quality transit, development scale, demographics, and transportation demand management. Typically, low-density development at great distance from other land uses, located in areas with poor access to non-private vehicular modes of travel, generate more automobile travel compared to development located in urban areas, where a higher density, mix of land uses, and travel options other than private vehicles are available.

Given these travel behavior factors, San Francisco has a lower VMT ratio than the nine-county San Francisco Bay Area region. In addition, some areas of the City have lower VMT ratios than other areas of the City. These areas of the City can be expressed geographically through transportation analysis zones. Transportation analysis zones are used in transportation planning models for transportation analysis and other planning purposes. The zones vary in size from single city blocks in the downtown core, multiple blocks in outer neighborhoods, to even larger zones in historically industrial areas like the Hunters Point Shipyard.

The San Francisco County Transportation Authority (Transportation Authority) uses the San Francisco Chained Activity Model Process (SF-CHAMP) to estimate VMT by private automobiles and taxis for different land use types. Travel behavior in SF-CHAMP is calibrated based on observed behavior from the California Household Travel Survey 2010-2012, Census data regarding automobile ownership rates and county-to-county worker flows, and observed vehicle counts and transit boardings. SF-CHAMP uses a synthetic population, which is a set of individual actors that represents the Bay Area's actual population, who make simulated travel decisions for a complete day. The Transportation Authority uses tour-based analysis for office and residential uses, which examines the entire chain of trips over the course of a day, not just trips to and from the project. For retail uses, the Transportation Authority uses trip-based analysis, which counts VMT from individual trips to and from the project (as opposed to entire chain of trips). A trip-based approach, as opposed to a tour-based approach, is necessary for retail projects because a tour is likely to consist of trips stopping in multiple locations, and the summarizing of tour VMT to each location would over-estimate VMT. ^{14,15}

For residential development, the existing regional average daily VMT per capita is 17.2.¹⁶ For retail development, regional average daily retail VMT per employee is 14.9.¹⁷ Average daily VMT for these land

_

¹⁴ To state another way: a tour-based assessment of VMT at a retail site would consider the VMT for all trips in the tour, for any tour with a stop at the retail site. If a single tour stops at two retail locations, for example, a coffee shop on the way to work and a restaurant on the way back home, then both retail locations would be allotted the total tour VMT. A trip-based approach allows us to apportion all retail-related VMT to retail sites without double-counting.

¹⁵ San Francisco Planning Department, Executive Summary: Resolution Modifying Transportation Impact Analysis, Appendix F, Attachment A, March 3, 2016.

¹⁶ Includes the VMT generated by the households in the development and averaged across the household population to determine VMT per capita.

uses is projected to decrease in future 2040 cumulative conditions. Table 2 presents the VMT levels for transportation analysis zone (TAZ) 598, the TAZ in which the project site is located.

Table 2. Daily Vehicle Miles Traveled.

	Existing			Cumulative 2040				
Land Use	Bay Area Regional Average	Bay Area Regional Average minus 15%	TAZ 598	Percent +/- Threshold	Bay Area Regional Average	Bay Area Regional Average minus 15%	TAZ 598	Percent +/- Threshold
Households (Residential)	17.2	14.6	2.4	-84	16.1	13.7	2.0	-85
Employment (Retail)	14.9	12.6	9.2	-27	14.6	12.4	8.7	-30

A project would have a significant effect on the environment if it would cause substantial additional VMT. The State Office of Planning and Research's (OPR) *Revised Proposal on Updates to the CEQA Guidelines on Evaluating Transportation Impacts in CEQA* ("proposed transportation impact guidelines") recommends screening criteria to identify types, characteristics, or locations of projects that would not result in significant impacts to VMT. If a project meets one of the three screening criteria provided (Map-Based Screening, Small Projects, and Proximity to Transit Stations), then it is presumed that VMT impacts would be less than significant for the project and a detailed VMT analysis is not required. Map-Based Screening is used to determine if a project site is located within a transportation analysis zone that exhibits low levels of VMT; Small Projects are projects that would generate fewer than 100 vehicle trips per day; and the Proximity to Transit Stations criterion includes projects that are within a half mile of an existing major transit stop, have a floor area ratio of greater than or equal to 0.75, vehicle parking that is less than or equal to that required or allowed by the Planning Code without conditional use authorization, and are consistent with the applicable Sustainable Communities Strategy.

The proposed project meets the Map-Based Screening criterion because it is located in a TAZ that exhibits VMT that is 84 and 85 percent below the respective existing and cumulative (2040) screening thresholds (Bay Area Regional Average Minus 15%) for residential uses and 27 and 30 percent below the respective existing and cumulative (2040) screening thresholds for retail uses. In addition, the proposed project meets the Proximity to Transit Stations criterion. Therefore, the proposed project would not cause substantial additional VMT and impacts would be less-than-significant.

¹⁹ Ibid.

¹⁷ Retail travel is not explicitly captured in SF-CHAMP, rather, there is a generic "Other" purpose which includes retail shopping, medical appointments, visiting friends or family, and all other non-work, non-school tours. The retail efficiency metric captures all of the "Other" purpose travel generated by Bay Area households. The denominator of employment (including retail; cultural, institutional, and educational; and medical employment; school enrollment, and number of households) represents the size, or attraction, of the zone for this type of "Other" purpose travel.

¹⁸ San Francisco Planning Department. Eligibility Checklist: CEQA Section 21099 – Modernization of Transportation Analysis for 1245 Folsom Street (2015-014148ENV), September 20, 2018.

Trip Generation

The proposed project would construct one mixed-use and one residential building with a total of 37 dwelling units and 3,583 square feet of retail space. Localized trip generation for the proposed project was calculated using a trip-based analysis and information in the 2002 Transportation Impacts Analysis Guidelines for Environmental Review (SF Guidelines) developed by the San Francisco Planning Department.²⁰ The proposed project would generate an estimated 855 person trips (inbound and outbound) on a weekday daily basis, consisting of 303 person trips by auto (184 vehicle trips accounting for vehicle occupancy data for this Census Tract), 189 transit trips, 263 walk trips and 100 trips by other modes. During the p.m. peak hour, the proposed project would generate an estimated 103 person trips, consisting of 36 person trips by auto (25 vehicle trips accounting for vehicle occupancy data for this Census Tract), 25 transit trips, 30 walk trips and 12 trips by other modes.

Transit

The project site is well served by public transportation. Within one-quarter mile of the project site, the San Francisco Municipal Railway (Muni) operates the following bus lines: 8-Bayshore, 8AX-Bayshore A Express, 8BX-Bayshore B Express, 9-San Bruno, 9R-San Bruno Rapid, 12-Folsom/Pacific, 14-Mission, 14R-Mission Rapid, 14X-Mission Express, 19-Polk, 27-Bryant, 47-Van Ness and 83X-Mid-Market Express. The nearest bus stops, which serve the 12-Folsom/Pacific and 19-Polk bus lines, are located within 300 feet of the project site at the Folsom Street/8th Street and Folsom Street/9th Street intersections, respectively. The BART Civic Center station is located within one half-mile northwest of the project site.

According to the *Western SoMa Community Plan Transportation Impact Study*, all transit lines serving the plan area at the time of the study were operating well-below Muni's capacity utilization (the number of passengers on board a transit vehicle relative to the total capacity) of 85 percent.²¹ The proposed project would generate a total of 189 daily transit trips and 25 p.m. peak-hour transit trips, which would be distributed among the multiple transit lines serving the project vicinity. These 189 daily and 25 p.m. peak-hour transit trips, which would represent a minor contribution to the overall transit demand in the plan area, would be accommodated by existing transit capacity. Therefore, the proposed project would not result in unacceptable levels of transit service or cause an increase in transit service delays or operating costs.

As discussed above, the Western SoMa PEIR identified significant cumulative impacts related to delays in transit service. However, the proposed project would not contribute considerably to this impact, because its contribution of an estimated 189 daily and 25 p.m. peak-hour transit trips would not constitute a substantial proportion of the overall transit volume or the new transit trips generated by Western SoMa Community Plan projects.

For these reasons, the proposed project would not result in significant impacts related to transit beyond those identified in the Western SoMa PEIR.

²⁰ San Francisco Planning Department, Transportation Calculations for 1245 Folsom Street (2015-014148ENV), August 21, 2018.

²¹ LCW Consulting, Western SoMa Community Plan Transportation Impact Study, Table 4, June 2012.

Loading

The Western SoMa PEIR analyzed loading impacts associated with development projects and streetscape projects that would be implemented under the Western SoMa Community Plan. The analysis provided an overall comparison of proposed loading space supply with the Planning Code requirements and discussed the extent to which the estimated daily and peak-hour loading demand would affect loading conditions throughout the Plan Area. Based on the development anticipated under the Western SoMa PEIR, implementation of the Western SoMa Community Plan would generate about 446 delivery and service vehicle trips per day and a demand of about 26 loading spaces during the peak hour of loading activities throughout the Plan Area.

Since individual development projects implemented under the Western SoMa Community Plan would include off-street loading spaces consistent with Planning Code requirements, the loading demand generated by these development projects would be accommodated within the combination of proposed off-street loading spaces and existing and new on-street loading spaces. Therefore, loading impacts would be less than significant.

Pursuant to Planning Code Section 152.1, the proposed project is not required to provide any off-street loading spaces, because it does not include more than 100,000 gross square feet of residential use or more than 10,000 gross square feet of retail use. On the east side of Folsom Street, there is one on-street passenger loading zone directly opposite the project site and two commercial loading zones located south of the project site, but north of 9th Street. The proposed project would generate less than one loading trip per day, 22 which equates to an average peak-hour loading demand of less than one space. Therefore, the peak loading demand for the proposed project could be met by existing on-street loading zones.

Residential move-in/move-out activities would be accommodated by one of two options: the use of the existing on-street loading zones or the use of temporary loading permits on an as-needed basis.

Given the peak-hour loading demand of less than one space for the proposed project, the availability of existing on-street loading zones near the project site, and the options for accommodating residential move-in/move-out activities discussed above, the proposed project would not have significant loading impacts.

The Western SoMa PEIR stated that the Western SoMa Community Plan's transportation system improvements such as the widening of sidewalks and the construction of bulb-outs within the Plan Area, specifically along Folsom Street between 4th and 13th streets, could affect the existing supply of on-street commercial vehicle loading spaces. The PEIR identified Mitigation Measure M-TR-4: Provision of New Loading Spaces on Folsom Street, to reduce potential loading impacts on Folsom Street to less-than-significant levels. This mitigation measure would be applicable to the removal of any commercial vehicle loading spaces on Folsom Street within the Plan Area due to proposed transportation improvements and requires project sponsors to coordinate with the SFMTA to install new commercial vehicle loading spaces of equal length, on the same block, and on the same side of the street at locations where commercial vehicle loading spaces are removed.

-

²² San Francisco Planning Department, Transportation Calculations for 1245 Folsom Street (2015-014148ENV), August 21, 2018.

As previously described, the block of Folsom Street between 8th and 9th streets, which fronts the project site, includes two existing commercial vehicle loading spaces. These loading zones were created in 2018 as part of the street improvements included in the Folsom-Howard Streetscape Project and therefore, they will not be removed as a result of construction of the proposed project. Therefore, PEIR Mitigation Measure M-TR-4 is not applicable to the proposed project.

For these reasons, the proposed project would not result in significant loading impacts beyond those identified in the Western SoMa PEIR.

Bicycle

Bicycle lanes run along Folsom, Howard, 7th and 8th streets within the project vicinity. As noted above, the proposed project would generate about 12 p.m. peak hour trips by "other" modes, which includes bicycle trips. These project-generated bicycle trips would be accommodated by existing bicycle facilities and therefore, would not interfere with bicycle accessibility to the site or the adjoining area; the bicycle lane that runs along Folsom Street is located directly opposite the project site. In addition, the proposed project would not create potentially hazardous conditions for bicyclists because its proposed new parking garage would be accessed via Ringold Street. Furthermore, the project site is not located on the bicycle high injury network.

Therefore, the proposed project would not result in significant project-level or cumulative bicycle impacts.

Pedestrians

The Western SoMa PEIR acknowledged that the Western SoMa Community Plan Area is located in an area of San Francisco with one of the highest concentrations of pedestrian injuries and deaths. Pedestrian volumes within the Plan area are low to moderate, with higher pedestrian volumes along portions of Townsend, Brannan, and Bryant Streets, and near the Caltrain terminal at Fourth and King Streets. The Western SoMa PEIR identified a number of transportation system improvements that are within the project vicinity, which include: posting of "truck route" signs on 9th, 10th, Harrison, and Bryant Streets; installation of new signalized midblock pedestrian crossings at 8th and Natoma Streets; installation of streetscape and traffic calming improvements on Minna, Natoma, and Ringold Streets; installation of sidewalk extensions/bulb-outs on Folsom Street between 4th Street and 13th Street; and installation of gateway treatments at and in the vicinity of freeway off-ramps.

The Western SoMa PEIR determined that pedestrian trips generated by new development under the community plan would be accommodated by existing sidewalks and would not substantially affect pedestrian circulation on nearby sidewalks and crosswalks. While the frequency of conflicts between pedestrians and vehicles would be expected to increase with increased traffic and pedestrian volumes associated with new residential and non-residential developments, overall implementation of the plan would not have a significant impact on existing pedestrian conditions because vehicle traffic volumes and pedestrian activity would not increase to an extent that would induce a substantial increase in conflicts. Therefore, the Western SoMa PEIR found that impacts on pedestrians would be less than significant.

The proposed project would generate approximately 55 pedestrian trips (30 walking trips and 25 trips to/from nearby transit stops) during the p.m. peak hour. The new pedestrian trips would be accommodated by existing sidewalks and crosswalks within the vicinity. Furthermore, recent street

improvements completed under the aforementioned Folsom-Howard Streetscape Project, which include (in addition to the two new commercial loading zones) the installation of a passenger loading zone, parking-protected bikeway and bus boarding island between 8th and 9th streets along Folsom Street, have improved pedestrian facilities at the project site.

Therefore, the proposed project would not create potentially hazardous conditions for pedestrians or otherwise substantially interfere with pedestrian accessibility to the site and adjacent areas.

Therefore, the proposed project would not result in significant project-level or cumulative pedestrian impacts.

Conclusion

in

proximity

to

noise-generating

For the above reasons, the proposed project would not result in significant impacts that were not identified in the Western SoMa PEIR related to transportation and circulation and would not contribute considerably to cumulative transportation and circulation impacts that were identified in the Western SoMa PEIR.

Тор	ics:	Significant Impact Peculiar to Project or Project Site	Significant Impact not Identified in PEIR	Significant Impact due to Substantial New Information	No Significant Impact not Previously Identified in PEIR
5.	NOISE—Would the project:				
a)	Result in exposure of persons to or generation of noise levels in excess of standards established in the local general plan or noise ordinance, or applicable standards of other agencies?				\boxtimes
b)	Result in exposure of persons to or generation of excessive groundborne vibration or groundborne noise levels?				
c)	Result in a substantial permanent increase in ambient noise levels in the project vicinity above levels existing without the project?				
d)	Result in a substantial temporary or periodic increase in ambient noise levels in the project vicinity above levels existing without the project?				
e)	For a project located within an airport land use plan area, or, where such a plan has not been adopted, in an area within two miles of a public airport or public use airport, would the project expose people residing or working in the area to excessive noise levels?				
f)	For a project located in the vicinity of a private airstrip, would the project expose people residing or working in the project area to excessive noise levels?				
g)	Be substantially affected by existing noise levels?				\boxtimes

SAN FRANCISCO
PLANNING DEPARTMENT

such

as

PDR,

retail,

entertainment,

17

The Western SoMa PEIR identified potential conflicts related to residences and other noise-sensitive uses

uses

cultural/institutional/educational, and office uses. In addition, the Western SoMa PEIR noted that implementation of the *Western SoMa Community Plan* would incrementally increase traffic-generated noise on some streets in the Plan Area and would result in construction noise impacts from pile driving and other construction activities. The Western SoMa PEIR identified six noise mitigation measures that would reduce noise impacts to less-than-significant levels.²³

PEIR Mitigation Measure M-NO-1c: Siting of Noise-Generating Uses, requires a noise analysis for new development including commercial, industrial, or other uses that would be expected to generate noise levels in excess of ambient noise in the project vicinity in order to reduce potential conflicts between existing sensitive receptors and new noise-generating uses. The proposed project, which consists of 37 dwelling units and 3,583 square feet of retail use, does not include any substantial noise-generating uses. Therefore, PEIR Mitigation Measure M-NO-1c is not applicable to the proposed project.

PEIR Mitigation Measures M-NO-2a: General Construction Noise Control Measures, and M-NO-2b: Noise Control Measures During Pile Driving, require implementation of noise controls during construction in order to reduce construction-related noise impacts. The proposed project would demolish an existing two-story building and construct a six-story mixed-use building and a five-story residential building. These activities would contribute to construction-related noise impacts. Therefore, PEIR Mitigation Measure M-NO-2a, discussed under Project Mitigation Measure 4 within the Mitigation Measures section below, would be applicable to the proposed project. However, since the proposed project would install a stiffened mat foundation system to support the new buildings (see Project Description and Geology and Soils sections), the vibration effects typically generated by pile-driving activities would be avoided. Therefore, PEIR Mitigation Measure M-NO-2b is not applicable to the proposed project.

In addition, all construction activities for the proposed project (approximately 35 months) would be subject to the San Francisco Noise Ordinance (Noise Ordinance), which is codified as Article 29 of the San Francisco Police Code. The Noise Ordinance regulates construction noise and requires that construction work be conducted in the following manner: (1) noise levels of construction equipment, other than impact tools, must not exceed 80 dBA²⁴ at a distance of 100 feet from the source (the equipment generating the noise); (2) impact tools must have intake and exhaust mufflers that are approved by the Director of SFPW or the Director of the DBI to best accomplish maximum noise reduction; and (3) if the noise from the construction work would exceed the ambient noise levels at the site property line by

Western SoMa PEIR Mitigation Measures M-NO-1a, M-NO-1b, and M-NO-1d address the siting of sensitive land uses in noisy environments. In a decision issued on December 17, 2015, the California Supreme Court held that CEQA does not generally require an agency to consider the effects of existing environmental conditions on a proposed project's future users or residents except where a project or its residents may exacerbate existing environmental hazards (California Building Industry Association v. Bay Area Air Quality Management District, December 17, 2015, Case No. S213478. Available at: http://www.courts.ca.gov/opinions/documents/S213478.PDF). As noted above, the Western SoMa PEIR determined that incremental increases in traffic-related noise attributable to implementation of the Western SoMa Community Plan would be less than significant and thus would not exacerbate the existing noise environment. Therefore, Western SoMa PEIR Mitigation Measures M-NO-1a, M-NO-1b, and M-NO-1d are not applicable. Nonetheless, for all noise-sensitive uses, the general requirements for adequate interior noise levels of Mitigation Measures M-NO-1a and M-NO-1b are met by compliance with the acoustical standards required under the California Building Standards Code (California Code of Regulations Title 24).

²⁴ The standard method used to quantify environmental noise involves evaluating the sound with an adjustment to reflect the fact that human hearing is less sensitive to low-frequency sound than to mid- and high-frequency sound. This measurement adjustment is called "A" weighting, and the data are reported in A-weighted decibels (dBA).

5 dBA, the work must not be conducted between 8:00 p.m. and 7:00 a.m. unless the Director of SFPW authorizes a special permit for conducting the work during that period.

The DBI is responsible for enforcing the Noise Ordinance for private construction projects during normal business hours (8:00 a.m. to 5:00 p.m.), and the Police Department is responsible for enforcing the Noise Ordinance during all other hours. Nonetheless, during the approximately 16-month construction period for the proposed project, occupants of nearby properties could be disturbed by construction noise. There may be times when construction noise could interfere with indoor activities in residences and businesses near the project site and be perceived as an annoyance by the occupants of nearby properties. The increase in project-related construction noise in the project vicinity would not be considered a significant impact of the proposed project, because the construction noise would be temporary (approximately 35 months), intermittent, and restricted in occurrence and level, as the contractor is subject to and would comply with the Noise Ordinance. Compliance with the Noise Ordinance would reduce any construction-related noise effects on nearby residences to the greatest extent feasible.

The project site is not located within an airport land use plan area, within two miles of a public airport, or in the vicinity of a private airstrip. Therefore, initial study checklist topics 5e and 5f are not applicable to the proposed project.

For these reasons, the proposed project would not result in significant noise impacts beyond those identified in the Western SoMa PEIR.

Тор	vics:	Significant Impact Peculiar to Project or Project Site	Significant Impact not Identified in PEIR	Significant Impact due to Substantial New Information	No Significant Impact not Previously Identified in PEIR
6.	AIR QUALITY—Would the project:				
a)	Conflict with or obstruct implementation of the applicable air quality plan?				\boxtimes
b)	Violate any air quality standard or contribute substantially to an existing or projected air quality violation?				
c)	Result in a cumulatively considerable net increase of any criteria pollutant for which the project region is non-attainment under an applicable federal, state, or regional ambient air quality standard (including releasing emissions which exceed quantitative thresholds for ozone precursors)?				
d)	Expose sensitive receptors to substantial pollutant concentrations?				\boxtimes
e)	Create objectionable odors affecting a substantial number of people?				\boxtimes

The Western SoMa PEIR identified significant and unavoidable impacts related to the violation of an air quality standard, uses that emit diesel particulate matter (DPM), exposure of sensitive land uses to substantial pollutant concentrations, and construction emissions. The Western SoMa PEIR identified five

mitigation measures that would help reduce air quality impacts; however, due to the uncertain nature of future development proposals that would result from adoption of the Western SoMa Community Plan, it could not be determined whether implementation of these mitigation measures would reduce impacts to less-than-significant levels.

Construction Dust Control

The San Francisco Board of Supervisors approved a series of amendments to the San Francisco Building and Health Codes, generally referred to as the Construction Dust Control Ordinance (Ordinance No. 176-08, effective August 29, 2008). The intent of this ordinance is to reduce the quantity of fugitive dust generated during site preparation, demolition, and construction work in order to protect the health of the general public and of on-site workers, to minimize public nuisance complaints, and to avoid orders to stop work by the DBI. Project-related construction activities would result in construction dust, primarily from ground-disturbing activities. In compliance with the Construction Dust Control Ordinance, the project sponsor and contractor responsible for construction activities at the project site would be required to control construction dust on the site through a combination of watering disturbed areas, covering stockpiled materials, sweeping streets and sidewalks, and other measures. The regulations and procedures set forth in the Construction Dust Control Ordinance would ensure that construction dust impacts would not be significant.

Criteria Air Pollutants

The Bay Area Air Quality Management District (BAAQMD) is the regional agency with jurisdiction over the nine-county San Francisco Bay Area Air Basin. As part of its *CEQA Air Quality Guidelines*, the BAAQMD developed screening criteria for determining whether a project's criteria air pollutant emissions would violate an air quality standard, contribute to an existing or projected air quality violation, or result in a cumulatively considerable net increase in criteria air pollutants. Pursuant to the air quality guidelines, projects that meet the screening criteria do not have a significant impact related to criteria air pollutants. Criteria air pollutant emissions during construction and operation of the proposed project would meet the air quality guidelines screening criteria. The proposed project, with a total of 37 dwelling units and 3,583 square feet of retail use, is below both the construction screening criteria and the operational screening criteria for the "apartment, mid-rise" land use type and all of the commercial land use types. Therefore, the proposed project would not have a significant impact related to criteria air pollutants, and a detailed air quality assessment is not required.

PEIR Mitigation Measure M-AQ-2: Transportation Demand Management Strategies for Future Development Projects is required for projects generating more than 3,500 daily vehicle trips, resulting in excessive criteria pollutant emissions. The proposed project would generate 184 daily vehicle trips. Therefore, PEIR Mitigation Measure M-AQ-2 is not applicable to the proposed project.

Health Risk

²⁶ Ibid.

Bay Area Air Quality Management District, CEQA Air Quality Guidelines, Updated May 2017, http://www.baaqmd.gov/plans-and-climate/california-environmental-quality-act-ceqa/updated-ceqa-guidelines, accessed August 21, 2018.

Subsequent to certification of the Western SoMa PEIR, the San Francisco Board of Supervisors approved a series of amendments to the San Francisco Building and Health Codes (Ordinance No. 224-14, effective December 7, 2014), generally referred to as Health Code Article 38: Enhanced Ventilation Required for Urban Infill Sensitive Use Developments (Article 38). The purpose of Article 38 is to protect the public health and welfare by establishing an Air Pollutant Exposure Zone (APEZ) and imposing an enhanced ventilation requirement for all urban infill sensitive use development within the APEZ. The project site is within an APEZ. The APEZ, as defined in Article 38, consists of areas that, based on modeling of all known air pollutant sources, exceed health protective standards for cumulative PM25 concentration and cumulative excess cancer risk. The APEZ incorporates health vulnerability factors and proximity to freeways. Projects within the APEZ, such as the proposed project, require special consideration to determine whether the project's activities would expose sensitive receptors to substantial air pollutant concentrations or add emissions to areas already adversely affected by poor air quality.

Siting Sensitive Land Uses

Article 38 requires that sensitive-use projects (i.e., residential, school, child care) located within the APEZ, such as the proposed project, submit an Enhanced Ventilation Proposal for approval by the Department of Public Health (DPH) that achieves protection from PM2.5 (fine particulate matter) equivalent to that associated with a Minimum Efficiency Reporting Value 13 filtration. The DBI will not issue a building permit without written notification from the Director of the DPH that the applicant has an approved Enhanced Ventilation Proposal.

In compliance with Article 38, the project sponsor submitted an initial application to the DPH.²⁷ The regulations and procedures set forth in Article 38 would ensure that exposure to sensitive receptors would not be significant. These requirements supersede the provisions of PEIR Mitigation Measure M-AQ-3: Reduction in Exposure to Toxic Air Contaminants for New Sensitive Receptors. Therefore, PEIR Mitigation Measure M-AQ-3 is no longer applicable to the proposed project, and impacts related to siting new sensitive land uses would be less than significant through compliance with Article 38.

Siting New Sources

PEIR Mitigation Measure M-AQ-4: Siting of Uses that Emit PM_{2.5} or DPM and Other TACs, requires analysis of operational emissions for new development that would generate substantial levels of TACs as part of everyday operations, whether from stationary or mobile sources. The proposed project would use backup batteries in lieu of backup diesel generators and does not propose any other sources that would emit DPM or other toxic air contaminants. For these reasons, PEIR Mitigation Measure M-AQ-4 is not applicable to the proposed project.

Construction

The proposed project would require heavy-duty off-road diesel vehicles and equipment during the first few months of the anticipated 35-month construction period. PEIR Mitigation Measure M-AQ-6: Construction Emissions Minimization Plan for Criteria Air Pollutants, requires that a development project that may exceed the standards for criteria air pollutants undergo an analysis of its construction

²⁷ San Francisco Department of Public Health, Application for Article 38 Compliance Assessment: 1245 Folsom Street, August 23, 2018.

emissions. If, based on that analysis, the construction emissions may be significant, the project sponsor shall submit a Construction Emissions Minimization Plan for review and approval by the Planning Department. As discussed above, the proposed project does not exceed the BAAQMD's construction screening criterion for the "apartment, mid-rise" land use type or any of the commercial land use types. For this reason, PEIR Mitigation Measure M-AQ-6 is not applicable to the proposed project.

PEIR Mitigation Measure M-AQ-7: Construction Emissions Minimization Plan for Health Risks and Hazards requires projects proposing construction in areas of poor air quality to maintain and operate construction equipment so as to minimize exhaust emissions of particulates and other pollutants. PEIR Mitigation Measure M-AQ-7 requires, among other things, diesel equipment to meet a minimum performance standard (all engines greater than 25 horsepower must meet Tier 2 emissions standards and be equipped with a Level 3-verified diesel emissions control strategy). The project site is located within an APEZ, and construction activities from the proposed project would result in DPM and other TACs from equipment exhaust, construction-related vehicular activity, and construction worker automobile trips. Construction would last approximately 35 months, and diesel-generating equipment would be required for the duration of the project's construction phase. As a result, the proposed project's temporary and variable construction activities would result in short-term emissions of DPM and other TACs that would add emissions to areas already adversely affected by poor air quality. Therefore, PEIR Mitigation Measure M-AQ-7 is applicable to the proposed project and is discussed under Project Mitigation Measure 5 within the Mitigation Measures section below. Implementation of this mitigation measure would result in less-than-significant air quality impacts from construction vehicles and equipment.

Conclusion

As discussed above, the proposed project is required to comply with the provisions of Health Code Article 38 and the Construction Dust Control Ordinance. In addition, implementation of Project Mitigation Measure 5 would reduce construction-related air quality impacts to less-than-significant levels. For these reasons, the proposed project would not result in significant air quality impacts beyond those identified in the Western SoMa PEIR.

Тор	oics:	Significant Impact Peculiar to Project or Project Site	Significant Impact not Identified in PEIR	Significant Impact due to Substantial New Information	No Significant Impact not Previously Identified in PEIR
7.	GREENHOUSE GAS EMISSIONS— Would the project:				
a)	Generate greenhouse gas emissions, either directly or indirectly, that may have a significant impact on the environment?				
b)	Conflict with any applicable plan, policy, or regulation of an agency adopted for the purpose of reducing the emissions of greenhouse gases?				

Western SoMa PEIR

The Bay Area Air Quality Management District (Air District) has prepared guidelines and methodologies for analyzing greenhouse gas (GHG) emissions. These guidelines are consistent with CEQA Guidelines Sections 15064.4 and 15183.5, which address the analysis and determination of significant impacts from a proposed project's GHG emissions and allow for projects that are consistent with an adopted GHG reduction strategy to conclude that the project's GHG impact would be less than significant. San Francisco's Strategies to Address Greenhouse Gas Emissions28 presents a comprehensive assessment of policies, programs, and ordinances that collectively represent San Francisco's GHG reduction strategy in compliance with the Air District and CEQA guidelines. These GHG reduction actions have resulted in a 28 percent reduction in GHG emissions in 2015 compared to 1990 levels,²⁹ exceeding the year 2020 reduction goals outlined in the Air District's 2017 Clean Air Plan,30 Executive Order S-3-05,31 and Assembly Bill 32 (also known as the Global Warming Solutions Act). 32, 33 In addition, San Francisco's GHG reduction goals are consistent with, or more aggressive than, the long-term goals established under Executive Orders S-3-05³⁴ and B-30-15,^{35, 36} and Senate Bill 32.^{37, 38} Therefore, projects that are consistent with San Francisco's GHG reduction strategy would not result in GHG emissions that would have a significant effect on the environment and would not conflict with state, regional, and local GHG reduction plans and regulations.

The Western SoMa PEIR determined that the goals and policies of the area plan were consistent with San Francisco's GHG reduction strategy and that implementation of the area plan policies would ensure that subsequent development would be consistent with GHG plans and would result in less-than-significant impacts with related to GHG emissions.

San Francisco Planning Department, Strategies to Address Greenhouse Gas Emissions in San Francisco, 2017, http://sf-planning.org/strategies-address-greenhouse-gas-emissions, accessed August 21, 2018.

_

²⁹ ICF International, Technical Review of the 2012 Community-wide GHG Inventory for the City and County of San Francisco, January 21, 2015, <a href="http://sfenvironment.org/sites/default/files

³⁰ Bay Area Air Quality Management District, Clean Air Plan, April 2017, http://www.baaqmd.gov/plans-and-climate/air-quality-plans/current-plans, accessed August 21, 2018.

Office of the Governor, Executive Order S-3-05, June 1, 2005, http://www.climatechange.ca.gov/state/executive orders.html, accessed August 21, 2018.

³² California Legislative Information, Assembly Bill 32, September 27, 2006, http://www.leginfo.ca.gov/pub/05-06/bill/asm/ab 0001-0050/ab 32 bill 20060927 chaptered.pdf, accessed August 21, 2018.

Executive Order S-3-05, Assembly Bill 32, and the Bay Area 2010 Clean Air Plan set a target of reducing GHG emissions to below 1990 levels by year 2020.

Executive Order S-3-05 sets forth a series of target dates by which statewide emissions of GHGs need to be progressively reduced, as follows: by 2010, reduce GHG emissions to 2000 levels (approximately 457 million metric tons of carbon dioxide equivalent (MTCO2E)); by 2020, reduce emissions to 1990 levels (approximately 427 million MTCO2E); and by 2050, reduce emissions to 80 percent below 1990 levels (approximately 85 million MTCO2E). Because of the differential heat absorption potential of various GHGs, GHG emissions are frequently measured in "carbon dioxide-equivalent," which present a weighted average based on each gas's heat absorption (or "global warming") potential.

Office of the Governor, Executive Order B-30-15, April 29, 2015, https://www.gov.ca.gov/news.php?id=18938, accessed August 21, 2018. Executive Order B-30-15 sets a state GHG emissions reduction goal of 40 percent below 1990 levels by the year 2030.

³⁶ San Francisco's GHG reduction goals are codified in Section 902 of the Environment Code and include: (i) by 2008, determine City GHG emissions for year 1990; (ii) by 2017, reduce GHG emissions by 25 percent below1990 levels; (iii) by 2025, reduce GHG emissions by 40 percent below 1990 levels; and by 2050, reduce GHG emissions by 80 percent below 1990 levels.

³⁷ Senate Bill 32 amends California Health and Safety Code Division 25.5 (also known as the California Global Warming Solutions Act of 2006) by adding Section 38566, which directs that statewide greenhouse gas emissions be reduced by 40 percent below 1990 levels by 2030.

³⁸ Senate Bill 32 was paired with Assembly Bill 197, which would modify the structure of the State Air Resources Board; institute requirements for the disclosure of greenhouse gas emissions, criteria pollutants, and toxic air contaminants; and establish requirements for the review and adoption of rules, regulations, and measures for the reduction of greenhouse gas emissions.

Proposed Project

The proposed project could increase the intensity of use of the project site by replacing a two-story commercial building, currently housing an independent school, with 37 dwelling units and 3,583 square feet of retail space. Therefore, the proposed project could contribute to annual long-term increases in GHGs as a result of residential operations that result in an increase in energy use, water use, wastewater treatment, and solid waste disposal. Construction activities would also result in temporary increases in GHG emissions.

The proposed project would be subject to regulations adopted to reduce GHG emissions as identified in the GHG reduction strategy. As discussed below, compliance with the applicable regulations would reduce the project's GHG emissions related to transportation, energy use, waste disposal, volatile organic compounds (VOCs) and wood burning.

Compliance with the City's Transportation Sustainability Fee and bicycle parking requirements would reduce the proposed project's transportation-related GHG emissions. These regulations reduce GHG emissions from single-occupancy vehicles by promoting the use of alternative transportation modes with zero or lower GHG emissions on a per capita basis.

The proposed project would be required to comply with the energy efficiency requirements of the City's Green Building Code, the Stormwater Management Ordinance, Water Efficient Irrigation Ordinance, and the Residential Water Conservation Ordinance, all of which would promote energy and water efficiency, thereby reducing the proposed project's energy-related GHG emissions.³⁹

The proposed project's waste-related emissions would be reduced through compliance with the City's Recycling and Composting Ordinance, Construction and Demolition Debris Recovery Ordinance, and construction and demolition debris recycling requirements. These regulations reduce the amount of materials sent to a landfill, reducing GHGs emitted by landfill operations. These regulations also promote reuse of materials, conserving their embodied energy⁴⁰ and reducing the energy required to produce new materials.

Compliance with the City's street tree planting requirements would serve to increase carbon sequestration. Regulations requiring low-emitting finishes would reduce VOCs.⁴¹ Thus, the proposed project was determined to be consistent with San Francisco's GHG reduction strategy.⁴²

Therefore, the proposed project's GHG emissions would not conflict with state, regional, and local GHG reduction plans and regulations. Furthermore, the proposed project is within the scope of the development evaluated in the PEIR and would not result in impacts associated with GHG emissions beyond those disclosed in the PEIR. For these reasons, the proposed project would not result in significant GHG emissions that were not identified in the Western SoMa PEIR, and no mitigation measures are necessary.

³⁹ Compliance with water conservation measures reduces the energy (and GHG emissions) required to convey, pump, and treat water required for the project.

Embodied energy is the total energy required for the extraction, processing, manufacture, and delivery of building materials to the building site.

While not a GHG, VOCs are precursor pollutants that form ground-level ozone. Increased ground-level ozone is an anticipated effect of future global warming that would result in added health effects locally. Reducing VOC emissions would reduce the anticipated local effects of global warming.

⁴² San Francisco Planning Department, *Greenhouse Gas Analysis: Compliance Checklist: 1245 Folsom Street (2015-014148NV)*, August 22, 2018.

Тор	oics:	Significant Impact Peculiar to Project or Project Site	Significant Impact not Identified in PEIR	Significant Impact due to Substantial New Information	No Significant Impact not Previously Identified in PEIR
8.	WIND AND SHADOW—Would the project:				
a)	Alter wind in a manner that substantially affects public areas?				\boxtimes
b)	Create new shadow in a manner that substantially affects outdoor recreation facilities or other public areas?				

Wind

The Western SoMa PEIR determined that implementation of the Western SoMa Community Plan would have a potentially significant impact related to the alteration of wind in a manner that would substantially affect public areas. However, the PEIR determined that this impact could be reduced to a less-than-significant level with implementation of PEIR Mitigation Measure M-WS-1: Screening-Level Wind Analysis and Wind Testing, which would require a wind analysis for any new structures within the Plan Area that are 80 feet or taller.

Based upon experience of the Planning Department in reviewing wind analyses and expert opinion on other projects, it is generally the case that projects less than 80 feet in height would not have the potential to generate significant wind impacts. The proposed 64-foot-tall mixed-use building and 45-foot-tall residential building would be taller than existing buildings on the project block, but would not contribute to the significant wind impact identified in the Western SoMa PEIR, because the proposed buildings would not exceed 80 feet in height. Therefore, PEIR Mitigation Measure M-WS-1 is not applicable to the proposed project.

For these reasons, the proposed project is not anticipated to cause significant wind impacts beyond those identified in the Western SoMa PEIR.

Shadow

Planning Code Section 295 generally prohibits new structures above 40 feet in height that would cast additional shadows on open space that is under the jurisdiction of the San Francisco Recreation and Park Department between one hour after sunrise and one hour before sunset, at any time of the year, unless that shadow would not result in a significant adverse effect on the use of the open space. The Western SoMa PEIR determined that implementation of the Western SoMa Community Plan would have a significant and unavoidable impact related to the creation of new shadows in a manner that would substantially affect outdoor recreation facilities or other public areas. No mitigation measures were identified in the PEIR.

The proposed project would demolish an existing two-story commercial building and construct a 64-foot-tall mixed-use building and a 45-foot-tall residential building. The Planning Department prepared a preliminary shadow fan analysis and determined that the proposed project would not cast any new shadow on San Francisco Recreation and Park Department properties or other publically accessible open

spaces.⁴³ The proposed project would shade portions of nearby streets, sidewalks, and private properties in the project vicinity at different times of the day throughout the year. However, shadows on streets and sidewalks would be transitory in nature, would not exceed levels commonly expected in urban areas, and would be considered a less-than-significant impact under CEQA. Although occupants of nearby properties may regard the increase in shadow as undesirable, the limited increase in shading of private properties as a result of the proposed project would not be considered a significant impact under CEQA.

For these reasons, the project would not contribute to the significant shadow impact identified in the Western SoMa PEIR.

Тор	oics:	Significant Impact Peculiar to Project or Project Site	Significant Impact not Identified in PEIR	Significant Impact due to Substantial New Information	No Significant Impact not Previously Identified in PEIR
9.	RECREATION—Would the project:				
a)	Increase the use of existing neighborhood and regional parks or other recreational facilities such that substantial physical deterioration of the facilities would occur or be accelerated?				
b)	Include recreational facilities or require the construction or expansion of recreational facilities that might have an adverse physical effect on the environment?				
c)	Physically degrade existing recreational resources?				\boxtimes

The Western SoMa PEIR determined that implementation of the Western SoMa Community Plan would not result in substantial or accelerated deterioration of existing recreational resources or require the construction or expansion of recreational facilities that may have an adverse effect on the environment. No mitigation measures were identified in the PEIR.

Since the proposed project is consistent with the development density established and analyzed under the Western SoMa Community Plan, it would not degrade any recreational facilities. Therefore, the proposed project would not result in any impacts on recreational facilities beyond those analyzed in the Western SoMa PEIR.

SAN FRANCISCO
PLANNING DEPARTMENT

26

⁴³ San Francisco Planning Department, Preliminary Shadow Fan: 1245 Folsom Street (2015-014148ENV), August 28, 2018.

Тор	ics:	Significant Impact Peculiar to Project or Project Site	Significant Impact not Identified in PEIR	Significant Impact due to Substantial New Information	No Significant Impact not Previously Identified in PEIR
10.	UTILITIES AND SERVICE SYSTEMS— Would the project:				
a)	Exceed wastewater treatment requirements of the applicable Regional Water Quality Control Board?				
b)	Require or result in the construction of new water or wastewater treatment facilities or expansion of existing facilities, the construction of which could cause significant environmental effects?				
c)	Require or result in the construction of new storm water drainage facilities or expansion of existing facilities, the construction of which could cause significant environmental effects?				
d)	Have sufficient water supply available to serve the project from existing entitlements and resources, or require new or expanded water supply resources or entitlements?				
e)	Result in a determination by the wastewater treatment provider that would serve the project that it has inadequate capacity to serve the project's projected demand in addition to the provider's existing commitments?				
f)	Be served by a landfill with sufficient permitted capacity to accommodate the project's solid waste disposal needs?				
g)	Comply with federal, state, and local statutes and regulations related to solid waste?				\boxtimes

The Western SoMa PEIR determined that the anticipated increase in population as a result of Plan implementation would not result in a significant impact on the provision of water, wastewater collection and treatment, and solid waste collection and disposal. No mitigation measures were identified in the PEIR.

As the proposed project is consistent with the development density established under the Western SoMa Community Plan, there would be no additional impacts on utilities and service systems beyond those analyzed in the Western SoMa PEIR.

Topics:		Significant Impact Peculiar to Project or Project Site	Significant Impact not Identified in PEIR	Impact not Substantial New	No Significant Impact not Previously Identified in PEIR
11.	PUBLIC SERVICES—Would the project:				
a)	Result in substantial adverse physical impacts associated with the provision of, or the need for, new or physically altered governmental facilities, the construction of which could cause significant environmental impacts, in order to maintain acceptable service ratios, response times, or other performance objectives for any public services such as fire protection, police protection, schools, parks, or other services?				

The Western SoMa PEIR determined that the anticipated increase in population as a result of Plan implementation would not result in a significant impact on public services, including fire protection, police protection, and public schools. No mitigation measures were identified in the PEIR.

As the proposed project is consistent with the development density established under the Western SoMa Community Plan, there would be no additional impacts on public services beyond those analyzed in the Western SoMa PEIR.

Тор	ics:	Significant Impact Peculiar to Project or Project Site	Significant Impact not Identified in PEIR	Significant Impact due to Substantial New Information	No Significant Impact not Previously Identified in PEIR
12.	BIOLOGICAL RESOURCES—Would the project:				
a)	Have a substantial adverse effect, either directly or through habitat modifications, on any species identified as a candidate, sensitive, or special-status species in local or regional plans, policies, or regulations, or by the California Department of Fish and Game or U.S. Fish and Wildlife Service?				
b)	Have a substantial adverse effect on any riparian habitat or other sensitive natural community identified in local or regional plans, policies, regulations or by the California Department of Fish and Game or U.S. Fish and Wildlife Service?				
c)	Have a substantial adverse effect on federally protected wetlands as defined by Section 404 of the Clean Water Act (including, but not limited to, marsh, vernal pool, coastal, etc.) through direct removal, filling, hydrological interruption, or other means?				
d)	Interfere substantially with the movement of any native resident or migratory fish or wildlife species or with established native resident or migratory wildlife corridors, or impede the use of native wildlife nursery sites?				

Τομ	pics:	Significant Impact Peculiar to Project or Project Site	Significant Impact not Identified in PEIR	Significant Impact due to Substantial New Information	No Significant Impact not Previously Identified in PEIR
e)	Conflict with any local policies or ordinances protecting biological resources, such as a tree preservation policy or ordinance?				
f)	Conflict with the provisions of an adopted Habitat Conservation Plan, Natural Community Conservation Plan, or other approved local, regional, or state habitat conservation plan?				\boxtimes

As discussed in the Western SoMa PEIR, the Plan Area is almost fully developed with buildings and other improvements such as streets and parking lots. Most of the Plan Area consists of structures that have been in industrial use for many years. As a result, landscaping and other vegetation is sparse, except for a few parks. Because future development projects under the Western SoMa Community Plan would largely consist of new construction in heavily built-out former industrial neighborhoods, loss of vegetation or disturbance of wildlife other than common urban species would be minimal. Therefore, the Western SoMa PEIR concluded that implementation of the Western SoMa Community Plan would not result in any significant effects related to riparian habitat, wetlands, movement of migratory species, local policies or ordinances protecting biological resources, or habitat conservation plans.

The Western SoMa PEIR determined that the Western SoMa Community Plan would result in significant, but mitigable impacts on special-status birds and bats that may be nesting in trees or roosting in buildings that are proposed for removal/demolition as part of an individual project. As identified in the PEIR, Mitigation Measures M-BI-1a: Pre-Construction Special-Status Bird Surveys, and M-BI-1b: Pre-Construction Special-Status Bat Surveys, would reduce these impacts to less-than-significant levels.

PEIR Mitigation Measure M-BI-1a requires that building permits issued for construction of projects within the Plan Area include conditions of approval requiring pre-construction special-status bird surveys when trees would be removed or buildings would be demolished as part of an individual project. Pre-construction special-status bird surveys shall be conducted by a qualified biologist between February 1 and August 15 if tree removal or building demolition is scheduled to take place during that period. The proposed project is subject to PEIR Mitigation Measure M-BI-1a, which is identified as Project Mitigation Measure 6 in the Mitigation Measures section below.

PEIR Mitigation Measure M-BI-1b requires pre-construction special-status bat surveys by a qualified bat biologist when large trees (those with trunks over 12 inches in diameter) are to be removed, or when vacant buildings or buildings used seasonally or not occupied, especially in the upper stories, are to be demolished. The proposed project would not involve removal of any large trees but would involve demolition of an existing two-story commercial building that is currently being used as an independent school, which operates seasonally (i.e., September to June). Therefore, PEIR Mitigation Measure M-BI-1b, which is identified as Project Mitigation Measure 7 in the Mitigation Measures section below, is applicable to the proposed project.

Since the proposed project includes the mitigation measures discussed above and is consistent with the development density established under the Western SoMa Community Plan, there would be no additional impacts on biological resources beyond those analyzed in the Western SoMa PEIR.

Тор	ics:	Significant Impact Peculiar to Project or Project Site	Significant Impact not Identified in PEIR	Significant Impact due to Substantial New Information	No Significant Impact not Previously Identified in PEIR
13.	GEOLOGY AND SOILS—Would the project:				
a)	Expose people or structures to potential substantial adverse effects, including the risk of loss, injury, or death involving:				
	i) Rupture of a known earthquake fault, as delineated on the most recent Alquist-Priolo Earthquake Fault Zoning Map issued by the State Geologist for the area or based on other substantial evidence of a known fault? (Refer to Division of Mines and Geology Special Publication 42.)				
	ii) Strong seismic ground shaking?				\boxtimes
	iii) Seismic-related ground failure, including liquefaction?				
	iv) Landslides?				\boxtimes
b)	Result in substantial soil erosion or the loss of topsoil?				\boxtimes
c)	Be located on geologic unit or soil that is unstable, or that would become unstable as a result of the project, and potentially result in onor off-site landslide, lateral spreading, subsidence, liquefaction, or collapse?				
d)	Be located on expansive soil, as defined in Table 18-1-B of the Uniform Building Code, creating substantial risks to life or property?				
e)	Have soils incapable of adequately supporting the use of septic tanks or alternative wastewater disposal systems where sewers are not available for the disposal of wastewater?				
f)	Change substantially the topography or any unique geologic or physical features of the site?				\boxtimes

The Western SoMa PEIR concluded that implementation of the Western SoMa Community Plan would indirectly increase the population that would be subject to geologic hazards, including earthquakes, seismically induced ground shaking, liquefaction, and landslides. The PEIR also noted that new development is generally safer than comparable older development due to improvements in building codes and construction techniques. Compliance with applicable codes and recommendations made in project-specific geotechnical analyses would not eliminate earthquake risk, but would reduce them to an acceptable level given the seismically active characteristics of the San Francisco Bay Area. Therefore, the PEIR concluded that implementation of the Western SoMa Community Plan would not result in significant impacts related to geologic hazards. No mitigation measures were identified in the PEIR.

As previously described, the proposed project would install a stiffened mat foundation to support the new buildings and excavate an 8,250-square-foot area to a maximum depth of 20 feet, removing

approximately 6,111 cubic yards of soil. A geotechnical investigation was conducted to assess the geologic, soil and groundwater conditions underlying the project site and to provide recommendations related to the proposed project's design and construction. The geotechnical investigation included a reconnaissance of the site and surrounding vicinity; sampling and logging of one test boring (extended to a depth of ten feet below ground surface); laboratory testing of selected soil samples collected from the boring; a review of published geotechnical and geologic data pertinent to the project area; geotechnical interpretation and engineering analyses; and preparation of a summary report. The findings and recommendations presented in the report are summarized below.⁴⁴

The project site is located near the edge of what was formerly Sullivan's Marsh (the tidal flats of old Mission Bay), which was filled with poorly compacted dune sand and rubble in the late 1800s. The site test boring indicates that the project site is underlain by approximately 2.5 feet of medium dense, poorly graded gravel with varying amounts of sand and clay followed by very loose to medium dense, poorly graded sand to the maximum depth explored (10 feet bgs). Free groundwater was not encountered at the maximum depth explored, but is anticipated to occur at a depth of about 15 feet bgs, with the depth varying seasonally. In the site vicinity, the depth to bedrock has been estimated to exceed 200 feet. There are no known active earthquake faults that run underneath the project site or in the project vicinity; the closest active fault to the project site is the San Andreas Fault, which is located about 7.5 miles southwest. The project site is not in a landslide hazard zone, but is located within a liquefaction hazard zone.

The geotechnical report concludes that the proposed project may be supported by stiffened mat foundation designed to span zones of non-support and tie structural elements together. The geotechnical report also includes recommendations related to site preparation, site grading, seismic design, foundation system alternatives, and retaining walls.

The proposed project is required to comply with the San Francisco Building Code, which ensures the safety of all new construction in San Francisco. The Department of Building Inspection (DBI) will review the project-specific geotechnical report during its review of the building permit application for the proposed project. In addition, the DBI may require additional site-specific soils report(s) as needed. Implementation of the recommendations in the geotechnical report, in combination with the requirement for a geotechnical report and the review of the building permit application pursuant to the DBI's implementation of the Building Code would minimize the risk of loss, injury, or death due to seismic or other geologic hazards.

For these reasons, the proposed project would not result in significant impacts related to geology and soils beyond those identified in the Western SoMa PEIR, and no mitigation measures are necessary.

⁴⁴ Gruen, H. Allen, Geotechnical Investigation: Planned Development at 1245 Folsom Street, San Francisco, California, August 10, 2017.

Тор	ics:	Significant Impact Peculiar to Project or Project Site	Significant Impact not Identified in PEIR	Significant Impact due to Substantial New Information	No Significant Impact not Previously Identified in PEIR
14.	HYDROLOGY AND WATER QUALITY—Would the project:				
a)	Violate any water quality standards or waste discharge requirements?				\boxtimes
b)	Substantially deplete groundwater supplies or interfere substantially with groundwater recharge such that there would be a net deficit in aquifer volume or a lowering of the local groundwater table level (e.g., the production rate of pre-existing nearby wells would drop to a level which would not support existing land uses or planned uses for which permits have been granted)?				
c)	Substantially alter the existing drainage pattern of the site or area, including through the alteration of the course of a stream or river, in a manner that would result in substantial erosion or siltation on- or off-site?				
d)	Substantially alter the existing drainage pattern of the site or area, including through the alteration of the course of a stream or river, or substantially increase the rate or amount of surface runoff in a manner that would result in flooding on- or off- site?				\boxtimes
e)	Create or contribute runoff water which would exceed the capacity of existing or planned stormwater drainage systems or provide substantial additional sources of polluted runoff?				
f)	Otherwise substantially degrade water quality?				\boxtimes
g)	Place housing within a 100-year flood hazard area as mapped on a federal Flood Hazard Boundary or Flood Insurance Rate Map or other authoritative flood hazard delineation map?				
h)	Place within a 100-year flood hazard area structures that would impede or redirect flood flows?				
i)	Expose people or structures to a significant risk of loss, injury or death involving flooding, including flooding as a result of the failure of a levee or dam?				\boxtimes
j)	Expose people or structures to a significant risk of loss, injury or death involving inundation by seiche, tsunami, or mudflow?				\boxtimes

The Western SoMa PEIR determined that the anticipated increase in population as a result of Plan implementation would not result in a significant impact related to hydrology and water quality, including the combined sewer system and the potential for combined sewer outflows. No mitigation measures were identified in the PEIR.

The existing building covers the entire project site. The proposed project would include about 1,600 square feet of landscaped courtyards between the two new buildings. As a result, the proposed project

would decrease the amount of impervious surface area on the project site and thereby decrease the amount of runoff and drainage from the project site. In accordance with the Stormwater Management Ordinance (Ordinance No. 83-10, effective May 22, 2010), the proposed project is subject to and would comply with the Stormwater Design Guidelines, incorporating Low Impact Design approaches and stormwater management systems into the project. Therefore, the proposed project would not adversely affect runoff and drainage.

For these reasons, the proposed project would not result in any significant impacts related to hydrology and water quality beyond those identified in the Western SoMa PEIR.

Тор	ics:	Significant Impact Peculiar to Project or Project Site	Significant Impact not Identified in PEIR	Significant Impact due to Substantial New Information	No Significant Impact not Previously Identified in PEIR
15.	HAZARDS AND HAZARDOUS MATERIALS—Would the project:				
a)	Create a significant hazard to the public or the environment through the routine transport, use, or disposal of hazardous materials?				
b)	Create a significant hazard to the public or the environment through reasonably foreseeable upset and accident conditions involving the release of hazardous materials into the environment?				\boxtimes
c)	Emit hazardous emissions or handle hazardous or acutely hazardous materials, substances, or waste within one-quarter mile of an existing or proposed school?				\boxtimes
d)	Be located on a site which is included on a list of hazardous materials sites compiled pursuant to Government Code Section 65962.5 and, as a result, would it create a significant hazard to the public or the environment?				
e)	For a project located within an airport land use plan or, where such a plan has not been adopted, within two miles of a public airport or public use airport, would the project result in a safety hazard for people residing or working in the project area?				
f)	For a project within the vicinity of a private airstrip, would the project result in a safety hazard for people residing or working in the project area?				\boxtimes
g)	Impair implementation of or physically interfere with an adopted emergency response plan or emergency evacuation plan?				
h)	Expose people or structures to a significant risk of loss, injury, or death involving fires?				\boxtimes

The Western SoMa PEIR identified less-than-significant impacts related to the routine transport, use, or disposal of hazardous material; the potential for the implementation of the Western SoMa Community

Plan or subsequent development projects within the Plan Area to interfere with an adopted emergency response plan; and the potential for subsequent development projects within the Plan Area to expose people or structures to a significant risk with respect to fires.

Hazardous Building Materials

The proposed project would involve demolition of the existing two-story commercial building on the project site, which was built in 1945. Because this structure was built prior to 1970, hazardous building materials such as polychlorinated biphenyls (PCBs), mercury, asbestos and lead-based paint are likely to be present in this structure. Demolishing the existing structure could expose workers or the community to hazardous building materials. Therefore, PEIR Mitigation Measure M-HZ-2: Hazardous Building Materials Abatement is applicable to the proposed project. PEIR Mitigation Measure M-HZ-2 requires any equipment containing PCBs or mercury, such as fluorescent light ballasts and fluorescent light tube fixtures, to be removed and properly disposed of in accordance with applicable federal, state, and local laws prior to the start of demolition and/or renovation of an existing structure. Implementation of this mitigation measure would reduce potential impacts related to hazardous building materials to less-than-significant levels. PEIR Mitigation Measure M-HZ-2 is identified as Project Mitigation Measure 8 in the Mitigation Measures section below.

For these reasons, the proposed project would not result in significant impacts related to hazardous building materials beyond those identified in the Western SoMa PEIR.

Handling of Potentially Contaminated Soils

The Western SoMa PEIR identified potentially significant impacts related to exposing the public or the environment to unacceptable levels of hazardous materials as a result of subsequent development projects within the Plan Area. The PEIR determined that Mitigation Measure M-HZ-3: Site Assessment and Corrective Action, would reduce these impacts to less-than-significant levels.

Subsequently, the San Francisco Board of Supervisors amended Health Code Article 22A (also known as the Maher Ordinance), which is administered and overseen by the Department of Public Health (DPH). Amendments to the Maher Ordinance became effective August 24, 2013 and require that sponsors for projects that disturb more than 50 cubic yards of soil retain the services of a qualified professional to prepare a *phase I environmental site assessment* (phase I ESA) that meets the requirements of Health Code Section 22.A.6. The phase I ESA would determine the potential for site contamination and level of exposure risk associated with the proposed project. Based on that information, the project sponsor may be required to conduct soil and/or groundwater sampling and analysis. Where such analysis reveals the presence of hazardous substances in excess of state or federal standards, the project sponsor is required to submit a *site mitigation plan* (SMP) to the DPH or other appropriate state or federal agencies and to remediate any site contamination in accordance with an approved SMP prior to the issuance of any building permit.

PEIR Mitigation Measure M-HZ-3, related to contaminated soil and groundwater, is therefore superseded by the Maher Ordinance and is not applicable to the proposed project.

The project site is located in a Maher Area, which indicates that it is known or suspected to contain contaminated soil and/or groundwater. The proposed project would require excavation to a maximum depth of 20 feet below grade and disturb 6,111 cubic yards of soil. In compliance with the Maher

Ordinance, the project sponsor has submitted a Maher Ordinance Application, geotechnical investigation report, phase I ESA and phase II soil characterization report to the DPH and Planning Department. 45,46,47,48 DPH has reviewed the application and supporting documentation and concurs with the conclusions and recommendations outlined in the phase II soil characterization report and finds the proposed project to be in compliance with San Francisco Health Code, Article 22A. In accordance with these recommendations, the project sponsor must prepare and submit a Soil Management Plan to DPH.⁴⁹ The project sponsor would be required to comply.

Pursuant to compliance with the Maher Ordinance, the proposed project would not result in significant impacts related to hazardous soil and/or groundwater beyond those identified in the Western SoMa PEIR.

As discussed above, the proposed project would be required to implement Project Mitigation Measure 8 and comply with all applicable federal, state, and local regulations, including the Maher Ordinance. This would ensure that the proposed project would not result in significant impacts related to hazards or hazardous materials beyond those identified in the Western SoMa PEIR.

Тор	ics:	Significant Impact Peculiar to Project or Project Site	Significant Impact not Identified in PEIR	Significant Impact due to Substantial New Information	No Significant Impact not Previously Identified in PEIR
16.	MINERAL AND ENERGY RESOURCES—Would the project:				
a)	Result in the loss of availability of a known mineral resource that would be of value to the region and the residents of the state?				
b)	Result in the loss of availability of a locally important mineral resource recovery site delineated on a local general plan, specific plan or other land use plan?				
c)	Encourage activities which result in the use of large amounts of fuel, water, or energy, or use these in a wasteful manner?				\boxtimes

The Western SoMa PEIR determined that the Western SoMa Community Plan would facilitate the construction of both new residential and commercial buildings. Development of these uses would not result in the use of large amounts of fuel, water, or energy in a wasteful manner in the context of energy use throughout the City and region. The energy demand for individual buildings would be typical for such projects and would meet, or exceed, current state and local codes and standards concerning energy consumption, including Title 24 of the California Code of Regulations enforced by the Department of Building Inspection. The Plan Area does not include any natural resources routinely extracted, and the

35

⁴⁵ San Francisco Department of Public Health, Maher Ordinance Application: 1245 Folsom Street, San Francisco, August 23, 2017.

⁴⁶ Gruen, H. Allen, Geotechnical Investigation: Planned Development at 1245 Folsom Street, San Francisco, California, August 10, 2017.

⁴⁷ John Carver Consulting, Phase I Environmental Site Assessment at 1245 Folsom Street, San Francisco, August 16, 2017.

⁴⁸ PII Environmental, Phase II Soil Characterization Report: 1245 Folsom Street, San Francisco, California, August 1, 2018.

⁴⁹ Ossai, Joseph, Senior Environmental Health Inspector, San Francisco Department of Public Health-Environmental Health Unit, letter correspondence with Marcus Newbury, 1245 Folsom Street property owner, August 8, 2018.

rezoning does not result in any natural resource extraction programs. Therefore, the Western SoMa PEIR concluded that implementation of the Western SoMa Community Plan would not result in a significant impact on mineral and energy resources. No mitigation measures were identified in the PEIR.

As the proposed project is consistent with the development density established under the Western SoMa Community Plan, there would be no additional impacts on mineral and energy resources beyond those analyzed in the Western SoMa PEIR.

Тор	ics:	Significant Impact Peculiar to Project or Project Site	Significant Impact not Identified in PEIR	Significant Impact due to Substantial New Information	No Significant Impact not Previously Identified in PEIR
17.	AGRICULTURE AND FOREST RESOURCES:—Would the project:				
a)	Convert Prime Farmland, Unique Farmland, or Farmland of Statewide Importance, as shown on the maps prepared pursuant to the Farmland Mapping and Monitoring Program of the California Resources Agency, to non-agricultural use?				
b)	Conflict with existing zoning for agricultural use, or a Williamson Act contract?				\boxtimes
c)	Conflict with existing zoning for, or cause rezoning of, forest land (as defined in Public Resources Code Section 12220(g)) or timberland (as defined by Public Resources Code Section 4526)?				
d)	Result in the loss of forest land or conversion of forest land to non-forest use?				\boxtimes
e)	Involve other changes in the existing environment which, due to their location or nature, could result in conversion of Farmland to non-agricultural use or forest land to non-forest use?				

The Western SoMa PEIR determined that no agriculture or forest resources exist in the Plan Area; therefore the Western SoMa Community Plan would have no effect on agriculture and forest resources. No mitigation measures were identified in the PEIR.

The proposed project is located on a developed site located within an urban area of San Francisco. Therefore, the proposed project would have no impact on agriculture and forest resources, which is consistent with the conclusions of the Western SoMa PEIR.

MITIGATION MEASURES

Project Mitigation Measure 1 – Protect Historical Resources from Adjacent Construction Activities (Implementing Western SoMa PEIR Mitigation Measure M-CP-7a)

The project sponsor shall consult with Planning Department environmental planning/preservation staff to determine whether adjacent or nearby buildings constitute historical resources that could be adversely affected by construction-generated vibration. For purposes of this measure, nearby historic buildings shall include those within 100 feet of a construction site if pile driving would be used; otherwise, it shall include historic buildings within 25 feet if heavy equipment would be used. (No measures need be applied if no heavy equipment would be employed.) If one or more historical resources is identified that could be adversely affected, the project sponsor shall incorporate into construction specifications for the proposed project a requirement that the construction contractor(s) use all feasible means to avoid damage to adjacent and nearby historic buildings. Such methods may include maintaining a safe distance between the construction site and the historic buildings (as identified by the Planning Department preservation staff), using construction techniques that reduce vibration, appropriate excavation shoring methods to prevent movement of adjacent structures, and providing adequate security to minimize risks of vandalism and fire.

Project Mitigation Measure 2 – Construction Monitoring Program for Historical Resources (Implementing Western SoMa PEIR Mitigation Measure M-CP-7b)

For those historical resources identified in Mitigation Measure M-CP-7a, and where heavy equipment would be used, the project sponsor shall undertake a monitoring program to minimize damage to adjacent historic buildings and to ensure that any such damage is documented and repaired. The monitoring program, which shall apply within 100 feet where pile driving would be used and within 25 feet otherwise, shall include the following components. Prior to the start of any ground-disturbing activity, the project sponsor shall engage a historic architect or qualified historic preservation professional to undertake a pre-construction survey of historical resource(s) identified by the San Francisco Planning Department within 125 feet of planned construction to document and photograph the buildings' existing conditions. Based on the construction and condition of the resource(s), the consultant shall also establish a maximum vibration level that shall not be exceeded at each building, based on existing condition, character-defining features, soils conditions, and anticipated construction practices (a common standard is 0.2 inch per second, peak particle velocity). To ensure that vibration levels do not exceed the established standard, the project sponsor shall monitor vibration levels at each structure and shall prohibit vibratory construction activities that generate vibration levels in excess of the standard.

Should vibration levels be observed in excess of the standard, construction shall be halted and alternative construction techniques put in practice, to the extent feasible. (For example, pre-drilled piles could be substituted for driven piles, if feasible based on soils conditions; smaller, lighter equipment might be able to be used in some cases.) The consultant shall conduct regular periodic inspections of each building during ground-disturbing activity on the project site. Should damage to either building occur, the building(s) shall be remediated to its pre-construction condition at the conclusion of ground-disturbing activity on the site.

Project Mitigation Measure 3 – Procedures for Archeological Testing (Implementing Western SoMa PEIR Mitigation Measure M-CP-4b)

Based on a reasonable presumption that archeological resources may be present within the project site, the following measures shall be undertaken to avoid any potentially significant adverse effect from the proposed project on buried or submerged historical resources. The project sponsor shall retain the services of an archaeological consultant from the rotational Department Qualified Archaeological Consultants List (QACL) maintained by the Planning Department archaeologist. The project sponsor shall contact the Department archeologist to obtain the names and contact information for the next three archeological consultants on the QACL. The archeological consultant shall undertake an archeological testing program as specified herein. In addition, the consultant shall be available to conduct an archeological monitoring and/or data recovery program if required pursuant to this measure. The archeological consultant's work shall be conducted in accordance with this measure at the direction of the Environmental Review Officer (ERO). All plans and reports prepared by the consultant as specified herein shall be submitted first and directly to the ERO for review and comment, and shall be considered draft reports subject to revision until final approval by the ERO. Archeological monitoring and/or data recovery programs required by this measure could suspend construction of the project for up to a maximum of four weeks. At the direction of the ERO, the suspension of construction can be extended beyond four weeks only if such a suspension is the only feasible means to reduce to a less than significant level potential effects on a significant archeological resource as defined in CEQA Guidelines Sect. 15064.5 (a) and (c).

Consultation with Descendant Communities. On discovery of an archeological site⁵⁰ associated with descendant Native Americans, the Overseas Chinese, or other potentially interested descendant group an appropriate representative⁵¹ of the descendant group and the ERO shall be contacted. The representative of the descendant group shall be given the opportunity to monitor archeological field investigations of the site and to offer recommendations to the ERO regarding appropriate archeological treatment of the site, of recovered data from the site, and, if applicable, any interpretative treatment of the associated archeological site. A copy of the Final Archaeological Resources Report shall be provided to the representative of the descendant group.

Archeological Testing Program. The archeological consultant shall prepare and submit to the ERO for review and approval an archeological testing plan (ATP). The archeological testing program shall be conducted in accordance with the approved ATP. The ATP shall identify the property types of the expected archeological resource(s) that potentially could be adversely affected by the proposed project, the testing method to be used, and the locations recommended for testing. The purpose of the archeological testing program will be to determine to the extent possible the presence or absence of archeological resources and to identify and to evaluate whether any archeological resource encountered on the site constitutes an historical resource under CEQA.

_

⁵⁰ By the term "archeological site" is intended here to minimally include any archeological deposit, feature, burial, or evidence of burial.

⁵¹ An "appropriate representative" of the descendant group is here defined to mean, in the case of Native Americans, any individual listed in the current Native American Contact List for the City and County of San Francisco maintained by the California Native American Heritage Commission and in the case of the Overseas Chinese, the Chinese Historical Society of America. An appropriate representative of other descendant groups should be determined in consultation with the Department archeologist.

At the completion of the archeological testing program, the archeological consultant shall submit a written report of the findings to the ERO. If based on the archeological testing program the archeological consultant finds that significant archeological resources may be present, the ERO in consultation with the archeological consultant shall determine if additional measures are warranted. Additional measures that may be undertaken include additional archeological testing, archeological monitoring, and/or an archeological data recovery program. No archeological data recovery shall be undertaken without the prior approval of the ERO or the Planning Department archeologist. If the ERO determines that a significant archeological resource is present and that the resource could be adversely affected by the proposed project, at the discretion of the project sponsor either:

- A) The proposed project shall be re-designed so as to avoid any adverse effect on the significant archeological resource; or
- B) A data recovery program shall be implemented, unless the ERO determines that the archeological resource is of greater interpretive than research significance and that interpretive use of the resource is feasible.

Archeological Monitoring Program. If the ERO in consultation with the archeological consultant determines that an archeological monitoring program shall be implemented the archeological monitoring program shall minimally include the following provisions:

- The archeological consultant, project sponsor, and ERO shall meet and consult on the scope of the AMP reasonably prior to any project-related soils disturbing activities commencing. The ERO in consultation with the archeological consultant shall determine what project activities shall be archeologically monitored. In most cases, any soils- disturbing activities, such as demolition, foundation removal, excavation, grading, utilities installation, foundation work, driving of piles (foundation, shoring, etc.), site remediation, etc., shall require archeological monitoring because of the risk these activities pose to potential archaeological resources and to their depositional context;
- The archeological consultant shall advise all project contractors to be on the alert for evidence of the presence of the expected resource(s), of how to identify the evidence of the expected resource(s), and of the appropriate protocol in the event of apparent discovery of an archeological resource;
- The archeological monitor(s) shall be present on the project site according to a schedule agreed upon by the archeological consultant and the ERO until the ERO has, in consultation with project archeological consultant, determined that project construction activities could have no effects on significant archeological deposits;
- The archeological monitor shall record and be authorized to collect soil samples and artifactual/ecofactual material as warranted for analysis;
- If an intact archeological deposit is encountered, all soils-disturbing activities in the vicinity of the deposit shall cease. The archeological monitor shall be empowered to temporarily redirect demolition/excavation/pile driving/construction activities and equipment until the deposit is

SAN FRANCISCO PLANNING DEPARTMENT evaluated. If in the case of pile driving or deep foundation activities (foundation, shoring, etc.), the archeological monitor has cause to believe that the pile driving or deep foundation activities may affect an archeological resource, the pile driving or deep foundation activities shall be terminated until an appropriate evaluation of the resource has been made in consultation with the ERO. The archeological consultant shall immediately notify the ERO of the encountered archeological deposit. The archeological consultant shall make a reasonable effort to assess the identity, integrity, and significance of the encountered archeological deposit, and present the findings of this assessment to the ERO.

Whether or not significant archeological resources are encountered, the archeological consultant shall submit a written report of the findings of the monitoring program to the ERO.

Archeological Data Recovery Program. The archeological data recovery program shall be conducted in accord with an archeological data recovery plan (ADRP). The archeological consultant, project sponsor, and ERO shall meet and consult on the scope of the ADRP prior to preparation of a draft ADRP. The archeological consultant shall submit a draft ADRP to the ERO. The ADRP shall identify how the proposed data recovery program will preserve the significant information the archeological resource is expected to contain. That is, the ADRP will identify what scientific/historical research questions are applicable to the expected resource, what data classes the resource is expected to possess, and how the expected data classes would address the applicable research questions. Data recovery, in general, should be limited to the portions of the historical property that could be adversely affected by the proposed project. Destructive data recovery methods shall not be applied to portions of the archeological resources if nondestructive methods are practical.

The scope of the ADRP shall include the following elements:

- *Field Methods and Procedures.* Descriptions of proposed field strategies, procedures, and operations.
- Cataloguing and Laboratory Analysis. Description of selected cataloguing system and artifact analysis procedures.
- Discard and Deaccession Policy. Description of and rationale for field and post-field discard and deaccession policies.
- *Interpretive Program*. Consideration of an on-site/off-site public interpretive program during the course of the archeological data recovery program.
- *Security Measures*. Recommended security measures to protect the archeological resource from vandalism, looting, and non-intentionally damaging activities.
- Final Report. Description of proposed report format and distribution of results.
- Curation. Description of the procedures and recommendations for the curation of any recovered
 data having potential research value, identification of appropriate curation facilities, and a
 summary of the accession policies of the curation facilities.

SAN FRANCISCO PLANNING DEPARTMENT Human Remains, Associated or Unassociated Funerary Objects. The treatment of human remains and of associated or unassociated funerary objects discovered during any soils disturbing activity shall comply with applicable State and Federal Laws, including immediate notification of the Office of the Chief Medical Examiner of the City and County of San Francisco and in the event of the Medical Examiner's determination that the human remains are Native American remains, notification of the California State Native American Heritage Commission (NAHC) who shall appoint a Most Likely Descendant (MLD) (Pub. Res. Code Sec. 5097.98). The ERO shall also be immediately notified upon discovery of human remains. The archeological consultant, project sponsor, ERO, and MLD shall have up to but not beyond six days after the discovery to make all reasonable efforts to develop an agreement for the treatment of human remains and associated or unassociated funerary objects with appropriate dignity (CEQA Guidelines. Sec. 15064.5(d)). The agreement should take into consideration the appropriate excavation, removal, recordation, analysis, curation, possession, and final disposition of the human remains and associated or unassociated funerary objects. Nothing in existing State regulations or in this mitigation measure compels the project sponsor and the ERO to accept recommendations of an MLD. The archeological consultant shall retain possession of any Native American human remains and associated or unassociated burial objects until completion of any scientific analyses of the human remains or objects as specified in the treatment agreement if such as agreement has been made or, otherwise, as determined by the archeological consultant and the ERO. If no agreement is reached State regulations shall be followed including the reburial of the human remains and associated burial objects with appropriate dignity on the property in a location not subject to further subsurface disturbance (Pub. Res. Code Sec. 5097.98).

Final Archeological Resources Report. The archeological consultant shall submit a Draft Final Archeological Resources Report (FARR) to the ERO that evaluates the historical significance of any discovered archeological resource and describes the archeological and historical research methods employed in the archeological testing/monitoring/data recovery program(s) undertaken. Information that may put at risk any archeological resource shall be provided in a separate removable insert within the final report.

Once approved by the ERO, copies of the FARR shall be distributed as follows: California Archaeological Site Survey Northwest Information Center (NWIC) shall receive one (1) copy and the ERO shall receive a copy of the transmittal of the FARR to the NWIC. The Environmental Planning division of the Planning Department shall receive one bound, one unbound and one unlocked, searchable PDF copy on CD of the FARR along with copies of any formal site recordation forms (CA DPR 523 series) and/or documentation for nomination to the National Register of Historic Places/California Register of Historical Resources. In instances of high public interest in or the high interpretive value of the resource, the ERO may require a different final report content, format, and distribution than that presented above.

Project Mitigation Measure 4 – General Construction Noise Control Measures (Implementing Western SoMa PEIR Mitigation Measure M-NO-2a)

To ensure that project noise from construction activities is minimized to the maximum extent feasible, the project sponsor shall undertake the following:

The project sponsor shall require the general contractor to ensure that equipment and trucks used
for project construction use the best available noise control techniques (e.g., improved mufflers,
equipment redesign, use of intake silencers, ducts, engine enclosures and acoustically attenuating
shields or shrouds, wherever feasible).

- The project sponsor shall require the general contractor to locate stationary noise sources (such as compressors) as far from adjacent or nearby sensitive receptors as possible, to muffle such noise sources, and to construct barriers around such sources and/or the construction site, which could reduce construction noise by as much as 5 dBA. To further reduce noise, the contractor shall locate stationary equipment in pit areas or excavated areas, if feasible.
- The project sponsor shall require the general contractor to use impact tools (e.g., jackhammers, pavement breakers, and rock drills) that are hydraulically or electrically powered wherever possible to avoid noise associated with compressed air exhaust from pneumatically powered tools. Where use of pneumatic tools is unavoidable, an exhaust muffler on the compressed air exhaust shall be used, along with external noise jackets on the tools, which could reduce noise levels by as much as 10 dBA.
- The project sponsor shall include noise control requirements in specifications provided to
 construction contractors. Such requirements could include, but not be limited to: performing all
 work in a manner that minimizes noise to the extent feasible; undertaking the most noisy
 activities during times of least disturbance to surrounding residents and occupants, as feasible;
 and selecting haul routes that avoid residential buildings inasmuch as such routes are otherwise
 feasible.
- Prior to the issuance of each building permit, along with the submission of construction documents, the project sponsor shall submit to the San Francisco Planning Department and Department of Building Inspection (DBI) a list of measures to respond to and track complaints pertaining to construction noise. These measures shall include: (1) a procedure and phone numbers for notifying DBI, the Department of Public Health, and the Police Department (during regular construction hours and off-hours); (2) a sign posted on-site describing noise complaint procedures and a complaint hotline number that shall be answered at all times during construction; (3) designation of an on-site construction complaint and enforcement manager for the project; and (4) notification of neighboring residents and non-residential building managers within 300 feet of the project construction area at least 30 days in advance of extreme noise-generating activities (defined as activities generating noise levels of 90 dBA or greater) about the estimated duration of the activity.

Project Mitigation Measure 5 – Construction Emissions Minimization Plan for Health Risks and Hazards (Implementing Western SoMa PEIR Mitigation Measure M-AQ-7)

The project sponsor or the project sponsor's Contractor shall comply with the following:

A. Engine Requirements.

- 1. All off-road equipment greater than 25 hp and operating for more than 20 total hours over the entire duration of construction activities shall have engines that meet or exceed either U.S. Environmental Protection Agency (USEPA) or California Air Resources Board (ARB) Tier 2 off-road emission standards, and have been retrofitted with an ARB Level 3 Verified Diesel Emissions Control Strategy. Equipment with engines meeting Tier 4 Interim or Tier 4 Final off-road emission standards automatically meet this requirement.
- 2. Where access to alternative sources of power are available, portable diesel engines shall be prohibited.

- 3. Diesel engines, whether for off-road or on-road equipment, shall not be left idling for more than two minutes, at any location, except as provided in exceptions to the applicable state regulations regarding idling for off-road and on-road equipment (e.g., traffic conditions, safe operating conditions). The Contractor shall post legible and visible signs in English, Spanish, and Chinese, in designated queuing areas and at the construction site to remind operators of the two-minute idling limit.
- 4. The Contractor shall instruct construction workers and equipment operators on the maintenance and tuning of construction equipment, and require that such workers and operators properly maintain and tune equipment in accordance with manufacturer specifications.

B. Waivers.

- 1. The Planning Department's Environmental Review Officer (ERO) or designee may waive the alternative source of power requirement of Subsection (A)(2) if an alternative source of power is limited or infeasible at the project site. If the ERO grants the waiver, the Contractor must submit documentation that the equipment used for on-site power generation meets the requirements of Subsection (A)(1).
- 2. The ERO may waive the equipment requirements of Subsection (A)(1) if: a particular piece of off-road equipment with an ARB Level 3 VDECS is technically not feasible; the equipment would not produce desired emissions reduction due to expected operating modes; installation of the equipment would create a safety hazard or impaired visibility for the operator; or, there is a compelling emergency need to use off-road equipment that is not retrofitted with an ARB Level 3 VDECS. If the ERO grants the waiver, the Contractor must use the next cleanest piece of off-road equipment, according to the table below.

Table - Off-Road Equipment Compliance Step-down Schedule

Compliance	Engine Emission	Emissions Control
Alternative	Standard	
1	Tier 2	ARB Level 2 VDECS
2	Tier 2	ARB Level 1 VDECS
3	Tier 2	Alternative Fuel*

How to use the table: If the ERO determines that the equipment requirements cannot be met, then the project sponsor would need to meet Compliance Alternative 1. If the ERO determines that the Contractor cannot supply off road equipment meeting Compliance Alternative 1, then the Contractor must meet Compliance Alternative 2. If the ERO determines that the Contractor cannot supply off-road equipment meeting Compliance Alternative 2, then the Contractor must meet Compliance Alternative 3. Alternative fuels are not a VDECS.

C. Construction Emissions Minimization Plan. Before starting on-site construction activities, the Contractor shall submit a Construction Emissions Minimization Plan (Plan) to the ERO for review and approval. The Plan shall state, in reasonable

detail, how the Contractor will meet the requirements of Section A.

- 1. The Plan shall include estimates of the construction timeline by phase, with a description of each piece of off-road equipment required for every construction phase. The description may include, but is not limited to: equipment type, equipment manufacturer, equipment identification number, engine model year, engine certification (Tier rating), horsepower, engine serial number, and expected fuel usage and hours of operation. For VDECS installed, the description may include: technology type, serial number, make, model, manufacturer, ARB verification number level, and installation date and hour meter reading on installation date. For off-road equipment using alternative fuels, the description shall also specify the type of alternative fuel being used.
- 2. The ERO shall ensure that all applicable requirements of the Plan have been incorporated into the contract specifications. The Plan shall include a certification statement that the Contractor agrees to comply fully with the Plan.
- 3. The Contractor shall make the Plan available to the public for review on-site during working hours. The Contractor shall post at the construction site a legible and visible sign summarizing the Plan. The sign shall also state that the public may ask to inspect the Plan for the project at any time during working hours and shall explain how to request to inspect the Plan. The Contractor shall post at least one copy of the sign in a visible location on each side of the construction site facing a public right-of-way.
- D. *Monitoring*. After start of construction activities, the Contractor shall submit quarterly reports to the ERO documenting compliance with the Plan. After completion of construction activities and prior to receiving a final certificate of occupancy, the project sponsor shall submit to the ERO a final report summarizing construction activities, including the start and end dates and duration of each construction phase, and the specific information required in the Plan.

Project Mitigation Measure 6 – Pre-Construction Special-Status Bird Surveys (Implementing Western SoMa PEIR Mitigation Measure M-BI-1a)

Conditions of approval for building permits issued for construction within the Plan Area or on the Adjacent Parcels shall include a requirement for pre-construction special-status bird surveys when trees would be removed or buildings demolished as part of an individual project. Pre-construction special-status bird surveys shall be conducted by a qualified biologist between February 1 and August 15 if tree removal or building demolition is scheduled to take place during that period. If bird species protected under the Migratory Bird Treaty Act or the California Fish and Game Code are found to be nesting in or near any work area, an appropriate no-work buffer zone (e.g., 100 feet for songbirds) shall be designated by the biologist. Depending on the species involved, input from the California Department of Fish and Game (CDFG) and/or United States Fish and Wildlife Service (USFWS) may be warranted. As recommended by the biologist, no activities shall be conducted within the no-work buffer zone that could disrupt bird breeding. Outside of the breeding season (August 16 – January 31), or after young birds have fledged, as determined by the biologist, work activities may proceed. Special-status birds that establish nests during the construction period are considered habituated to such activity and no buffer

SAN FRANCISCO
PLANNING DEPARTMENT
44

shall be required, except as needed to avoid direct destruction of the nest, which would still be prohibited.

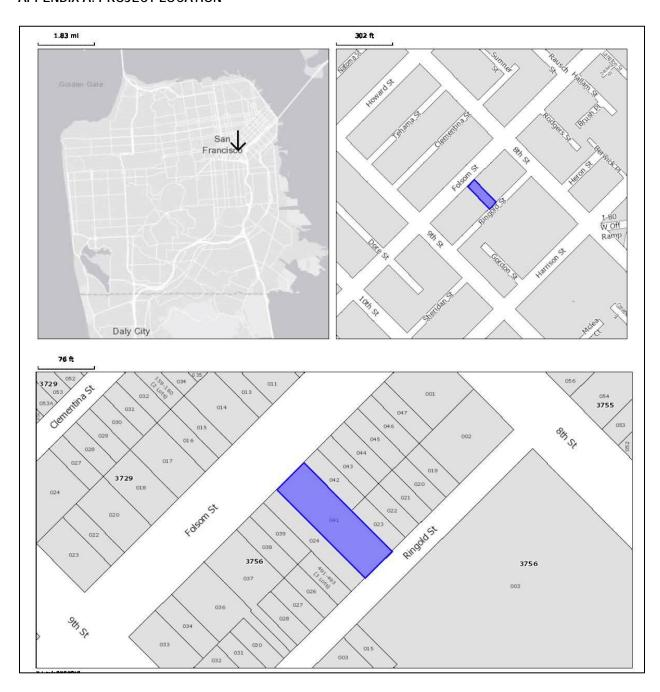
Project Mitigation Measure 7 – Pre-Construction Special-Status Bat Surveys (Implementing Western SoMa PEIR Mitigation Measure M-BI-1b)

Conditions of approval for building permits issued for construction within the Draft Plan Area or on the Adjacent Parcels shall include a requirement for pre-construction special-status bat surveys by a qualified bat biologist when large trees (those with trunks over 12 inches in diameter) are to be removed, or vacant buildings or buildings used seasonally or not occupied, especially in the upper stories, are to be demolished. If active day or night roosts are found, the bat biologist shall take actions to make such roosts unsuitable habitat prior to tree removal or building demolition. A no-disturbance buffer shall be created around active bat roosts being used for maternity or hibernation purposes at a distance to be determined in consultation with the CDFG. Bat roosts initiated during construction are presumed to be unaffected, and no buffer would be necessary.

Project Mitigation Measure 8 – Hazardous Building Materials Abatement (Implementing Western SoMa PEIR Mitigation Measure M-HZ-2)

The project sponsor shall ensure that any equipment containing polychlorinated biphenyls (PCBs) or mercury, such as fluorescent light ballasts, are removed and properly disposed of according to applicable federal, state, and local laws prior to the start of renovation, and that any fluorescent light tube fixtures, which could contain mercury, are similarly removed intact and properly disposed of. Any other hazardous materials identified, either before or during work, shall be abated according to applicable federal, state, and local laws.

APPENDIX A: PROJECT LOCATION



APPENDIX B: PROJECT PLANS

Sheet A1.0: Existing Site Plan

Sheet A1.1: Proposed Site Plan

Sheet A1.2: Proposed Basement & First Floor Plans

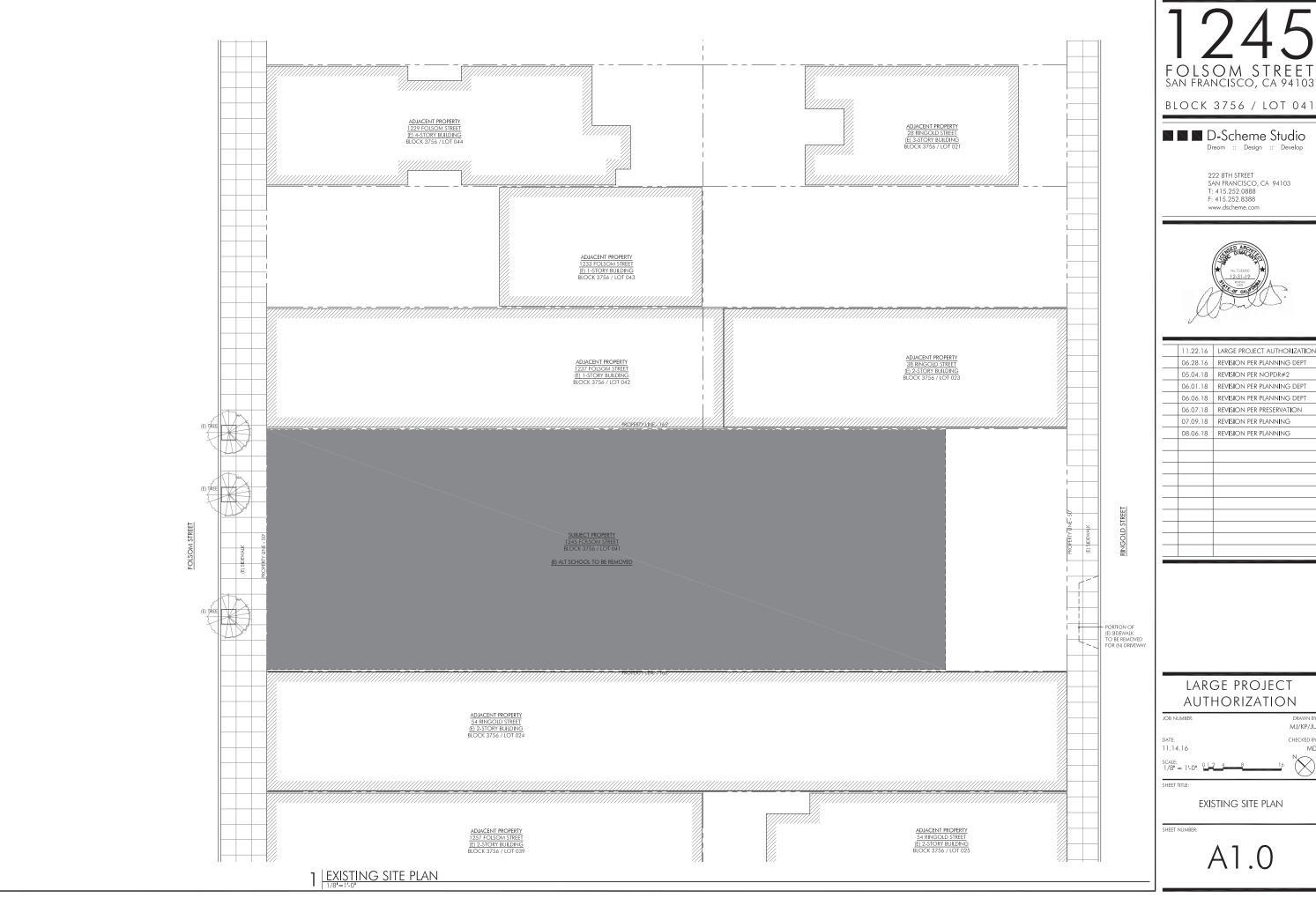
Sheet A1.3: Proposed Second & Third Floor Plans

Sheet A1.4: Proposed Fourth & Fifth Floor Plans

Sheet A1.5: Proposed Sixth & Roof Floor Plans

Sheet A2.0: Proposed Elevations

Sheet A3.1: Proposed Building Section



■ ■ D-Scheme Studio Dream :: Design :: Develop

222 8TH STREET SAN FRANCISCO, CA 94103 T: 415.252.0888 F: 415.252.8388 www.dscheme.com



	11.22.16	LARGE PROJECT AUTHOR I ZAT
	06.28.16	REVISION PER PLANNING DEP
	05.04.18	REVISION PER NOPDR#2
	06.01.18	REVISION PER PLANNING DEP
	06.06.18	REVISION PER PLANNING DEP
	06.07.18	REVISION PER PRESERVATION
	07.09.18	REVISION PER PLANNING
	08.06.18	REVISION PER PLANNING
_		
_		
_		
_		

LARGE PROJECT AUTHORIZATION

JOB NUMBER:

DRAWN BY: MJ/KP/JU CHECKED BY:

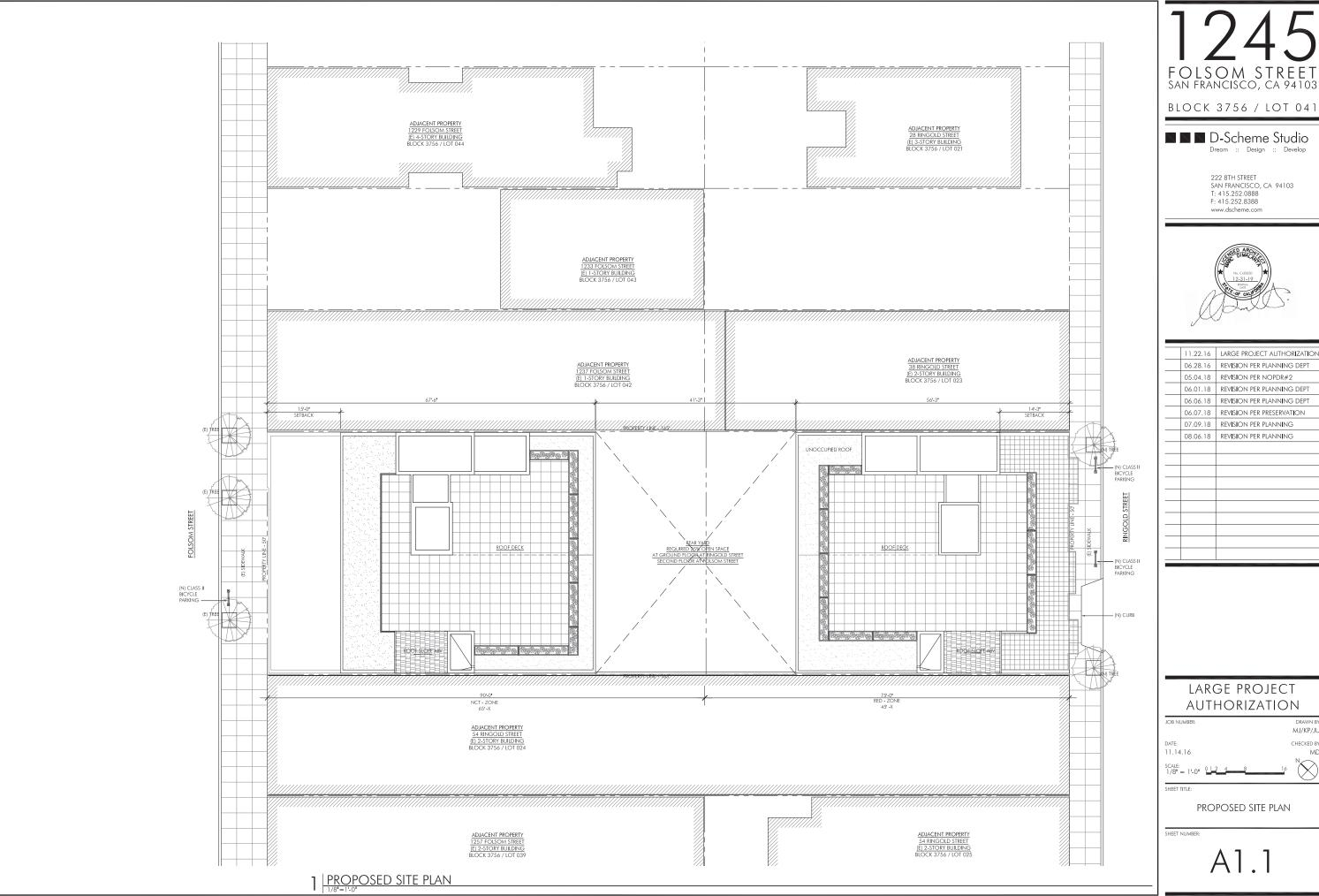
DATE: 11.14.16

SHEET TITLE:

EXISTING SITE PLAN

SHEET NUMBER:

A1.0





222 8TH STREET SAN FRANCISCO, CA 94103 T: 415.252.0888 F: 415.252.8388 www.dscheme.com



=	11.22.16	LARGE PROJECT AUTHORIZATION
	06.28.16	REVISION PER PLANNING DEPT
	05.04.18	REVISION PER NOPDR#2
	06.01.18	REVISION PER PLANNING DEPT
	06.06.18	REVISION PER PLANNING DEPT
	06.07.18	REVISION PER PRESERVATION
	07.09.18	REVISION PER PLANNING
	08.06.18	REVISION PER PLANNING

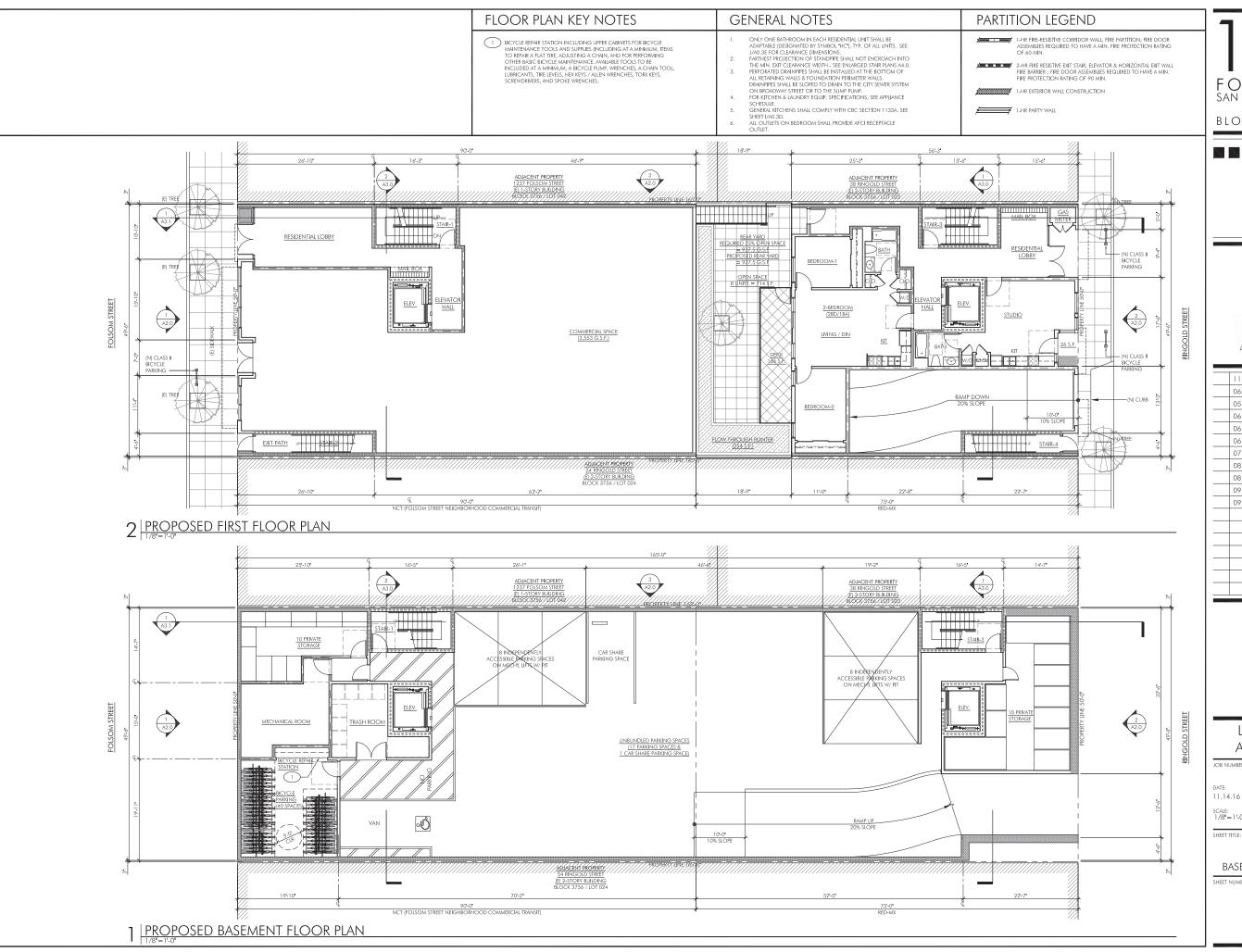
LARGE PROJECT AUTHORIZATION

DATE: 11.14.16

DRAWN BY: MJ/KP/JU

PROPOSED SITE PLAN

SHEET NUMBER:



BLOCK 3756 / LOT 041

■ ■ D-Scheme Studio

Dream :: Design :: Develop

222 8TH STREET SAN FRANCISCO, CA 94103 T: 415.252.0888 F: 415.252.8388 www.dscheme.com



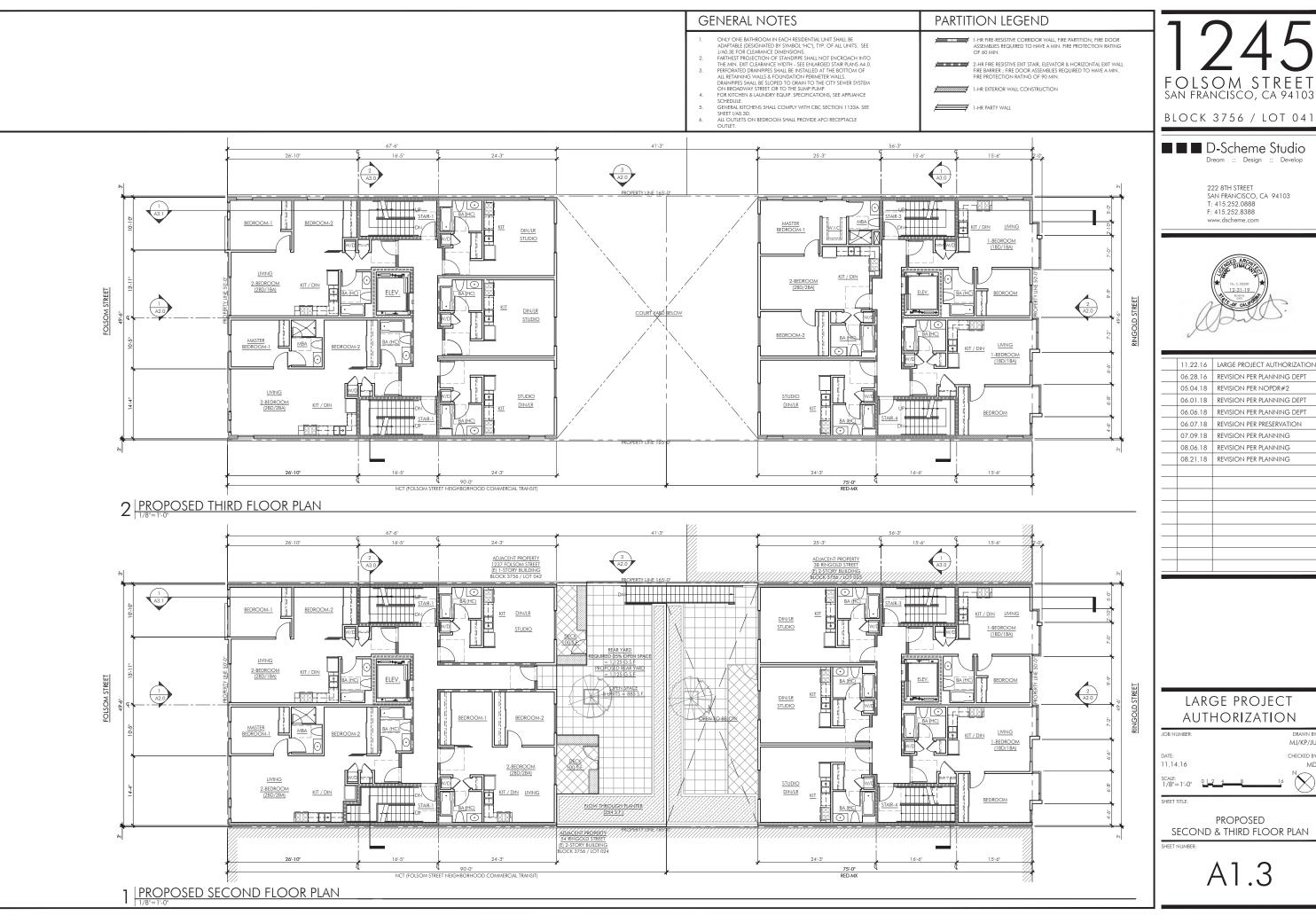
 11.22.16	LARGE PROJECT AUTHORIZATIO
06.28.16	REVISION PER PLANNING DEPT
 05.04.18	REVISION PER NOPDR#2
06.01.18	REVISION PER PLANNING DEPT
06.06.18	REVISION PER PLANNING DEPT
06.07.18	REVISION PER PRESERVATION
07.09.18	REVISION PER PLANNING
08.06.18	REVISION PER PLANNING
08.21.18	REVISION PER PLANNING
09.19.18	REVISION PER PLANNING
09.20.18	REVISION PER PLANNING

LARGE PROJECT AUTHORIZATION

MJ/KP/JU CHECKED BY: 11.14.16 MD

PROPOSED BASEMENT & FIRST FLOOR PLAN

SHEET NUMBER:



■■ D-Scheme Studio Dream :: Design :: Develop

> 222 8TH STREET SAN FRANCISCO, CA 94103 T: 415.252.0888 F: 415.252.8388 www.dscheme.com

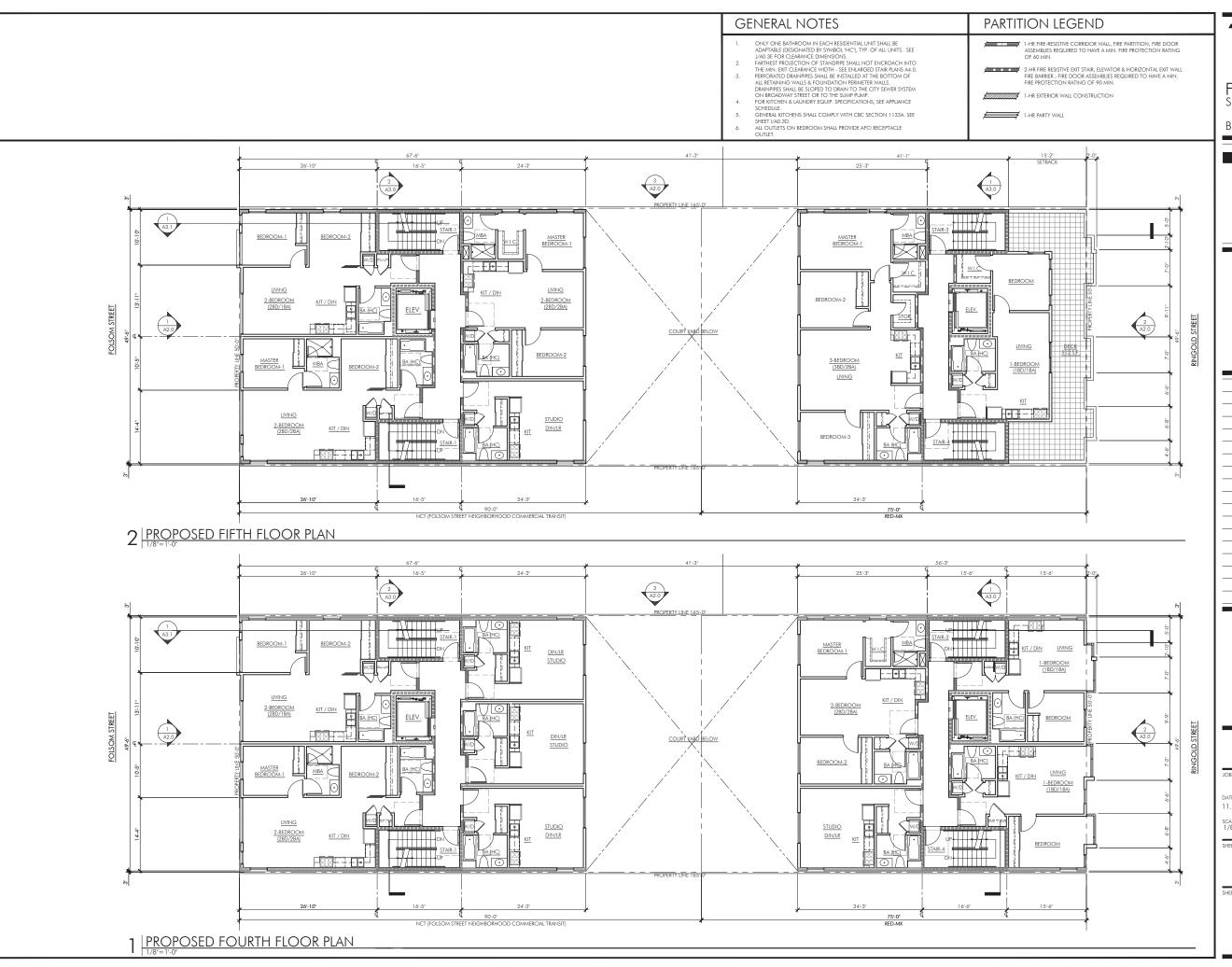


11.22.16 LARGE PROJECT AUTHORIZATION 06.28.16 REVISION PER PLANNING DEPT 05.04.18 REVISION PER NOPDR#2 06.01.18 REVISION PER PLANNING DEPT 06.06.18 REVISION PER PLANNING DEPT 06.07.18 REVISION PER PLANNING 07.09.18 REVISION PER PLANNING 08.06.18 REVISION PER PLANNING 08.21.18 REVISION PER PLANNING			
06.28.16 REVISION PER PLANNING DEPT 05.04.18 REVISION PER NOPDR#2 06.01.18 REVISION PER PLANNING DEPT 06.06.18 REVISION PER PLANNING DEPT 06.07.18 REVISION PER PLANNING 07.09.18 REVISION PER PLANNING 08.06.18 REVISION PER PLANNING		11 22 16	LARGE PROJECT ALITHORIZATION
05.04.18 REVISION PER NOPDR#2 06.01.18 REVISION PER PLANNING DEPT 06.06.18 REVISION PER PLANNING DEPT 06.07.18 REVISION PER PRESERVATION 07.09.18 REVISION PER PLANNING 08.06.18 REVISION PER PLANNING			
06.06.18 REVISION PER PLANNING DEPT 06.07.18 REVISION PER PRESERVATION 07.09.18 REVISION PER PLANNING 08.06.18 REVISION PER PLANNING	-		
06.07.18 REVISION PER PRESERVATION 07.09.18 REVISION PER PLANNING 08.06.18 REVISION PER PLANNING		06.01.18	REVISION PER PLANNING DEPT
07.09.18 REVISION PER PLANNING 08.06.18 REVISION PER PLANNING		06.06.18	REVISION PER PLANNING DEPT
08.06.18 REVISION PER PLANNING		06.07.18	REVISION PER PRESERVATION
		07.09.18	REVISION PER PLANNING
08.21.18 REVISION PER PLANNING		08.06.18	REVISION PER PLANNING
		08.21.18	REVISION PER PLANNING

LARGE PROJECT AUTHORIZATION

MJ/KP/JU CHECKED BY: 11.14.16 MD SHEET TITLE:

PROPOSED SECOND & THIRD FLOOR PLAN



BLOCK 3756 / LOT 041

D-Scheme Studio

222 8TH STREET

222 8TH STREET SAN FRANCISCO, CA 94103 T: 415.252.0888 F: 415.252.8388 www.dscheme.com



 11.22.16	LARGE PROJECT AUTHORIZATIO
06.28.16	revision per planning dept
05.04.18	REVISION PER NOPDR#2
06.01.18	REVISION PER PLANNING DEPT
06.06.18	REVISION PER PLANNING DEPT
06.07.18	REVISION PER PRESERVATION
07.09.18	REVISION PER PLANNING
08.06.18	REVISION PER PLANNING
08.21.18	REVISION PER PLANNING

LARGE PROJECT AUTHORIZATION

DRAWN 61:

MJ/KP/11

DATE:

11.14.16

SCALE:

1/8"=1'-0"

912 4 8 16

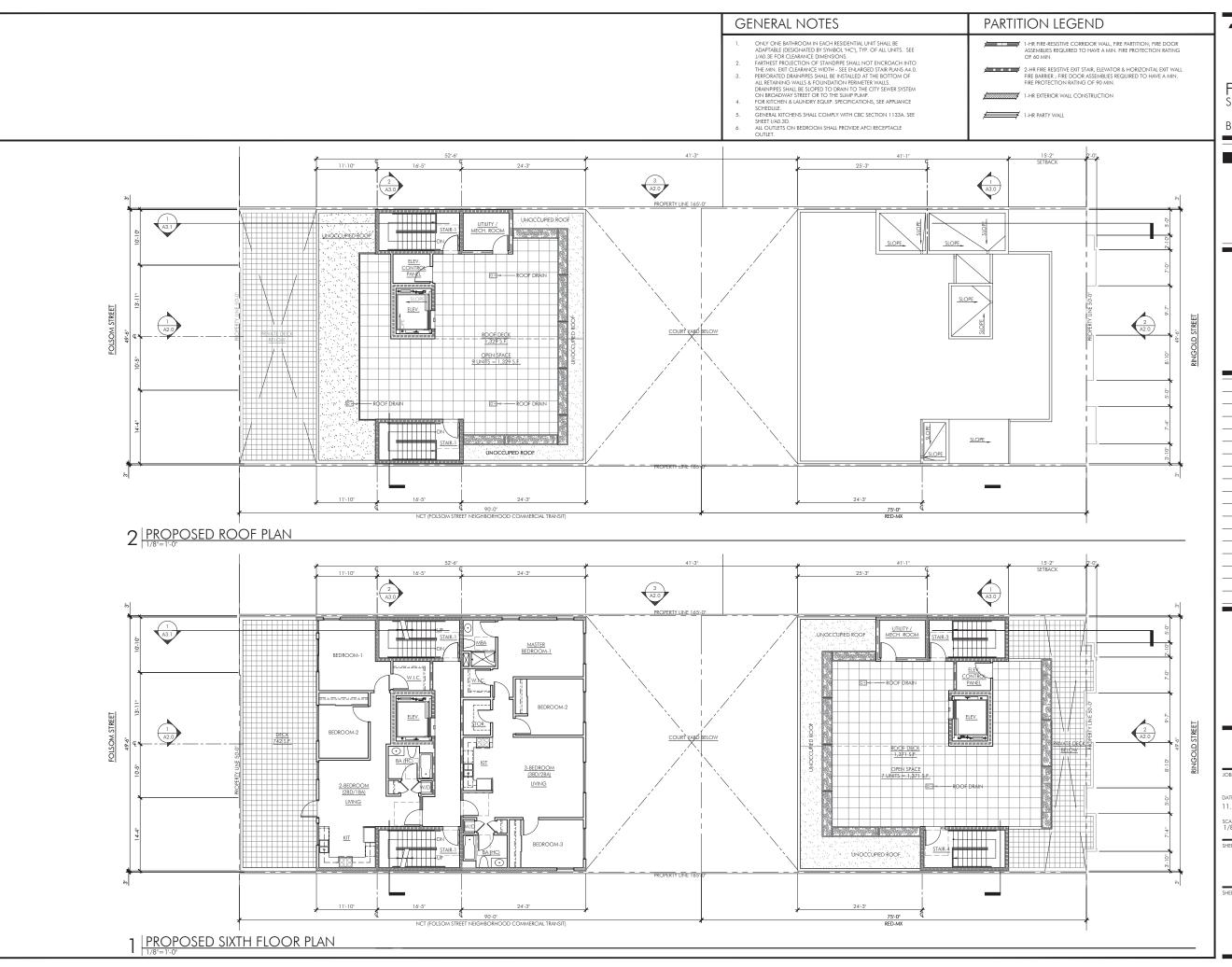
N

SHEET TITLE:

PROPOSED FOURTH & FIFTH FLOOR PLAN

ET NUMBER:

A1.4



BLOCK 3756 / LOT 041

■■ D-Scheme Studio

Dream :: Design :: Develop

222 8TH STREET SAN FRANCISCO, CA 94103 T: 415.252.0888 F: 415.252.8388 www.dscheme.com



11.22.16	LARGE PROJECT AUTHORIZATIO
06.28.16	REVISION PER PLANNING DEPT
05.04.18	REVISION PER NOPDR#2
06.01.18	REVISION PER PLANNING DEPT
06.06.18	REVISION PER PLANNING DEPT
06.07.18	REVISION PER PRESERVATION
07.09.18	REVISION PER PLANNING
08.06.18	REVISION PER PLANNING
08.21.18	REVISION PER PLANNING

LARGE PROJECT AUTHORIZATION

MJ/KP/JU

MD

11.14.16

PROPOSED SIXTH & ROOF FLOOR PLAN



BLOCK 3756 / LOT 041

D-Scheme Studio

222 8TH STREET SAN FRANCISCO, CA 94103 T: 415.252.0888 F: 415.252.8388 www.dscheme.com



11.2	2 16 IA	RGE PROJECT AUTHO	ORIZATION
06.2		/ISION PER PLANNING	
05.0	4.18 RE	/ISION PER NOPDR#	2
06.0	1.18 RE	/ISION PER PLANNIN	G DEPT
06.0	6.18 RE	VISION PER PLANNIN	G DEPT
06.0	7.18 RE	VISION PER PRESERVA	TION
07.0	9.18 RE	/ISION PER PLANNIN	G
08.0	6.18 RE	/ISION PER PLANNIN	G

LARGE PROJECT AUTHORIZATION

JOB NUMBER:

DRAWN BY: MJ/KP/JU

DATE: 11.14.16

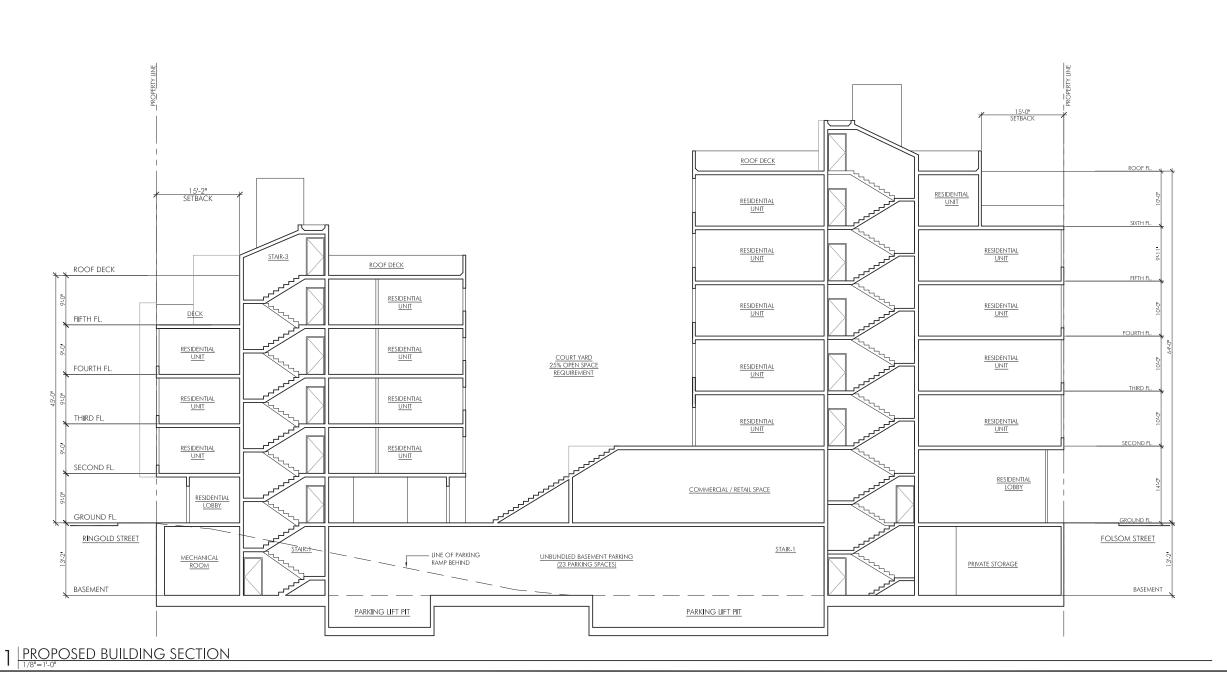
CALE: /8" = 1'-0" 0 1 2 4 8

SHEET TITLE:

PROPOSED ELEVATIONS

SHEET NUMBER:

A2.0



■ ■ D-Scheme Studio

BLOCK 3756 / LOT 041

Dream :: Design :: Develop

222 8TH STREET SAN FRANCISCO, CA 94103 T: 415.252.0888 F: 415.252.8388 www.dscheme.com



_	11.22.16	LARGE PROJECT AUTHORIZATI
	06.28.16	REVISION PER PLANNING DEPT
	05.04.18	REVISION PER NOPDR#2
	06.01.18	REVISION PER PLANNING DEPT
	06.06.18	REVISION PER PLANNING DEPT
	06.07.18	REVISION PER PRESERVATION
	07.09.18	REVISION PER PLANNING
	08.06.18	REVISION PER PLANNING
_		

LARGE PROJECT AUTHORIZATION

DATE: 11.14.16

MJ/KP/JU

SHEET TITLE:

PROPOSED SECTION

A3.1