# **Initial Study – Community Plan Evaluation**

1650 Mission St. Suite 400 San Francisco, CA 94103-2479

Reception: 415.558.6378

415.558.6409

Planning Information: 415.558.6377

Case No.:

2016-000601ENV

Project Address:

225-227 Shipley Street

Zoning:

MUR (Mixed Use-Residential)

45-X Height and Bulk District

Block/Lot:

3753/098 and 3753/099

Lot Size:

3,750 square feet/0.09 acres (combined lots)

Plan Area:

Eastern Neighborhoods Area Plan (East SoMa)

Central SoMa

Project Sponsor:

William Pashelinsky

(415) 379-3676, billpash@gmail.com

Staff Contact:

Jennifer McKellar

(415) 575-8754, jennifer.mckellar@sfgov.org

# PROJECT DESCRIPTION

The project site is located on the south side of Shipley Street within the block bounded by Shipley, 5th, Clara and 6th streets in San Francisco's South of Market (SoMa) neighborhood (Figure 1). The site comprises two vacant 25- by 75-foot-wide rectangular-shaped lots totaling 3,750 square feet.

The project proposes to merge the two lots and construct a 45-foot-tall (55-foot-tall including penthouse), four-story, 11,496-square-foot residential building with nine residential units (five one-bedroom units and four two-bedroom units). No off-street vehicle parking is proposed, however, nine class 1 bicycle parking spaces would be provided on the ground floor at the rear of the building and within an accessory building attached at the back of the proposed structure and within rear yard. The existing curb cut on Shipley Street would be removed. Usable open space for the residents of the proposed project would be provided in the form of a common roof deck, a private rear deck for the rear ground-level unit, private balconies for the north-facing units on the second and third floors and a private terrace for the fourth floor unit. The drawings for the proposed project are included in figures 2 through 8.

Construction of the proposed project is expected to last 13 months. The proposed building would be supported by a steel reinforced concrete mat slab on improved soil. The site soil would be improved by injecting grout piers, measuring approximately three feet in diameter, into the existing soil in a five- to ten-foot grid pattern to an approximate depth of 15 feet. Construction of the proposed project would require excavation over a 1,350-sf area to a maximum depth of two feet below ground surface (bgs) and remove approximately 100 cubic yards of soil.

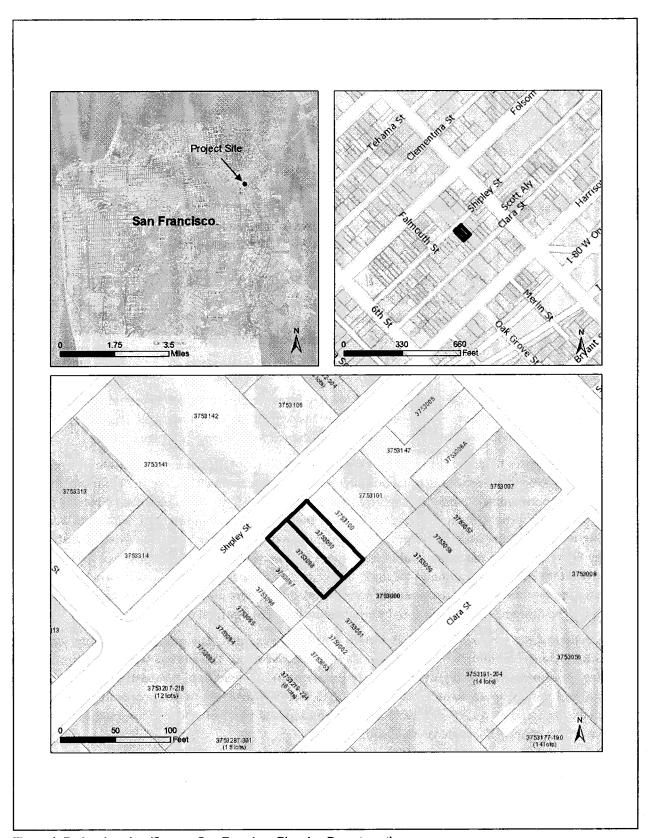


Figure 1. Project location (Source: San Francisco Planning Department)

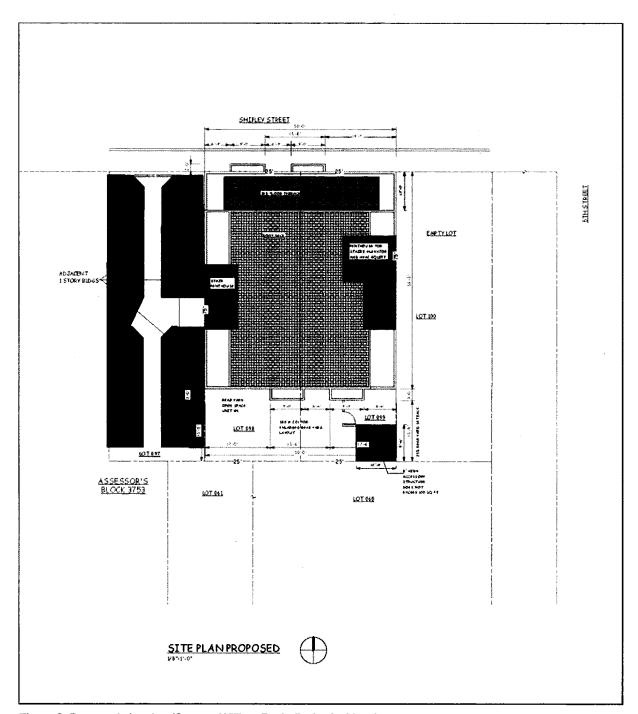


Figure 2. Proposed site plan (Source: William Pashelinsky Architect)

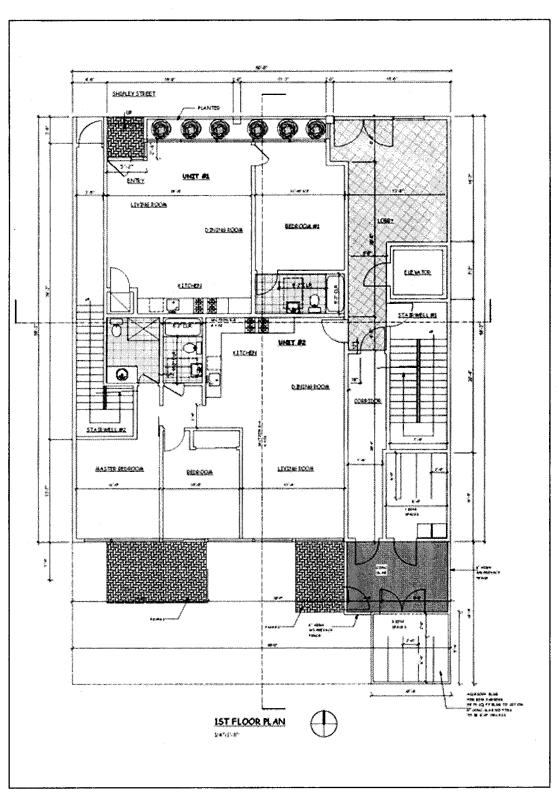


Figure 3. Proposed first floor plan (Source: William Pashelinsky Architect)

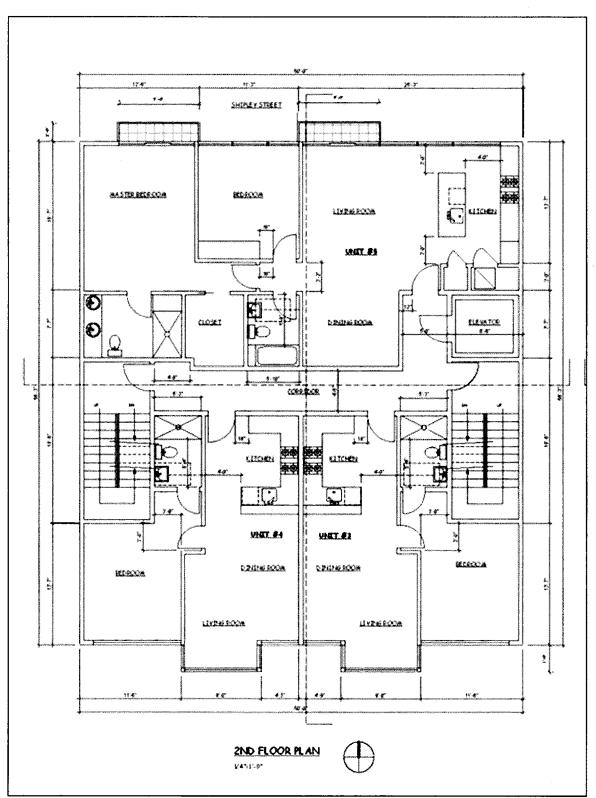


Figure 4. Proposed second floor plan (Source: William Pashelinsky Architect)

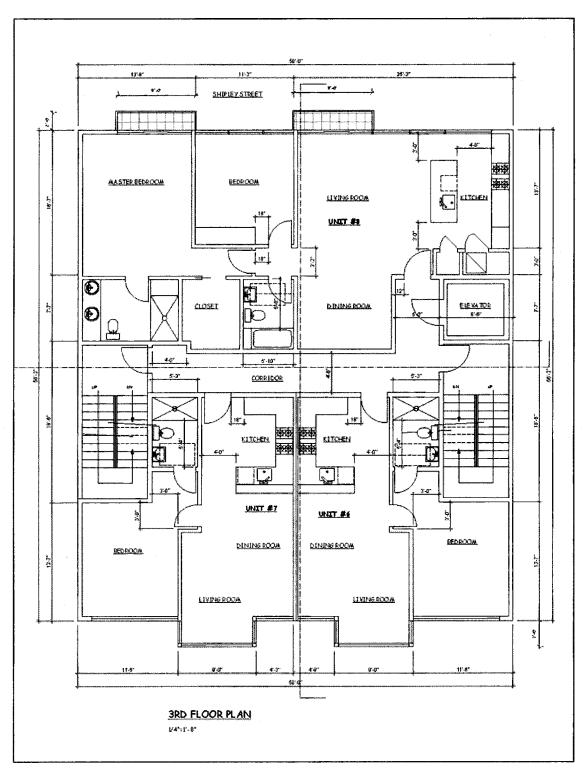


Figure 5. Proposed third floor plan (Source: William Pashelinsky Architect)

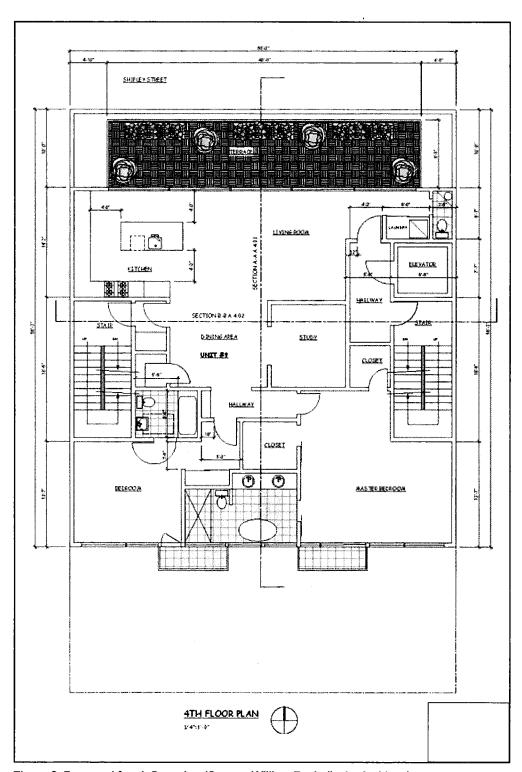


Figure 6. Proposed fourth floor plan (Source: William Pashelinsky Architect)

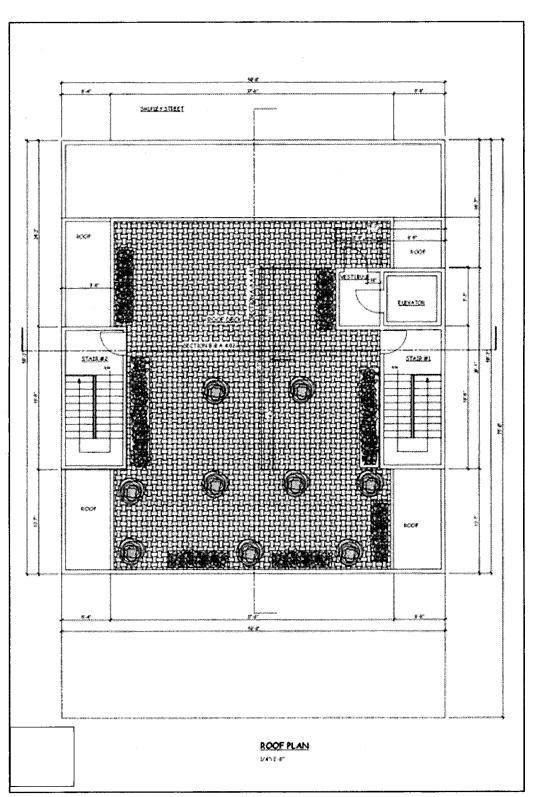


Figure 7. Proposed roof plan (Source: William Pashelinsky Architect)

The proposed 225-227 Shipley Street project would require the following approvals:

- Lot Line Adjustment (Department of Public Works, Planning Department and Department of Building Inspection)
- Site/Building Permit (Planning Department and Department of Building Inspection)

# **EVALUATION OF ENVIRONMENTAL EFFECTS**

This initial study evaluates whether the environmental impacts of the proposed project are addressed in the programmatic environmental impact report for the Eastern Neighborhoods Rezoning and Area Plans (Eastern Neighborhoods PEIR). The initial study considers whether the proposed project would result in significant impacts that: (1) are peculiar to the project or project site; (2) were not identified as significant project-level, cumulative, or off-site effects in the PEIR; or (3) are previously identified significant effects, which as a result of substantial new information that was not known at the time that the Eastern Neighborhoods PEIR was certified, are determined to have a more severe adverse impact than discussed in the PEIR. Such impacts, if any, will be evaluated in a project-specific, focused mitigated negative declaration or environmental impact report. If no such impacts are identified, no additional environmental review shall be required for the project beyond that provided in the Eastern Neighborhoods PEIR and this project-specific initial study in accordance with CEQA section 21083.3 and CEQA Guidelines section 15183.

Mitigation measures identified in the PEIR are discussed under each topic area, and measures that are applicable to the proposed project are provided under the Mitigation Measures section at the end of this checklist.

The Eastern Neighborhoods PEIR identified significant impacts related to land use, transportation, cultural resources, shadow, noise, air quality, and hazardous materials. Additionally, the PEIR identified significant cumulative impacts related to land use, transportation, and cultural resources. Mitigation measures were identified for the above impacts and reduced all impacts to less-than-significant except for those related to land use (cumulative impacts on Production, Distribution, and Repair (PDR) use), transportation (program-level and cumulative traffic impacts at nine intersections; program-level and cumulative transit impacts on seven Muni lines), cultural resources (cumulative impacts from demolition of historical resources), and shadow (program-level impacts on parks).

The proposed project would merge two vacant lots and construct a 45-foot-tall (55-foot-tall including penthouse), four-story, 11,496-square-foot residential building with nine residential units, no off-street parking and nine class 1 bicycle parking spaces. As discussed below in this initial study, the proposed project would not result in new, significant environmental effects, or effects of greater severity than were already analyzed and disclosed in the Eastern Neighborhoods PEIR.

## CHANGES IN THE REGULATORY ENVIRONMENT

Since the certification of the Eastern Neighborhoods PEIR in 2008, several new policies, regulations, statutes, and funding measures have been adopted, passed, or are underway that affect the physical

<sup>&</sup>lt;sup>1</sup> San Francisco Planning Department, Eastern Neighborhoods Rezoning and Area Plans Final Environmental Impact Report (PEIR), Planning Department Case No. 2004.0160E, State Clearinghouse No. 2005032048, certified August 7, 2008. Available online at: <a href="http://www.sf-planning.org/index.aspx?page=1893">http://www.sf-planning.org/index.aspx?page=1893</a>, accessed June 1, 2017.

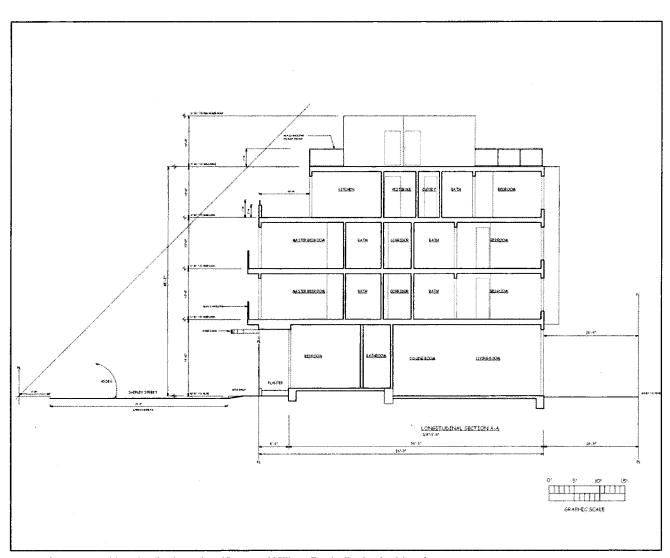


Figure 8. Proposed longitudinal section (Source: William Pashelinsky Architect)

environment and/or environmental review methodology for projects in the Eastern Neighborhoods plan areas. As discussed in each topic area referenced below, these policies, regulations, statutes, and funding measures have implemented or will implement mitigation measures or further reduce less-than-significant impacts identified in the PEIR. These include:

- State legislation amending CEQA to eliminate consideration of aesthetics and parking impacts for infill projects in transit priority areas, effective January 2014.
- State legislation amending CEQA and a San Francisco Planning Commission resolution replacing level of service (LOS) analysis of automobile delay with vehicle miles traveled (VMT) analysis, effective March 2016 (see "Automobile Delay and Vehicle Miles Traveled" heading below).
- San Francisco Bicycle Plan update adoption in June 2009, Better Streets Plan adoption in 2010, Transit Effectiveness Project (aka "Muni Forward") adoption in March 2014, Vision Zero adoption by various City agencies in 2014, Proposition A and B passage in November 2014, and the Transportation Sustainability Program (see initial study Transportation section).
- San Francisco ordinance establishing Noise Regulations Related to Residential Uses near Places of Entertainment effective June 2015 (see initial study Noise section).
- San Francisco ordinances establishing Construction Dust Control, effective July 2008, and Enhanced Ventilation Required for Urban Infill Sensitive Use Developments, amended December 2014 (see initial study Air Quality section).
- San Francisco Clean and Safe Parks Bond passage in November 2012 and San Francisco Recreation and Open Space Element of the General Plan adoption in April 2014 (see initial study Recreation section).
- Urban Water Management Plan adoption in 2011 and Sewer System Improvement Program process (see initial study Utilities and Service Systems section).
- Article 22A of the Health Code amendments effective August 2013 (see initial study Hazardous Materials section).

## **Aesthetics and Parking**

In accordance with CEQA Section 21099 – Modernization of Transportation Analysis for Transit Oriented Projects – aesthetics and parking shall not be considered in determining if a project has the potential to result in significant environmental effects, provided the project meets all of the following three criteria:

- a) The project is in a transit priority area;
- b) The project is on an infill site; and
- c) The project is residential, mixed-use residential, or an employment center.

The proposed project meets each of the above three criteria and therefore, this checklist does not consider aesthetics or parking in determining the significance of project impacts under CEQA.<sup>2</sup>

<sup>&</sup>lt;sup>2</sup> San Francisco Planning Department. Eligibility Checklist: CEQA Section 21099 – Modernization of Transportation Analysis for 225-227 Shipley Street, May 3, 2017. This document (and all other documents cited in this report, unless otherwise noted), is available for review at the San Francisco Planning Department, 1650 Mission Street, Suite 400 as part of Case File No. 2016-000601ENV.

## **Automobile Delay and Vehicle Miles Traveled**

In addition, CEQA Section 21099(b)(1) requires that the State Office of Planning and Research (OPR) develop revisions to the CEQA Guidelines establishing criteria for determining the significance of transportation impacts of projects that "promote the reduction of greenhouse gas emissions, the development of multimodal transportation networks, and a diversity of land uses." CEQA Section 21099(b)(2) states that upon certification of the revised guidelines for determining transportation impacts pursuant to Section 21099(b)(1), automobile delay, as described solely by level of service or similar measures of vehicular capacity or traffic congestion shall not be considered a significant impact on the environment under CEQA.

In January 2016, OPR published for public review and comment a <u>Revised Proposal on Updates to the CEQA</u> <u>Guidelines on Evaluating Transportation Impacts in CEQA</u><sup>3</sup> recommending that transportation impacts for projects be measured using a vehicle miles traveled (VMT) metric. On March 3, 2016, in anticipation of the future certification of the revised CEQA Guidelines, the San Francisco Planning Commission adopted OPR's recommendation to use the VMT metric instead of automobile delay to evaluate the transportation impacts of projects (Resolution 19579). (Note: the VMT metric does not apply to the analysis of project impacts on non-automobile modes of travel such as transit, walking, and bicycling.) Therefore, impacts and mitigation measures from the Eastern Neighborhoods PEIR associated with automobile delay are not discussed in this checklist, including PEIR Mitigation Measures E-1: Traffic Signal Installation, E-2: Intelligent Traffic Management, E-3: Enhanced Funding, and E-4: Intelligent Traffic Management. Instead, a VMT analysis is provided in the Transportation section.

<sup>&</sup>lt;sup>3</sup> State Office of Planning and Research, Revised Proposal on Updates to the CEQA Guidelines on Evaluationg Transportation Impacts in CEQA, <a href="http://www.opr.ca.gov/docs/Revised">http://www.opr.ca.gov/docs/Revised</a> VMT CEQA Guidelines Proposal January 20 2016.pdf, accessed September 26, 2017.

Тор	ics:	Significant Impact Peculiar to Project or Project Site	Significant Impact not Identified in PEIR	Significant Impact due to Substantial New Information	No Significant Impact not Previously Identified in PEIR
1.	LAND USE AND LAND USE PLANNING—Would the project:				
a)	Physically divide an established community?				$\boxtimes$
b)	Conflict with any applicable land use plan, policy, or regulation of an agency with jurisdiction over the project (including, but not limited to the general plan, specific plan, local coastal program, or zoning ordinance) adopted for the purpose of avoiding or mitigating an environmental effect?				⊠
c)	Have a substantial impact upon the existing character of the vicinity?				

The Eastern Neighborhoods PEIR determined that adoption of the rezoning and area plans would result in an unavoidable significant impact on land use due to the cumulative loss of PDR. The project site currently consists of two vacant lots. According to Planning Department and Department of Building Inspection records, the subject property has been associated with former industrial uses, but since at least 1994 has been used as a combined two-story single-family residence and furniture warehouse. The combined residence/warehouse structures were demolished in 2016 per emergency order under Department of Building Inspection permit number 201607122092. As a result, the proposed project would not remove any existing PDR uses and would therefore not contribute to any impact related to loss of PDR uses that was identified in the Eastern Neighborhoods PEIR. In addition, the project site was zoned as a Residential/Service Mixed-Use District (RSD) prior to the rezoning of Eastern Neighborhoods, which did not encourage PDR uses, and therefore, rezoning of the project site to Mixed Use-Residential (MUR) did not contribute to the significant impact.

The Eastern Neighborhoods PEIR determined that implementation of the area plans would not create any new physical barriers in the Eastern Neighborhoods because the rezoning and area plans do not provide for any new major roadways, such as freeways that would disrupt or divide the plan area or individual neighborhoods or subareas.

The Citywide Planning and Current Planning divisions of the planning department have determined that the proposed project is permitted in the MUR District and is consistent with height, density and land uses envisioned in the Eastern Neighborhoods Area Plan.<sup>5,6</sup>

Because the proposed project is consistent with the development density established in the Eastern Neighborhoods Rezoning and Area Plans, implementation of the proposed project would not result in

<sup>&</sup>lt;sup>4</sup> San Francisco Planning Department, Property Information Map: 225-227 Shipley Street, <a href="http://propertymap.sfplanning.org/">http://propertymap.sfplanning.org/</a>, accessed June 7, 2017.

<sup>&</sup>lt;sup>5</sup> San Francisco Planning Department, Community Plan Evaluation Eligibility Determination, Citywide Planning and Policy Analysis, 225–227 Shipley Street, March 13, 2017.

<sup>&</sup>lt;sup>6</sup> San Francisco Planning Department, Community Plan Evaluation Eligibility Determination, Current Planning Analysis, 225-227 Shipley Street, February 1, 2017.

significant impacts that were not identified in the Eastern Neighborhoods PEIR related to land use and land use planning, and no mitigation measures are necessary.

Тор	ics:	Significant Impact Peculiar to Project or Project Site	Significant Impact not Identified in PEIR	Significant Impact due to Substantial New Information	No Significant Impact not Previously Identified in PEIR
2.	POPULATION AND HOUSING—Would the project:				
a)	Induce substantial population growth in an area, either directly (for example, by proposing new homes and businesses) or indirectly (for example, through extension of roads or other infrastructure)?				
b)	Displace substantial numbers of existing housing units or create demand for additional housing, necessitating the construction of replacement housing?				
c)	Displace substantial numbers of people, necessitating the construction of replacement housing elsewhere?				

One of the objectives of the Eastern Neighborhoods area plans is to identify appropriate locations for housing in the City's industrially zoned land to meet the citywide demand for additional housing. The PEIR assessed how the rezoning actions would affect housing supply and location options for businesses in the Eastern Neighborhoods and compared these outcomes to what would otherwise be expected without the rezoning, assuming a continuation of development trends and ad hoc land use changes (such as allowing housing within industrial zones through conditional use authorization on a case-by-case basis, site-specific rezoning to permit housing, and other similar case-by-case approaches). The PEIR concluded that adoption of the rezoning and area plans: "would induce substantial growth and concentration of population in San Francisco." The PEIR states that the increase in population expected to occur as a result of the proposed rezoning and adoption of the area plans would not, in itself, result in adverse physical effects, and would serve to advance key City policy objectives, such as providing housing in appropriate locations next to Downtown and other employment generators and furthering the City's transit first policies. It was anticipated that the rezoning would result in an increase in both housing development and population in all of the area plan neighborhoods. The Eastern Neighborhoods PEIR determined that the anticipated increase in population and density would not directly result in significant adverse physical effects on the environment. However, the PEIR identified significant cumulative impacts on the physical environment that would result indirectly from growth afforded under the rezoning and area plans, including impacts on land use, transportation, air quality, and noise. The PEIR contains detailed analyses of these secondary effects under each of the relevant resource topics, and identifies mitigation measures to address significant impacts where feasible.

The PEIR determined that implementation of the rezoning and area plans would not have a significant impact from the direct displacement of existing residents, and that each of the rezoning options considered in the PEIR would result in less displacement as a result of unmet housing demand than would be expected under the No-Project scenario because the addition of new housing would provide some relief to housing market pressure without directly displacing existing residents. However, the PEIR

also noted that residential displacement is not solely a function of housing supply, and that adoption of the rezoning and area plans could result in indirect, secondary effects on neighborhood character through gentrification that could displace some residents. The PEIR discloses that the rezoned districts could transition to higher-value housing, which could result in gentrification and displacement of lower-income households, and states moreover that lower-income residents of the Eastern Neighborhoods, who also disproportionally live in crowded conditions and in rental units, are among the most vulnerable to displacement resulting from neighborhood change.

Pursuant to CEQA Guidelines 15131 and 15064(e), economic and social effects such as gentrification and displacement are only considered under CEQA where these effects would cause substantial adverse physical impacts on the environment. Only where economic or social effects have resulted in adverse physical changes in the environment, such as "blight" or "urban decay" have courts upheld environmental analysis that consider such effects. But without such a connection to an adverse physical change, consideration of social or economic impacts "shall not be considered a significant effect" per CEQA Guidelines 15382. While the Eastern Neighborhoods PEIR disclosed that adoption of the Eastern Neighborhoods Rezoning and Area Plans could contribute to gentrification and displacement, it did not determine that these potential socio-economic effects would result in significant adverse physical impacts on the environment.

The proposed project would merge two vacant lots and construct a four-story building containing nine residential units (five one-bedroom units and four two-bedroom units), which would result in a net addition of nine household units with a total maximum accommodation of 41 occupants.<sup>7</sup> These direct effects of the proposed project on population and housing would not result in new or substantially more severe significant impacts on the physical environment beyond those identified in the Eastern Neighborhoods PEIR. The project's contribution to indirect effects on the physical environment attributable to population growth are evaluated in this initial study under land use, transportation and circulation, noise, air quality, greenhouse gas emissions, recreation, utilities and service systems, and public services.

Тор	ics:	Significant Impact Peculiar to Project or Project Site	Significant Impact not Identified in PEIR	Significant Impact due to Substantial New Information	No Significant Impact not Previously Identified in PEIR
3.	CULTURAL AND PALEONTOLOGICAL RESOURCES—Would the project:				
a)	Cause a substantial adverse change in the significance of a historical resource as defined in §15064.5, including those resources listed in Article 10 or Article 11 of the San Francisco Planning Code?				
b)	Cause a substantial adverse change in the significance of an archaeological resource pursuant to §15064.5?				$\boxtimes$

Maximum occupancy for the residential use was calculated in accordance with the 2016 California Building Code, Part 2, Volume 1, Chapter 10, Section 1004 Occupant Load, <a href="http://www.bsc.ca.gov/codes.aspx">http://www.bsc.ca.gov/codes.aspx</a>, accessed May 4, 2017.

Тор	iics:	Significant Impact Peculiar to Project or Project Site	Significant Impact not Identified in PEIR	Significant Impact due to Substantial New Information	No Significant Impact not Previously Identified in PEIR
c)	Directly or indirectly destroy a unique paleontological resource or site or unique geologic feature?				
d)	Disturb any human remains, including those interred outside of formal cemeteries?				

#### **Historic Architectural Resources**

Pursuant to CEQA Guidelines Sections 15064.5(a)(1) and 15064.5(a)(2), historical resources are buildings or structures that are listed, or are eligible for listing, in the California Register of Historical Resources or are identified in a local register of historical resources, such as Articles 10 and 11 of the San Francisco Planning Code. The Eastern Neighborhoods PEIR determined that future development facilitated through the changes in use districts and height limits under the Eastern Neighborhoods Area Plans could have substantial adverse changes on the significance of both individual historical resources and on historical districts within the Plan Areas. The PEIR determined that approximately 32 percent of the known or potential historical resources in the Plan Areas could potentially be affected under the preferred alternative. The Eastern Neighborhoods PEIR found this impact to be significant and unavoidable. This impact was addressed in a Statement of Overriding Considerations with findings and adopted as part of the Eastern Neighborhoods Rezoning and Area Plans approval on January 19, 2009.

The project site at 225-227 Shipley Street consists of two vacant lots. In addition, the project site is not located within a designated historic district. Therefore, the proposed project would not contribute to the significant historic resource impact identified in the Eastern Neighborhoods PEIR, and no historic resource mitigation measures would apply to the proposed project.

For these reasons, the proposed project would not result in significant impacts on historic architectural resources that were not identified in the Eastern Neighborhoods PEIR.

## **Archeological Resources**

The Eastern Neighborhoods PEIR determined that implementation of the Area Plan could result in significant impacts on archeological resources and identified three mitigation measures that would reduce these potential impacts to a less than significant level. Eastern Neighborhoods PEIR Mitigation Measure J-1 applies to properties for which a final archeological research design and treatment plan is on file at the Northwest Information Center and the Planning Department. Mitigation Measure J-2 applies to properties for which no archeological assessment report has been prepared or for which the archeological documentation is incomplete or inadequate to serve as an evaluation of potential effects on archeological resources under CEQA. Mitigation Measure J-3, which applies to properties in the Mission Dolores Archeological District, requires that a specific archeological testing program be conducted by a qualified archeological consultant with expertise in California prehistoric and urban historical archeology.

The project site is located outside of the Mission Dolores Archeological District, but within an area for which no previous archeological studies have been conducted. Therefore, PEIR Mitigation Measure J-2 is applicable to the proposed project. Mitigation Measure J-2 requires the preparation of a Preliminary Archeological Sensitivity Study to determine the potential for archeological resources to be present at the project site. The Planning Department conducted a Preliminary Archeological Review (PAR) of the

project site, which included a review of a geotechnical investigation report (with boring log) prepared for the proposed project.<sup>8</sup> The PAR determined that the proposed project would have no impact on archeological resources.<sup>9,10</sup> However, the Planning Department determined that a mitigation measure related to accidental discovery of archeological resources would apply to the proposed project. This mitigation measure, identified as Project Mitigation Measure 1, is discussed on pp. 43-44.

For these reasons, the proposed project would not result in significant impacts on archeological resources that were not identified in the Eastern Neighborhoods PEIR.

Тор	ics:	Significant Impact Peculiar to Project or Project Site	Significant Impact not Identified in PEIR	Significant Impact due to Substantial New Information	No Significant Impact not Previously Identified in PEIR
4.	TRANSPORTATION AND CIRCULATION—Would the project:				
a)	Conflict with an applicable plan, ordinance or policy establishing measures of effectiveness for the performance of the circulation system, taking into account all modes of transportation including mass transit and non-motorized travel and relevant components of the circulation system, including but not limited to intersections, streets, highways and freeways, pedestrian and bicycle paths, and mass transit?				
b)	Conflict with an applicable congestion management program, including but not limited to level of service standards and travel demand measures, or other standards established by the county congestion management agency for designated roads or highways?				
c)	Result in a change in air traffic patterns, including either an increase in traffic levels, obstructions to flight, or a change in location, that results in substantial safety risks?			<u> </u>	$\boxtimes$
d)	Substantially increase hazards due to a design feature (e.g., sharp curves or dangerous intersections) or incompatible uses?				
e)	Result in inadequate emergency access?				$\boxtimes$
f)	Conflict with adopted policies, plans, or programs regarding public transit, bicycle, or pedestrian facilities, or otherwise decrease the performance or safety of such facilities?				$\boxtimes$

<sup>&</sup>lt;sup>8</sup> Kevin O'Connor, Inc. Geotechnical Investigation: 225 Shipley Street, San Francsico, California. March 21, 2015.

<sup>9</sup> San Francisco Planning Department, Preliminary Archeology Review Case Log: 225-227 Shipley Street (2016-000601ENV), January 19, 2017.

<sup>&</sup>lt;sup>10</sup> Kevin O'Connor, Inc., revised the March 21, 2015 geotechnical report on September 9, 2017. The revised report, referenced below in the "Geology and Soils" section of this report, reflects a reduction in the proposed excavation from 3-5 feet to 1-2 feet below ground surface and a reduction in the recommended depth of geo-grout injections from 30 feet to 15 feet below ground surface. Therefore, the results of the preliminary archeology review of the proposed project are still valid.

The Eastern Neighborhoods PEIR anticipated that growth resulting from the zoning changes would not result in significant impacts related to pedestrians, bicyclists, loading, or construction traffic. The PEIR states that, in general, the analyses of pedestrian, bicycle, loading, emergency access, and construction transportation impacts are specific to individual development projects, and that project-specific analyses would need to be conducted for future development projects under the Eastern Neighborhoods Rezoning and Area Plans.

Accordingly, the planning department conducted project-level analysis of the pedestrian, bicycle, loading, and construction transportation impacts of the proposed project.<sup>11</sup> Based on this project-level review, the department determined that the proposed project would not have significant impacts that are peculiar to the project or the project site.

The Eastern Neighborhoods PEIR anticipated that growth resulting from the zoning changes could result in significant impacts on transit ridership, and identified seven transportation mitigation measures, which are described further below in the Transit sub-section. Even with mitigation, however, it was anticipated that the significant adverse cumulative impacts on transit lines could not be reduced to a less than significant level. Thus, these impacts were found to be significant and unavoidable.

As discussed above under "SB 743," in response to state legislation that called for removing automobile delay from CEQA analysis, the Planning Commission adopted resolution 19579 replacing automobile delay with a VMT metric for analyzing transportation impacts of a project. Therefore, impacts and mitigation measures from the Eastern Neighborhoods PEIR associated with automobile delay are not discussed in this checklist.

The Eastern Neighborhoods PEIR did not evaluate vehicle miles traveled or the potential for induced automobile travel. The VMT analysis presented below evaluates the project's transportation effects using the VMT metric.

The project site is not located within an airport land use plan area, or in the vicinity of a private airstrip. Therefore, the Initial Study Checklist topic 4c is not applicable.

### Vehicle Miles Traveled (VMT) Analysis

Many factors affect travel behavior. These factors include density, diversity of land uses, design of the transportation network, access to regional destinations, distance to high-quality transit, development scale, demographics, and transportation demand management. Typically, low-density development at great distance from other land uses, located in areas with poor access to non-private vehicular modes of travel, generate more automobile travel compared to development located in urban areas, where a higher density, mix of land uses, and travel options other than private vehicles are available.

Given these travel behavior factors, San Francisco has a lower VMT ratio than the nine-county San Francisco Bay Area region. In addition, some areas of the City have lower VMT ratios than other areas of the City. These areas of the City can be expressed geographically through transportation analysis zones. Transportation analysis zones are used in transportation planning models for transportation analysis and other planning purposes. The zones vary in size from single city blocks in the downtown core, multiple blocks in outer neighborhoods, to even larger zones in historically industrial areas like the Hunters Point Shipyard.

SAN FRANCISCO
PLANNING DEPARTMENT

18

<sup>&</sup>lt;sup>11</sup> San Francisco Planning Department, Transportation Calculations for 225-227 Shipley Street, May 3, 2017.

The San Francisco County Transportation Authority (Transportation Authority) uses the San Francisco Chained Activity Model Process (SF-CHAMP) to estimate VMT by private automobiles and taxis for different land use types. Travel behavior in SF-CHAMP is calibrated based on observed behavior from the California Household Travel Survey 2010-2012, Census data regarding automobile ownership rates and county-to-county worker flows, and observed vehicle counts and transit boardings. SF-CHAMP uses a synthetic population, which is a set of individual actors that represents the Bay Area's actual population, who make simulated travel decisions for a complete day. The Transportation Authority uses tour-based analysis for office and residential uses, which examines the entire chain of trips over the course of a day, not just trips to and from the project. For retail uses, the Transportation Authority uses trip-based analysis, which counts VMT from individual trips to and from the project (as opposed to entire chain of trips). A trip-based approach, as opposed to a tour-based approach, is necessary for retail projects because a tour is likely to consist of trips stopping in multiple locations, and the summarizing of tour VMT to each location would over-estimate VMT. <sup>12,13</sup>

For residential development, the existing regional average daily VMT per capita is 17.2.<sup>14</sup> Average daily VMT for residential land use is projected to decrease in future 2040 cumulative conditions. Refer to Table 1: Daily Vehicle Miles Traveled, which includes the transportation analysis zone (TAZ) in which the project site is located (TAZ 631).

Table 1. Daily Vehicle Miles Traveled

	Existing			Cumulative 2040		
<u>Land Use</u>	Bay Area Regional Average	Bay Area Regional Average minus 15%	TAZ 631	Bay Area Regional Average	Bay Area Regional Average minus 15%	TAZ 631
Households (Residential)	17.2	14.6	2.2	16.1	13.7	1.8

A project would have a significant effect on the environment if it would cause substantial additional VMT. The State Office of Planning and Research's (OPR) Revised Proposal on Updates to the CEQA Guidelines on Evaluating Transportation Impacts in CEQA ("proposed transportation impact guidelines") recommends screening criteria to identify types, characteristics, or locations of projects that would not result in significant impacts to VMT. If a project meets one of the three screening criteria provided (Map-Based Screening, Small Projects, and Proximity to Transit Stations), then it is presumed that VMT impacts would be less than significant for the project and a detailed VMT analysis is not required. Map-Based Screening is used to determine if a project site is located within a transportation analysis zone that exhibits low levels of VMT; Small Projects are projects that would generate fewer than 100 vehicle trips per day; and the Proximity to Transit Stations criterion includes projects that are within a half mile of an

<sup>&</sup>lt;sup>12</sup> To state another way: a tour-based assessment of VMT at a retail site would consider the VMT for all trips in the tour, for any tour with a stop at the retail site. If a single tour stops at two retail locations, for example, a coffee shop on the way to work and a restaurant on the way back home, then both retail locations would be allotted the total tour VMT. A trip-based approach allows us to apportion all retail-related VMT to retail sites without double-counting.

<sup>&</sup>lt;sup>13</sup> San Francisco Planning Department, Executive Summary: Resolution Modifying Transportation Impact Analysis, Appendix F, Attachment A, March 3, 2016.

<sup>&</sup>lt;sup>14</sup> Includes the VMT generated by the households in the development and averaged across the household population to determine VMT per capita.

existing major transit stop, have a floor area ratio of greater than or equal to 0.75, vehicle parking that is less than or equal to that required or allowed by the Planning Code without conditional use authorization, and are consistent with the applicable Sustainable Communities Strategy.

As Table 1 shows, the project site meets the Map-Based Screening criterion; it is located in a TAZ that exhibits low levels of VMT. Specifically, the existing and future (2040) residential VMT levels for TAZ 631, at 2.2 and 1.8, respectively, are approximately 85 percent below the corresponding existing and future (2040) thresholds (Bay Area Regional Average less 15 percent). In addition, the proposed project meets the Small Projects and Proximity to Transit Stations screening criteria, which further indicates that it would not generate substantial additional VMT.<sup>15,16</sup>

Therefore, the proposed project would not cause substantial additional VMT and impacts would be less-than-significant.

## **Trip Generation**

The proposed project would construct a four-story, 11,496-square-foot residential building with nine residential units, no off-street vehicle parking and nine class 1 bicycle parking spaces.

Localized trip generation of the proposed project was calculated using a trip-based analysis and information in the 2002 Transportation Impacts Analysis Guidelines for Environmental Review (SF Guidelines) developed by the San Francisco Planning Department.<sup>17</sup> The proposed project would generate an estimated 78 person trips (inbound and outbound) on a weekday daily basis, consisting of 24 person trips by auto, 18 transit trips, 26 walk trips and 10 trips by other modes. During the p.m. peak hour, the proposed project would generate an estimated 13 person trips, consisting of four person trips by auto (four vehicle trips accounting for vehicle occupancy data for this Census Tract), three transit trips, four walk trips and two trips by other modes.

### **Transit**

Mitigation Measures E-5 through E-11 in the Eastern Neighborhoods PEIR were adopted as part of the Plan with uncertain feasibility to address significant transit impacts. These measures are not applicable to the proposed project, as they are plan-level mitigations to be implemented by City and County agencies. In compliance with a portion of Mitigation Measure E-5: Enhanced Transit Funding, the City adopted impact fees for development in Eastern Neighborhoods that goes towards funding transit and complete streets. In addition, San Francisco Board of Supervisors approved amendments to the San Francisco Planning Code, referred to as the Transportation Sustainability Fee (Ordinance 200-154, effective December 25, 2015). The fee updated, expanded, and replaced the prior Transit Impact Development Fee, which is in compliance with portions of Mitigation Measure E-5: Enhanced Transit Funding. The City is also currently conducting outreach regarding Mitigation Measures E-5: Enhanced Transit Funding and Mitigation Measure E-11: Transportation Demand Management. Both the Transportation Sustainability Fee and the transportation demand management efforts are part of the Transportation

15

<sup>&</sup>lt;sup>15</sup> San Francisco Planning Department, Transportation Calculations for 225-227 Shipley Street, May 3, 2017.

<sup>16</sup> San Francisco Planning Department. Eligibility Checklist: CEQA Section 21099 – Modernization of Transportation Analysis for 225-227 Shipley Street, May 3, 2017.

<sup>&</sup>lt;sup>17</sup> San Francisco Planning Department, Transportation Calculations for 225-227 Shipley Street, May 3, 2017.

<sup>&</sup>lt;sup>18</sup> Two additional files were created at the Board of Supervisors for TSF regarding hospitals and health services, grandfathering, and additional fees for larger projects: see Board file nos. 151121 and 151257.

Sustainability Program.<sup>19</sup> In compliance with all or portions of Mitigation Measure E-6: Transit Corridor Improvements, Mitigation Measure E-7: Transit Accessibility, Mitigation Measure E-9: Rider Improvements and Mitigation Measure E-10: Transit Enhancement, the SFMTA is implementing the Transit Effectiveness Project (TEP), which was approved by the SFMTA Board of Directors in March 2014. The TEP (now called Muni Forward) includes system-wide review, evaluation, and recommendations to improve service and increase transportation efficiency. Examples of transit priority and pedestrian safety improvements within the Eastern Neighborhoods Plan area as part of Muni Forward include the 14 Mission Rapid Transit Project, the 22 Fillmore Extension along 16th Street to Mission Bay (expected construction between 2017 and 2020), and the Travel Time Reduction Project on Route 9 San Bruno (initiation in 2015). In addition, Muni Forward includes service improvements to various routes within the Eastern Neighborhoods Plan area; for instance the implemented new Route 55 on 16th Street.

Mitigation Measure E-7 also identifies implementing recommendations of the Bicycle Plan and Better Streets Plan. As part of the San Francisco Bicycle Plan, adopted in 2009, a series of minor, near-term, and long-term bicycle facility improvements are planned within the Eastern Neighborhoods, including along 2nd Street, 5th Street, 17th Street, Townsend Street, Illinois Street, and Cesar Chavez Boulevard. The San Francisco Better Streets Plan, adopted in 2010, describes a vision for the future of San Francisco's pedestrian realm and calls for streets that work for all users. The Better Streets Plan requirements were codified in Section 138.1 of the Planning Code and new projects constructed in the Eastern Neighborhoods Plan area are subject to varying requirements, dependent on project size. Another effort which addresses transit accessibility, Vision Zero, was adopted by various City agencies in 2014. Vision Zero focuses on building better and safer streets through education, evaluation, enforcement, and engineering. The goal is to eliminate all traffic fatalities by 2024. Vision Zero projects within the Eastern Neighborhoods Plan area include pedestrian intersection treatments along Mission Street from 18th to 23rd streets, the Potrero Avenue Streetscape Project from Division to Cesar Chavez streets, and the Howard Street Pilot Project, which includes pedestrian intersection treatments from 4th to 6th streets.

The project site is located within a quarter mile of several local transit lines including Muni lines 8 Bayshore, 8AX Bayshore A Express, 8BX Bayshore B Express, 12 Folsom/Pacific, 14X Mission Express, 27 Bryant, 30 Stockton, 45 Union/Stockton and 47 Van Ness. The proposed project would be expected to generate 18 daily transit trips, including three during the p.m. peak hour. Given the wide availability of nearby transit, the addition of three p.m. peak hour transit trips would be accommodated by existing capacity. As such, the proposed project would not result in unacceptable levels of transit service or cause a substantial increase in delays or operating costs such that significant adverse impacts in transit service could result.

Each of the rezoning options in the Eastern Neighborhoods PEIR identified significant and unavoidable cumulative impacts relating to increases in transit ridership on Muni lines, with the Preferred Project having significant impacts on seven bus routes.<sup>20</sup> The project site is not located within a quarter-mile of any of these seven Muni lines. Therefore, the proposed project would not contribute considerably to the overall additional transit volume generated by Eastern Neighborhood projects. The proposed project

<sup>&</sup>lt;sup>19</sup> San Francisco Planning Department, Transportation Sustainability Program, http://tsp.sfplanning.org, accessed June 21, 2017.

<sup>20</sup> The seven routes are: 9 San Bruno, 22 Fillmore, 26 Valencia, 27 Bryant, 33 Stanyan, 48 Quintara, and 49 Van Ness-Mission.

would also not contribute considerably to 2035 cumulative transit conditions and thus would not result in any significant cumulative transit impacts.<sup>21</sup>

## Conclusion

For the above reasons, the proposed project would not result in significant impacts that were not identified in the Eastern Neighborhoods PEIR related to transportation and circulation and would not contribute considerably to cumulative transportation and circulation impacts that were identified in the Eastern Neighborhoods PEIR.

Тор	ics:	Significant Impact Peculiar to Project or Project Site	Significant Impact not Identified in PEIR	Significant Impact due to Substantial New Information	No Significant Impact not Previously Identified in PEIR
5.	NOISE—Would the project:				
a)	Result in exposure of persons to or generation of noise levels in excess of standards established in the local general plan or noise ordinance, or applicable standards of other agencies?				
b)	Result in exposure of persons to or generation of excessive groundborne vibration or groundborne noise levels?	. 🗆			
c)	Result in a substantial permanent increase in ambient noise levels in the project vicinity above levels existing without the project?				$\boxtimes$
d)	Result in a substantial temporary or periodic increase in ambient noise levels in the project vicinity above levels existing without the project?				
e)	For a project located within an airport land use plan area, or, where such a plan has not been adopted, in an area within two miles of a public airport or public use airport, would the project expose people residing or working in the area to excessive noise levels?				
f)	For a project located in the vicinity of a private airstrip, would the project expose people residing or working in the project area to excessive noise levels?			· 🗆	
g)	Be substantially affected by existing noise levels?				$\boxtimes$

The Eastern Neighborhoods PEIR determined that implementation of the Eastern Neighborhoods Area Plans and Rezoning would result in significant noise impacts during construction activities and due to conflicts between noise-sensitive uses in proximity to noisy uses such as PDR, retail, entertainment, cultural/institutional/educational uses, and office uses. The Eastern Neighborhoods PEIR also determined that incremental increases in traffic-related noise attributable to implementation of the Eastern

<sup>&</sup>lt;sup>21</sup> Cumulative transit data reflects updated transit demand forecasts prepared since the Eastern Neighborhoods PEIR was published. Therefore, the cumulative year extends beyond 2025, the year that was analyzed in the Eastern Neighborhoods PEIR, to 2035, the cumulative year that was analyzed in the Muni Forward/Transit Effectiveness Project (TEP) FEIR. The TEP FEIR is available at <a href="http://sf-planning.org/muni-forward/transit-effectiveness-project-tep-environmental-review-process">http://sf-planning.org/muni-forward/transit-effectiveness-project-tep-environmental-review-process</a>, accessed June 21, 2017.

Neighborhoods Area Plans and Rezoning would be less than significant. The Eastern Neighborhoods PEIR identified six noise mitigation measures, three of which may be applicable to subsequent development projects.<sup>22</sup> These mitigation measures would reduce noise impacts from construction and noisy land uses to less-than-significant levels.

## **Construction Noise**

Eastern Neighborhoods PEIR Mitigation Measures F-1 and F-2 relate to construction noise. Mitigation Measure F-1 addresses individual projects that include pile driving, and Mitigation Measure F-2 addresses individual projects that include particularly noisy construction procedures (including pile driving). In accordance with a geotechnical investigation conducted on the project site, the proposed new building would be supported by a steel reinforced concrete mat slab on improved soil.<sup>23</sup> The site soil would be improved by injecting grout piers, measuring approximately 3 feet in diameter, into the existing soil in a five- to ten-foot grid pattern to an approximate depth of 15 feet.<sup>24</sup> As such, the proposed project does not anticipate the use of pile driving. However, Mitigation Measure F-2 would apply to the proposed project due to the use of heavy equipment during construction. This measure is identified as Project Mitigation Measure 2 and is discussed on page 44.

In addition, all construction activities for the proposed project (approximately 13 months) would be subject to the San Francisco Noise Ordinance (Article 29 of the San Francisco Police Code) (Noise Ordinance). Construction noise is regulated by the Noise Ordinance. The Noise Ordinance requires construction work to be conducted in the following manner: (1) noise levels of construction equipment, other than impact tools, must not exceed 80 dBA at a distance of 100 feet from the source (the equipment generating the noise); (2) impact tools must have intake and exhaust mufflers that are approved by the Director of Public Works (PW) or the Director of the Department of Building Inspection (DBI) to best accomplish maximum noise reduction; and (3) if the noise from the construction work would exceed the ambient noise levels at the site property line by 5 dBA, the work must not be conducted between 8:00 p.m. and 7:00 a.m. unless the Director of PW authorizes a special permit for conducting the work during that period.

DBI is responsible for enforcing the Noise Ordinance for private construction projects during normal business hours (8:00 a.m. to 5:00 p.m.). The Police Department is responsible for enforcing the Noise Ordinance during all other hours. Nonetheless, during the 13-month construction period for the proposed project, occupants of nearby properties could be disturbed by construction noise. Times may occur when noise could interfere with indoor activities in nearby residences and other businesses near the project site. The increase in noise in the project area during project construction would not be considered

24 Ibid.

<sup>&</sup>lt;sup>22</sup> Eastern Neighborhoods PEIR Mitigation Measures F-3, F-4, and F-6 address the siting of sensitive land uses in noisy environments. In a decision issued on December 17, 2015, the California Supreme Court held that CEQA does not generally require an agency to consider the effects of existing environmental conditions on a proposed project's future users or residents except where a project or its residents may exacerbate existing environmental hazards (*California Building Industry Association v. Bay Area Air Quality Management District, December 17, 2015, Case No. S213478.* Available at: <a href="http://www.courts.ca.gov/opinions/documents/S213478.PDF">http://www.courts.ca.gov/opinions/documents/S213478.PDF</a>). As noted above, the *Eastern Neighborhoods PEIR* determined that incremental increases in traffic-related noise attributable to implementation of the Eastern Neighborhoods Area Plans and Rezoning would be less than significant, and thus would not exacerbate the existing noise environment. Therefore, Eastern Neighborhoods Mitigation Measures F-3, F-4, and F-6 are not applicable. Nonetheless, for all noise sensitive uses, the general requirements for adequate interior noise levels of Mitigation Measures F-3 and F-4 are met by compliance with the acoustical

standards required under the California Building Standards Code (California Code of Regulations Title 24).

23 Kevin O'Connor, Inc., Geotechnical Investigation: 225 Shipley Street, San Francisco, California, September 9, 2017.

a significant impact of the proposed project, because the construction noise would be temporary, intermittent, and restricted in occurrence and level, as the contractor would be required to comply with the Noise Ordinance, which would reduce construction noise impacts to a less-than-significant level.

## **Operational Noise**

Eastern Neighborhoods PEIR Mitigation Measure F-5 addresses impacts related to individual projects that include uses that would be expected to generate noise levels in excess of ambient noise in the project vicinity. The proposed project would construct nine residential units with no accessory vehicle parking, which would not cause noise levels to increase above ambient noise levels in the project vicinity. Therefore Mitigation Measure F-5 would not apply to the proposed project.

The proposed project would be subject to the following interior noise standards, which are described for informational purposes. The California Building Standards Code (Title 24) establishes uniform noise insulation standards. The Title 24 acoustical requirement for residential structures is incorporated into Section 1207 of the San Francisco Building Code and requires these structures be designed to prevent the intrusion of exterior noise so that the noise level with windows closed, attributable to exterior sources, shall not exceed 45 dBA in any habitable room. In compliance with Title 24, DBI would review the final building plans to ensure that the building wall, floor/ceiling, and window assemblies meet Title 24 acoustical requirements. If determined necessary by DBI, a detailed acoustical analysis of the exterior wall and window assemblies may be required.

Additionally, the proposed project would be subject to the Noise Regulations Relating to Residential Uses Near Places of Entertainment (Ordinance 70-15, effective June 19, 2015). The intent of these regulations is to address noise conflicts between residential uses in noise critical areas, such as in proximity to highways and other high-volume roadways, railroads, rapid transit lines, airports, nighttime entertainment venues or industrial areas. In accordance with the adopted regulations, residential structures to be located where the day-night average sound level (Ldn) or community noise equivalent level (CNEL) exceeds 60 decibels shall require an acoustical analysis with the application of a building permit showing that the proposed design would limit exterior noise to 45 decibels in any habitable room. Furthermore, the regulations require the Planning Department and Planning Commission to consider the compatibility of uses when approving residential uses adjacent to or near existing permitted places of entertainment and take all reasonably available means through the City's design review and approval processes to ensure that the design of new residential development projects take into account the needs and interests of both the places of entertainment and the future residents of the new development.

The project site is not located within an airport land use plan area, within two miles of a public airport, or in the vicinity of a private airstrip. Therefore, topics 12e and f from the CEQA Guidelines, Appendix G is not applicable.

For the above reasons, the proposed project would not result in significant noise impacts that were not identified in the Eastern Neighborhoods PEIR.

Тор	ics:	Significant Impact Peculiar to Project or Project Site	Significant Impact not Identified in PEIR	Significant Impact due to Substantial New Information	No Significant Impact not Previously Identified in PEIR
6.	AIR QUALITY—Would the project:				
a)	Conflict with or obstruct implementation of the applicable air quality plan?				$\boxtimes$
b)	Violate any air quality standard or contribute substantially to an existing or projected air quality violation?				$\boxtimes$
c)	Result in a cumulatively considerable net increase of any criteria pollutant for which the project region is non-attainment under an applicable federal, state, or regional ambient air quality standard (including releasing emissions which exceed quantitative thresholds for ozone precursors)?				
d)	Expose sensitive receptors to substantial pollutant concentrations?				$\boxtimes$
e)	Create objectionable odors affecting a substantial number of people?				$\boxtimes$

The Eastern Neighborhoods PEIR identified potentially significant air quality impacts resulting from construction activities and impacts to sensitive land uses<sup>25</sup> as a result of exposure to elevated levels of diesel particulate matter (DPM) and other toxic air contaminants (TACs). The Eastern Neighborhoods PEIR identified four mitigation measures that would reduce these air quality impacts to less-than-significant levels and stated that with implementation of identified mitigation measures, the Area Plan would be consistent with the Bay Area 2005 Ozone Strategy, the applicable air quality plan at that time. All other air quality impacts were found to be less than significant.

Eastern Neighborhoods PEIR Mitigation Measure G-1 addresses air quality impacts during construction, and PEIR Mitigation Measures G-3 and G-4 address proposed uses that would emit DPM and other TACs.<sup>26</sup>

### **Construction Dust Control**

Eastern Neighborhoods PEIR Mitigation Measure G-1 Construction Air Quality requires individual projects involving construction activities to include dust control measures and to maintain and operate construction equipment so as to minimize exhaust emissions of particulates and other pollutants. The San Francisco Board of Supervisors subsequently approved a series of amendments to the San Francisco Building and Health Codes, generally referred to as the Construction Dust Control Ordinance (Ordinance 176-08, effective July 30, 2008). The intent of the Construction Dust Control Ordinance is to reduce the quantity of fugitive dust generated during site preparation, demolition, and construction work in order to protect the health of the general public and of on-site workers, minimize public nuisance complaints, and to avoid orders to stop work by DBI. Project-related construction activities would result in construction

<sup>25</sup> The Bay Area Air Quality Management District (BAAQMD) considers sensitive receptors as: children, adults or seniors occupying or residing in: 1) residential dwellings, including apartments, houses, condominiums, 2) schools, colleges, and universities, 3) daycares, 4) hospitals, and 5) senior care facilities. BAAQMD, Recommended Methods for Screening and Modeling Local Risks and Hazards, May 2011, page 12.

<sup>&</sup>lt;sup>26</sup> The Eastern Neighborhoods PEIR also includes Mitigation Measure G-2, which has been superseded by Health Code Article 38, as discussed below, and is no longer applicable.

dust, primarily from ground-disturbing activities. In compliance with the Construction Dust Control Ordinance, the project sponsor and contractor responsible for construction activities at the project site would be required to control construction dust on the site through a combination of watering disturbed areas, covering stockpiled materials, street and sidewalk sweeping and other measures.

The regulations and procedures set forth by the San Francisco Dust Control Ordinance would ensure that construction dust impacts would not be significant. These requirements supersede the dust control provisions of PEIR Mitigation Measure G-1. Therefore, the portion of PEIR Mitigation Measure G-1 Construction Air Quality that addresses dust control is no longer applicable to the proposed project.

#### Criteria Air Pollutants

While the Eastern Neighborhoods PEIR determined that at a program-level the Eastern Neighborhoods Rezoning and Area Plans would not result in significant regional air quality impacts, the PEIR states that "Individual development projects undertaken in the future pursuant to the new zoning and area plans would be subject to a significance determination based on the BAAQMD's quantitative thresholds for individual projects."<sup>27</sup> The BAAQMD's CEQA Air Quality Guidelines (Air Quality Guidelines) provide screening criteria<sup>28</sup> for determining whether a project's criteria air pollutant emissions would violate an air quality standard, contribute to an existing or projected air quality violation, or result in a cumulatively considerable net increase in criteria air pollutants. Pursuant to the Air Quality Guidelines, projects that meet the screening criteria do not have a significant impact related to criteria air pollutants. Criteria air pollutant emissions during construction and operation of the proposed project would meet the Air Quality Guidelines screening criteria. Specifically, the proposed project, at nine dwelling units, falls below the construction screening criteria (240 dwelling units) and operational screening criteria (494 dwelling units) for a mid-rise apartment building. Further, the proposed project does not involve any of the following construction-related activities: demolition; simultaneous occurrence of more than two construction phases; simultaneous construction of more than one land use type; extensive site preparation; and extensive material transport requiring a considerable amount of haul truck activity. Therefore, the project would not have a significant impact related to criteria air pollutants, and a detailed air quality assessment is not required.

## **Health Risk**

Since certification of the PEIR, San Francisco Board of Supervisors approved a series of amendments to the San Francisco Building and Health Codes, generally referred to as the Enhanced Ventilation Required for Urban Infill Sensitive Use Developments or Health Code, Article 38 (Ordinance 224-14, amended December 8, 2014)(Article 38). The purpose of Article 38 is to protect the public health and welfare by establishing an Air Pollutant Exposure Zone and imposing an enhanced ventilation requirement for all urban infill sensitive use development within the Air Pollutant Exposure Zone. The Air Pollutant Exposure Zone as defined in Article 38 are areas that, based on modeling of all known air pollutant sources, exceed health protective standards for cumulative PM2.5 concentration, cumulative excess cancer risk, and incorporates health vulnerability factors and proximity to freeways. Projects within the Air Pollutant Exposure Zone require special consideration to determine whether the project's activities would

<sup>&</sup>lt;sup>27</sup> San Francisco Planning Department, Eastern Neighborhood's Rezoning and Area Plans Final Environmental Impact Report (page 346), <a href="http://www.sf-planning.org/Modules/ShowDocument.aspx?documentid=4003">http://www.sf-planning.org/Modules/ShowDocument.aspx?documentid=4003</a>, accessed June 4, 2014.

<sup>&</sup>lt;sup>28</sup> Bay Area Air Quality Management District, CEQA Air Quality Guidelines, updated May 2011. See pp. 3-2 to 3-3.

expose sensitive receptors to substantial air pollutant concentrations or add emissions to areas already adversely affected by poor air quality.

#### Construction

The project site is not located within an identified Air Pollutant Exposure Zone. Therefore, the ambient health risk to sensitive receptors from air pollutants is not considered substantial and the remainder of Mitigation Measure G-1 that requires the minimization of construction exhaust emissions is not applicable to the proposed project.

# **Siting New Sources**

The proposed project would not be expected to generate 100 trucks per day or 40 refrigerated trucks per day. Therefore, Eastern Neighborhoods PEIR Mitigation Measure G-3 is not applicable. In addition, the proposed project would not include any sources (e.g., back-up diesel generator) that would emit DPM or other TACs. Therefore, Eastern Neighborhoods PEIR Mitigation Measure G-4 is not applicable and impacts related to siting new sources of pollutants would be less than significant.

#### Conclusion

For the above reasons, none of the Eastern Neighborhoods PEIR air quality mitigation measures are applicable to the proposed project and the project would not result in significant air quality impacts that were not identified in the PEIR.

		Significant Impact Peculiar to Project or	Significant Impact not	Significant Impact due to Substantial New	No Significant Impact not Previously
Top	olcs:	Project Site	Identified in PEIR	Information	Identified in PEIR
7.	GREENHOUSE GAS EMISSIONS— Would the project:				
a)	Generate greenhouse gas emissions, either directly or indirectly, that may have a significant impact on the environment?				
b)	Conflict with any applicable plan, policy, or regulation of an agency adopted for the purpose of reducing the emissions of greenhouse gases?				$\boxtimes$

The Eastern Neighborhoods PEIR assessed the GHG emissions that could result from rezoning of the East SoMa (South of Market) Area Plan under the three rezoning options. The Eastern Neighborhoods Rezoning Options A, B, and C are anticipated to result in GHG emissions on the order of 4.2, 4.3 and 4.5 metric tons of CO<sub>2</sub>E<sup>29</sup> per service population,<sup>30</sup> respectively. The Eastern Neighborhoods PEIR concluded

<sup>&</sup>lt;sup>29</sup> CO<sub>2</sub>E, defined as equivalent carbon dioxide, is a quantity that describes other greenhouse gases in terms of the amount of carbon dioxide that would have an equal global warming potential.

<sup>30</sup> Memorandum from Jessica Range to Environmental Planning staff, Greenhouse Gas Analyses for Community Plan Exemptions in Eastern Neighborhoods, April 20, 2010. This memorandum provides an overview of the GHG analysis conducted for the Eastern Neighborhoods PEIR and provides an analysis of the emissions using a service population (equivalent of total number of residents and employees) metric.

that the resulting GHG emissions from the three options analyzed in the Eastern Neighborhoods Area Plans would be less than significant. No mitigation measures were identified in the PEIR.

The BAAQMD has prepared guidelines and methodologies for analyzing GHGs. These guidelines are consistent with CEQA Guidelines Sections 15064.4 and 15183.5, which address the analysis and determination of significant impacts from a proposed project's GHG emissions and allow for projects that are consistent with an adopted GHG reduction strategy to conclude that the project's GHG impact is less than significant. San Francisco's *Strategies to Address Greenhouse Gas Emissions*<sup>31</sup> presents a comprehensive assessment of policies, programs, and ordinances that collectively represent San Francisco's GHG reduction strategy in compliance with the BAAQMD and CEQA guidelines. These GHG reduction actions have resulted in a 23.3 percent reduction in GHG emissions in 2012 compared to 1990 levels,<sup>32</sup> exceeding the year 2020 reduction goals outlined in the BAAQMD's 2010 Clean Air Plan,<sup>33</sup> Executive Order S-3-05,<sup>34</sup> and Assembly Bill 32 (also known as the Global Warming Solutions Act).<sup>35,36</sup> In addition, San Francisco's GHG reduction goals are consistent with, or more aggressive than, the long-term goals established under Executive Orders S-3-05<sup>37</sup> and B-30-15.<sup>38,39</sup> Therefore, projects that are consistent with San Francisco's GHG Reduction Strategy would not result in GHG emissions that would have a significant effect on the environment and would not conflict with state, regional, and local GHG reduction plans and regulations.

The proposed project would merge two vacant lots and construct nine residential units (five one-bedroom units and four two-bedroom units) with no accessory vehicle parking spaces. This would increase the intensity of use of the project site by a maximum of 41 occupants. Therefore, the proposed project would contribute to annual long-term increases in GHGs associated with residential operations that result in an increase in energy use, water use, wastewater treatment, and solid waste disposal. Construction activities would also result in temporary increases in GHG emissions.

The proposed project would be subject to regulations adopted to reduce GHG emissions as identified in the GHG reduction strategy. As discussed below, compliance with the applicable regulations would

<sup>&</sup>lt;sup>31</sup> San Francisco Planning Department, Strategies to Address Greenhouse Gas Emissions in San Francisco, November 2010, http://sfmea.sfplanning.org/GHG\_Reduction\_Strategy.pdf, accessed March 3, 2016.

<sup>32</sup> ICF International, Technical Review of the 2012 Community-wide Inventory for the City and County of San Francisco, January 21, 2015.

<sup>33</sup> Bay Area Air Quality Management District, Clean Air Plan, September 2010, <a href="http://www.baaqmd.gov/plans-and-climate/air-quality-plans/current-plans">http://www.baaqmd.gov/plans-and-climate/air-quality-plans/current-plans</a>, accessed March 3, 2016.

<sup>34</sup> Office of the Governor, Executive Order S-3-05, June 1, 2005, https://www.gov.ca.gov/news.php?id=1861, accessed March 3, 2016.

<sup>&</sup>lt;sup>35</sup> California Legislative Information, Assembly Bill 32, September 27, 2006, <a href="http://www.leginfo.ca.gov/pub/05-06/bill/asm/ab">http://www.leginfo.ca.gov/pub/05-06/bill/asm/ab</a> 0001-0050/ab 32 bill 20060927 chaptered.pdf, accessed March 3, 2016.

<sup>36</sup> Executive Order S-3-05, Assembly Bill 32, and the Bay Area 2010 Clean Air Plan set a target of reducing GHG emissions to below 1990 levels by year 2020.

<sup>&</sup>lt;sup>37</sup> Executive Order S-3-05 sets forth a series of target dates by which statewide emissions of GHGs need to be progressively reduced, as follows: by 2010, reduce GHG emissions to 2000 levels (approximately 457 million MTCO<sub>2</sub>E); by 2020, reduce emissions to 1990 levels (approximately 427 million MTCO<sub>2</sub>E); and by 2050 reduce emissions to 80 percent below 1990 levels (approximately 85 million MTCO<sub>2</sub>E).

<sup>38</sup> Office of the Governor, Executive Order B-30-15, April 29, 2015, <a href="https://www.gov.ca.gov/news.php?id=18938">https://www.gov.ca.gov/news.php?id=18938</a>, accessed March 3, 2016. Executive Order B-30-15 sets a state GHG emissions reduction goal of 40 percent below 1990 levels by the year 2030.

<sup>&</sup>lt;sup>39</sup> San Francisco's GHG reduction goals are codified in Section 902 of the Environment Code and include: (i) by 2008, determine City GHG emissions for year 1990; (ii) by 2017, reduce GHG emissions by 25 percent below 1990 levels; (iii) by 2025, reduce GHG emissions by 40 percent below 1990 levels; and by 2050, reduce GHG emissions by 80 percent below 1990 levels.

<sup>&</sup>lt;sup>40</sup> Intensity of use (maximum occupancy for the residential use) was calculated in accordance with 2016 California Building Code, Part 2, Volume 1, Chapter 10, Section 1004 Occupant Load, <a href="http://www.bsc.ca.gov/codes.aspx">http://www.bsc.ca.gov/codes.aspx</a>, accessed May 4, 2017.

reduce the project's GHG emissions related to transportation, energy use, waste disposal, wood burning, and use of refrigerants.

Compliance with the City's bicycle parking requirements would reduce the proposed project's transportation-related emissions. These regulations reduce GHG emissions from single-occupancy vehicles by promoting the use of alternative transportation modes with zero or lower GHG emissions on a per capita basis.

The proposed project would be required to comply with the energy efficiency requirements of the City's Green Building Code and Water Conservation and Irrigation ordinances, which would promote energy and water efficiency, thereby reducing the proposed project's energy-related GHG emissions.<sup>41</sup>

The proposed project's waste-related emissions would be reduced through compliance with the City's Recycling and Composting Ordinance, Construction and Demolition Debris Recovery Ordinance, and Green Building Code requirements. These regulations reduce the amount of materials sent to a landfill, reducing GHGs emitted by landfill operations. These regulations also promote reuse of materials, conserving their embodied energy<sup>42</sup> and reducing the energy required to produce new materials.

Compliance with the City's Street Tree Planting requirements would serve to increase carbon sequestration. Regulations requiring low-emitting finishes would reduce volatile organic compounds (VOCs).<sup>43</sup> Thus, the proposed project was determined to be consistent with San Francisco's GHG reduction strategy.<sup>44</sup>

Therefore, the proposed project's GHG emissions would not conflict with state, regional, and local GHG reduction plans and regulations. Furthermore, the proposed project is within the scope of the development evaluated in the PEIR and would not result in impacts associated with GHG emissions beyond those disclosed in the PEIR. For the above reasons, the proposed project would not result in significant GHG emissions that were not identified in the Eastern Neighborhoods PEIR and no mitigation measures are necessary.

Тор	ics:	Significant Impact Peculiar to Project or Project Site	Significant Impact not Identified in PEIR	Significant Impact due to Substantial New Information	No Significant Impact not Previously Identified in PEIR
8.	WIND AND SHADOW—Would the project:				
a)	Alter wind in a manner that substantially affects public areas?				$\boxtimes$
b)	Create new shadow in a manner that substantially affects outdoor recreation facilities or other public areas?		^		$\boxtimes$

<sup>41</sup> Compliance with water conservation measures reduce the energy (and GHG emissions) required to convey, pump and treat water required for the project.

<sup>&</sup>lt;sup>42</sup> Embodied energy is the total energy required for the extraction, processing, manufacture and delivery of building materials to the building site.

<sup>43</sup> While not a GHG, VOCs are precursor pollutants that form ground level ozone. Increased ground level ozone is an anticipated effect of future global warming that would result in added health effects locally. Reducing VOC emissions would reduce the anticipated local effects of global warming.

<sup>44</sup> San Francisco Planning Department, Greenhouse Gas Analysis: Compliance Checklist for 225-227 Shipley Street, May 11, 2017.

#### Wind

Based upon the experience of the Planning Department in reviewing wind analyses and expert opinion on other projects, it is generally (but not always) the case that projects under 80 feet in height do not have the potential to generate significant wind impacts. Although the proposed 45-foot-tall building (55-foot-tall including penthouse) would be taller than the immediately adjacent buildings, it would be similar in height to existing buildings in the surrounding area. For the above reasons, the proposed project is not anticipated to cause significant impacts related to wind that were not identified in the Eastern Neighborhoods PEIR.

### Shadow

Planning Code Section 295 generally prohibits new structures above 40 feet in height that would cast additional shadows on open space that is under the jurisdiction of the San Francisco Recreation and Park Commission between one hour after sunrise and one hour before sunset, at any time of the year, unless that shadow would not result in a significant adverse effect on the use of the open space. Under the Eastern Neighborhoods Rezoning and Area Plans, sites surrounding parks could be redeveloped with taller buildings without triggering Section 295 of the Planning Code because certain parks are not subject to Section 295 of the Planning Code (i.e., under jurisdiction of departments other than the Recreation and Parks Department or privately owned). The Eastern Neighborhoods PEIR could not conclude if the rezoning and community plans would result in less-than-significant shadow impacts because the feasibility of complete mitigation for potential new shadow impacts of unknown proposals could not be determined at that time. Therefore, the PEIR determined shadow impacts to be significant and unavoidable. No mitigation measures were identified in the PEIR.

The proposed project would construct a 45-foot-tall building (55-foot-tall including penthouse); therefore, the Planning Department prepared a preliminary shadow fan analysis to determine whether the project would have the potential to cast new shadow on nearby parks and open spaces.<sup>45</sup> The shadow fan confirmed that no new shadows would be cast on any Section 295 properties or publically accessible open spaces.

The proposed project would, however, shade portions of nearby streets and sidewalks and private property at times within the project vicinity. Shadows upon streets and sidewalks would not exceed levels commonly expected in urban areas and would be considered a less-than-significant effect under CEQA. Although occupants of nearby property may regard the increase in shadow as undesirable, the limited increase in shading of private properties as a result of the proposed project would not be considered a significant impact under CEQA.

For the above reasons, the proposed project would not result in significant impacts related to shadow that were not identified in the Eastern Neighborhoods PEIR.

<sup>45</sup> San Francisco Planning Department, Shadow Fan: 225-227 Shipley Street (2016-000601ENV), May 9, 2017.

Topics:		Significant Impact Peculiar to Project or Project Site	Significant Impact not Identified in PEIR	Significant Impact due to Substantial New Information	No Significant Impact not Previously Identified in PEIR
9.	RECREATION—Would the project:				
a)	Increase the use of existing neighborhood and regional parks or other recreational facilities such that substantial physical deterioration of the facilities would occur or be accelerated?				
b)	Include recreational facilities or require the construction or expansion of recreational facilities that might have an adverse physical effect on the environment?				
c)	Physically degrade existing recreational resources?				$\boxtimes$

The Eastern Neighborhoods PEIR concluded that implementation of the Eastern Neighborhoods Rezoning and Area Plans would not result in substantial or accelerated deterioration of existing recreational resources or require the construction or expansion of recreational facilities that may have an adverse effect on the environment. No mitigation measures related to recreational resources were identified in the Eastern Neighborhoods PEIR. However, the PEIR identified Improvement Measure H-1: Support for Upgrades to Existing Recreation Facilities. This improvement measure calls for the City to implement funding mechanisms for an ongoing program to repair, upgrade and adequately maintain park and recreation facilities to ensure the safety of users.

As part of the Eastern Neighborhoods adoption, the City adopted impact fees for development in Eastern Neighborhoods that goes towards funding recreation and open space. Since certification of the PEIR, the voters of San Francisco passed the 2012 San Francisco Clean and Safe Neighborhood Parks Bond providing the Recreation and Parks Department an additional \$195 million to continue capital projects for the renovation and repair of parks, recreation, and open space assets. This funding is being utilized for improvements and expansion to Garfield Square, South Park, Potrero Hill Recreation Center, Warm Water Cove Park, and Pier 70 Parks Shoreline within the Eastern Neighborhoods Plan area. The impact fees and the 2012 San Francisco Clean and Safe Neighborhood Parks Bond are funding measures similar to that described in PEIR Improvement Measure H-1: Support for Upgrades to Existing Recreation Facilities.

An update of the Recreation and Open Space Element (ROSE) of the General Plan was adopted in April 2014. The amended ROSE provides a 20-year vision for open spaces in the City. It includes information and policies about accessing, acquiring, funding, and managing open spaces in San Francisco. The amended ROSE identifies areas within the Eastern Neighborhoods Plan area for acquisition and the locations where new open spaces and open space connections should be built, consistent with PEIR Improvement Measure H-2: Support for New Open Space; two of these open spaces, Daggett Park and the as of yet unnamed park at 17th and Folsom streets, opened in 2017. In addition, the amended ROSE identifies the role of both the Better Streets Plan (refer to "Transportation" section for description) and the Green Connections Network in open space and recreation. Green Connections are special streets and paths that connect people to parks, open spaces, and the waterfront, while enhancing the ecology of the street environment. Six routes identified within the Green Connections Network cross the Eastern Neighborhoods Plan area: Mission to Peaks (Route 6); Noe Valley to Central Waterfront (Route 8), a

portion of which has been conceptually designed; Tenderloin to Potrero (Route 18); Downtown to Mission Bay (Route 19); Folsom, Mission Creek to McLaren (Route 20); and Shoreline (Route 24).

Furthermore, the Planning Code requires a specified amount of new usable open space (either private or common) for each new residential unit. Some developments are also required to provide privately owned, publicly accessible open spaces. The Planning Code open space requirements would help offset some of the additional open space needs generated by increased residential population to the project area.

As the proposed project would not degrade recreational facilities and is consistent with the development density established under the Eastern Neighborhoods Rezoning and Area Plans, there would be no additional impacts on recreation beyond those analyzed in the Eastern Neighborhoods PEIR.

Тор	ilcs:	Significant Impact Peculiar to Project or Project Site	Significant Impact not Identified in PEIR	Significant impact due to Substantial New Information	No Significant Impact not Previously Identified in PEIR
10	UTILITIES AND SERVICE SYSTEMS—Would the project:				
a)	Exceed wastewater treatment requirements of the applicable Regional Water Quality Control Board?				
b)	Require or result in the construction of new water or wastewater treatment facilities or expansion of existing facilities, the construction of which could cause significant environmental effects?				
c)	Require or result in the construction of new storm water drainage facilities or expansion of existing facilities, the construction of which could cause significant environmental effects?				
d)	Have sufficient water supply available to serve the project from existing entitlements and resources, or require new or expanded water supply resources or entitlements?				
e)	Result in a determination by the wastewater treatment provider that would serve the project that it has inadequate capacity to serve the project's projected demand in addition to the provider's existing commitments?				
f)	Be served by a landfill with sufficient permitted capacity to accommodate the project's solid waste disposal needs?				
g)	Comply with federal, state, and local statutes and regulations related to solid waste?				

The Eastern Neighborhoods PEIR determined that the anticipated increase in population would not result in a significant impact to the provision of water, wastewater collection and treatment, and solid waste collection and disposal. No mitigation measures were identified in the PEIR.

Since certification of the PEIR, the San Francisco Public Utilities Commission (SFPUC) adopted the 2010 Urban Water Management Plan (UWMP) in June 2011. The UWMP update includes city-wide demand projections to the year 2035, compares available water supplies to meet demand and presents water

demand management measures to reduce long-term water demand. Additionally, the UWMP update includes a discussion of the conservation requirement set forth in Senate Bill 7 passed in November 2009 mandating a statewide 20% reduction in per capita water use by 2020. The UWMP includes a quantification of the SFPUC's water use reduction targets and plan for meeting these objectives. The UWMP projects sufficient water supply in normal years and a supply shortfall during prolonged droughts. Plans are in place to institute varying degrees of water conservation and rationing as needed in response to severe droughts.

In addition, the SFPUC is in the process of implementing the Sewer System Improvement Program, which is a 20-year, multi-billion dollar citywide upgrade to the City's sewer and stormwater infrastructure to ensure a reliable and seismically safe system. The program includes planned improvements that will serve development in the Eastern Neighborhoods Plan area including at the Southeast Treatment Plant, the Central Bayside System, and green infrastructure projects, such as the Mission and Valencia Green Gateway.

As the proposed project is consistent with the development density established under the Eastern Neighborhoods Rezoning and Area Plans, there would be no additional impacts on utilities and service systems beyond those analyzed in the Eastern Neighborhoods PEIR.

	PUBLIC SERVICES—Would the project:	Significant Impact Peculiar to Project or Project Site	Significant Impact not Identified in PEIR	Significant Impact due to Substantial New Information	No Significant Impact not Previously Identified in PEIR
a)	Result in substantial adverse physical impacts associated with the provision of, or the need for, new or physically altered governmental facilities, the construction of which could cause significant environmental impacts, in order to maintain acceptable service ratios, response times, or other performance objectives for any public services such as fire protection, police protection, schools, parks, or other services?				

The Eastern Neighborhoods PEIR determined that the anticipated increase in population would not result in a substantial adverse physical impacts associated with the provision of or need for new or physically altered public services, including fire protection, police protection, and public schools. No mitigation measures were identified in the PEIR.

As the proposed project is consistent with the development density established under the Eastern Neighborhoods Rezoning and Area Plans, the project would not result in new or substantially more severe impacts on the physical environment associated with the provision of public services beyond those analyzed in the Eastern Neighborhoods PEIR.

Тор	ics:	Significant Impact Peculiar to Project or Project Site	Significant Impact not Identified in PEIR	Significant Impact due to Substantial New Information	No Significant Impact not Previously Identified in PEIR
12.	BIOLOGICAL RESOURCES—Would the project:				
a)	Have a substantial adverse effect, either directly or through habitat modifications, on any species identified as a candidate, sensitive, or special-status species in local or regional plans, policies, or regulations, or by the California Department of Fish and Game or U.S. Fish and Wildlife Service?				
b) .	Have a substantial adverse effect on any riparian habitat or other sensitive natural community identified in local or regional plans, policies, regulations or by the California Department of Fish and Game or U.S. Fish and Wildlife Service?				
c)	Have a substantial adverse effect on federally protected wetlands as defined by Section 404 of the Clean Water Act (including, but not limited to, marsh, vernal pool, coastal, etc.) through direct removal, filling, hydrological interruption, or other means?				
d)	Interfere substantially with the movement of any native resident or migratory fish or wildlife species or with established native resident or migratory wildlife corridors, or impede the use of native wildlife nursery sites?				
e)	Conflict with any local policies or ordinances protecting biological resources, such as a tree preservation policy or ordinance?				
f)	Conflict with the provisions of an adopted Habitat Conservation Plan, Natural Community Conservation Plan, or other approved local, regional, or state habitat conservation plan?				

As discussed in the Eastern Neighborhoods PEIR, the Eastern Neighborhoods Plan area is in a developed urban environment that does not provide native natural habitat for any rare or endangered plant or animal species. There are no riparian corridors, estuaries, marshes, or wetlands in the Plan Area that could be affected by the development anticipated under the Area Plan. In addition, development envisioned under the Eastern Neighborhoods Area Plan would not substantially interfere with the movement of any resident or migratory wildlife species. For these reasons, the PEIR concluded that implementation of the Area Plan would not result in significant impacts on biological resources, and no mitigation measures were identified.

The project site is located within the East SoMa (South of Market) Plan Area of the Eastern Neighborhoods Area Plan and therefore, does not support habitat for any candidate, sensitive or special status species. As such, implementation of the proposed project would not result in significant impacts to biological resources not identified in the Eastern Neighborhoods PEIR.

Topics:		Significant Impact Peculiar to Project or Project Site	Significant Impact not Identified in PEIR	Significant Impact due to Substantial New Information	No Significant Impact not Previously Identified in PEIR
13.	GEOLOGY AND SOILS—Would the project:				
a)	Expose people or structures to potential substantial adverse effects, including the risk of loss, injury, or death involving:				
	i) Rupture of a known earthquake fault, as delineated on the most recent Alquist-Priolo Earthquake Fault Zoning Map issued by the State Geologist for the area or based on other substantial evidence of a known fault? (Refer to Division of Mines and Geology Special Publication 42.)				
	ii) Strong seismic ground shaking?				$\boxtimes$
	iii) Seismic-related ground failure, including liquefaction?				
	iv) Landslides?				$\boxtimes$
b)	Result in substantial soil erosion or the loss of topsoil?				
c)	Be located on geologic unit or soil that is unstable, or that would become unstable as a result of the project, and potentially result in onor off-site landslide, lateral spreading, subsidence, liquefaction, or collapse?				$\boxtimes$
d)	Be located on expansive soil, as defined in Table 18-1-B of the Uniform Building Code, creating substantial risks to life or property?				
e)	Have soils incapable of adequately supporting the use of septic tanks or alternative wastewater disposal systems where sewers are not available for the disposal of wastewater?				⊠
f)	Change substantially the topography or any unique geologic or physical features of the site?				$\boxtimes$

The Eastern Neighborhoods PEIR concluded that implementation of the Plan would indirectly increase the population that would be subject to an earthquake, including seismically induced ground-shaking, liquefaction, and landslides. The PEIR also noted that new development is generally safer than comparable older development due to improvements in building codes and construction techniques. Compliance with applicable codes and recommendations made in project-specific geotechnical analyses would not eliminate earthquake risks, but would reduce them to an acceptable level, given the seismically active characteristics of the Bay Area. Thus, the PEIR concluded that implementation of the Plan would not result in significant impacts with regard to geology, and no mitigation measures were identified in the Eastern Neighborhoods PEIR.

A geotechnical report was prepared for the proposed project, which included a detailed site reconnaissance and subsurface exploration of the project site.<sup>46</sup> The subsurface exploration included test

SAN FRANCISCO
PLANNING DEPARTMENT

35

<sup>46</sup> Kevin O'Connor, Inc., Geotechnical Investigation: 225 Shipley Street, San Francisco, California, September 9, 2017.

boring to a depth of 52 feet below grade. The findings and recommendations of the report are summarized below.

The project site at 225-227 Shipley Street is underlain by six inches of top soil followed by seven to eight feet of loose to medium-dense sand fill followed by approximately 40 feet of Bay Mud (saturated, soft sandy elastic silt). At 52 feet below grade, drilling was refused when very hard clay with traces of highly fractured sandstone was encountered. At approximately nine feet below grade, groundwater was observed. The project site is located approximately 12.5 kilometers (km) from the San Andreas Fault and 17 km from the Hayward Fault; there are other minor, inactive faults located in the project vicinity. The project site is located within a liquefaction zone, but not within a landslide zone.<sup>47</sup>

The state Seismic Hazards Mapping Act of 1990 (Public Resources Code [PRC] Sections 2690 to 2699.6) was enacted to identify and map seismic hazard zones in order for cities and counties to encourage land use management policies and regulations to reduce and mitigate those seismic hazards to protect public safety. PRC Section 2697 requires that prior to approval of a project within a seismic hazard zone, cities and counties shall require a geotechnical report defining and delineating seismic hazard on the site. In conjunction with these provisions in the Public Resources Code, California Code of Regulations (CCR) Title 14, Section 3724, specifies that a project located in a state seismic hazard zone shall be approved only when the nature and severity of the seismic hazards at the site have been evaluated in a geotechnical report and appropriate mitigation measures have been proposed. As stated above, the project site is located within a liquefaction hazard zone and would be subject to these requirements.

Given the geotechnical conditions of the project site, the geotechnical report concluded that construction of the proposed building is feasible provided that the recommendations detailed within the report are incorporated into the project plans and specifications and implemented during construction. The report recommends that the proposed building be supported by a steel-reinforced concrete mat slab on existing site soil that is improved by injecting grout piers, measuring approximately 3 feet in diameter, in a five-to ten-foot grid pattern to an approximate depth of 15 feet. In addition, the report indicates that the existing neighboring residences may need to be temporarily supported to accommodate construction, depending on the depth of their foundations, and advises that monitoring points be installed on the adjacent structures and the subject property and monitored according to the schedule outlined in the report. Construction of the proposed project would require excavation to a maximum depth of two feet below ground surface (bgs) and the removal of approximately 100 cubic yards of soil. The project sponsor would be required to adhere to the recommendations described in the geotechnical report (or subsequent geotechnical reports) as described below.

The proposed project is required to comply with the San Francisco Building Code, which establishes minimum standards to provide adequate safety of new construction in the City. In particular, Chapter 18 of the California Building Code, Soils and Foundations, provides the parameters for geotechnical investigations and structural considerations in the selection, design and installation of foundation systems to support the loads from the structure above. Section 1803 sets forth the basis and scope of geotechnical investigations conducted. Section 1804 specifies considerations for excavation, grading and fill to protect adjacent structures and prevent destabilization of slopes due to erosion and/or drainage. In particular, Section 1804.1, Excavation near foundations, requires that adjacent foundations be protected against a reduction in lateral support as a result of project excavation. This is typically accomplished by

<sup>&</sup>lt;sup>47</sup> San Francisco Planning Department, EP ArcMap: Landslide Hazard Zone and Liquefaction Hazard Zone GIS layers, accessed June 5, 2017.

underpinning or protecting said adjacent foundations from detrimental lateral or vertical movement, or both. Section 1807 specifies requirements for foundation walls, retaining walls, and embedded posts and poles to ensure stability against overturning, sliding, and excessive pressure, and water lift including seismic considerations. Sections 1808 (foundations), 1809 (shallow foundations), and 1810 (deep foundations) specify requirements for foundations systems such that the allowable bearing capacity of the soil is not exceeded and differential settlement is minimized based on the most unfavorable loads specified in Chapter 16, Structural, for the structure's seismic design category and soil classification at the project site. DBI will review the project-specific geotechnical report during its review of the building permit for the project. In addition, DBI may require additional site specific soils report(s) through the building permit application process, as needed.

The DBI requirement for a geotechnical report and review of the building permit application pursuant to DBI's implementation of the Building Code as well as the requirements under the Seismic Hazards Mapping Act of 1990 would ensure that the proposed project would have no significant impacts related to soils, seismic or other geological hazards.

In light of the above, the proposed project would not result in a significant effect related to seismic and geologic hazards. Therefore, the proposed project would not result in significant impacts related to geology and soils that were not identified in the Eastern Neighborhoods PEIR, and no mitigation measures are necessary.

Торі	cs:	Significant Impact Peculiar to Project or Project Site	Significant Impact not Identified in PEIR	Significant Impact due to Substantial New Information	No Significant Impact not Previously Identified in PEIR
14.	HYDROLOGY AND WATER QUALITY—Would the project:				
a)	Violate any water quality standards or waste discharge requirements?				$\boxtimes$
b)	Substantially deplete groundwater supplies or interfere substantially with groundwater recharge such that there would be a net deficit in aquifer volume or a lowering of the local groundwater table level (e.g., the production rate of pre-existing nearby wells would drop to a level which would not support existing land uses or planned uses for which permits have been granted)?		. 🗆		
c)	Substantially alter the existing drainage pattern of the site or area, including through the alteration of the course of a stream or river, in a manner that would result in substantial erosion or siltation on- or off-site?				
d)	Substantially alter the existing drainage pattern of the site or area, including through the alteration of the course of a stream or river, or substantially increase the rate or amount of surface runoff in a manner that would result in flooding on- or off- site?				
e) ·	Create or contribute runoff water which would exceed the capacity of existing or planned stormwater drainage systems or provide substantial additional sources of polluted runoff?				
f)	Otherwise substantially degrade water quality?				$\boxtimes$

Тор	vics:	Significant Impact Peculiar to Project or Project Site	Significant Impact not Identified in PEIR	Significant Impact due to Substantial New Information	No Significant Impact not Previously Identified in PEIR
g)	Place housing within a 100-year flood hazard area as mapped on a federal Flood Hazard Boundary or Flood Insurance Rate Map or other authoritative flood hazard delineation map?				
h)	Place within a 100-year flood hazard area structures that would impede or redirect flood flows?				
i)	Expose people or structures to a significant risk of loss, injury or death involving flooding, including flooding as a result of the failure of a levee or dam?				⊠
j)	Expose people or structures to a significant risk of loss, injury or death involving inundation by seiche, tsunami, or mudflow?				$\boxtimes$

The Eastern Neighborhoods PEIR determined that the anticipated increase in population would not result in a significant impact on hydrology and water quality, including the combined sewer system and the potential for combined sewer outflows. No mitigation measures were identified in the PEIR.

The project site consists of two vacant lots with approximately 75 percent impervious surface coverage (remains of the concrete foundation from the previous structures). The proposed project would result in approximately 75 percent of impervious surface coverage. As a result, the proposed project would not increase storm water runoff.

Areas located on fill or bay mud can subside to a point at which the sewers do not drain freely during a storm (and sometimes during dry weather) and there can be backups or flooding near these streets and sewers. The proposed project falls within an area in the City prone to flooding during storms, especially where ground stories are located below an elevation of 0.0 City Datum or, more importantly, below the hydraulic grade line or water level of the sewer.

The City has implemented a review process to avoid flooding problems caused by the relative elevation of the structure to the hydraulic grade line in the sewers. Applicants for building permits for either new construction, change of use (Planning) or change of occupancy (Building Inspection), or for major alterations or enlargements are referred to the San Francisco Public Utilities Commission (SFPUC) for a determination of whether the project would result in ground-level flooding during storms. The side sewer connection permits for these projects need to be reviewed and approved by the SFPUC at the beginning of the review process for all permit applications submitted to the Planning Department, the Department of Building Inspection, or the Office of Community Infrastructure and Investment (OCII). The SFPUC and/or its delegate (Public Works, Hydraulics Section) will review the permit application and comment on the proposed application and the potential for flooding during wet weather. Requirements may include provision of a pump station for the sewage flow, raised elevation of entryways, and/or special sidewalk construction and the provision of deep gutters.

As required, the sponsor for the proposed project would coordinate a review with SFPUC in order to determine if the project would result in ground-level flooding during storms and will incorporate any

required design measures, as applicable. Therefore, the project would result in a less-than-significant impact on wastewater systems.

Therefore, the proposed project would not result in any significant impacts related to hydrology and water quality that were not identified in the Eastern Neighborhoods PEIR.

Торі	ics:		Significant Impact Peculiar to Project or Project Site	Significant Impact not Identified in PEIR	Significant Impact due to Substantial New Information	No Significant Impact not Previously Identified in PEIR
15.	HAZARDS AND HAZARDO MATERIALS—Would the p					
a)	Create a significant hazard to the environment through the routine tr or disposal of hazardous materials?	ansport, use,				
b)	Create a significant hazard to the environment through reasonably upset and accident conditions release of hazardous material environment?	foreseeable nvolving the				
c)	Emit hazardous emissions or hand or acutely hazardous materials, so waste within one-quarter mile of a proposed school?	ubstances, or				$\boxtimes$
d)	Be located on a site which is included hazardous materials sites compiled Government Code Section 65962 result, would it create a significant public or the environment?	d pursuant to 5 and, as a				
e)	For a project located within an airn plan or, where such a plan he adopted, within two miles of a pul public use airport, would the projes safety hazard for people residing the project area?	not been blic airport or ct result in a				
f)	For a project within the vicinity airstrip, would the project result hazard for people residing or we project area?	in a safety				$\boxtimes$
g)	Impair implementation of or physic with an adopted emergency respe emergency evacuation plan?					
h)	Expose people or structures to a s of loss, injury, or death involving fire					$\boxtimes$

The Eastern Neighborhoods PEIR noted that implementation of any of the proposed project's rezoning options would encourage construction of new development within the project area. The PEIR found that there is a high potential to encounter hazardous materials during construction activities in many parts of the project area because of the presence of 1906 earthquake fill, previous and current land uses associated with the use of hazardous materials, and known or suspected hazardous materials cleanup cases. However, the PEIR found that existing regulations for facility closure, Under Storage Tank (UST) closure,

and investigation and cleanup of soil and groundwater would ensure implementation of measures to protect workers and the community from exposure to hazardous materials during construction.

## **Hazardous Building Materials**

The Eastern Neighborhoods PEIR determined that future development in the Plan Area may involve demolition or renovation of existing structures containing hazardous building materials. Some building materials commonly used in older buildings could present a public health risk if disturbed during an accident or during demolition or renovation of an existing building. Hazardous building materials addressed in the PEIR include asbestos, electrical equipment such as transformers and fluorescent light ballasts that contain PCBs or di (2 ethylhexyl) phthalate (DEHP), fluorescent lights containing mercury vapors, and lead-based paints. Asbestos and lead based paint may also present a health risk to existing building occupants if they are in a deteriorated condition. If removed during demolition of a building, these materials would also require special disposal procedures. The Eastern Neighborhoods PEIR identified a significant impact associated with hazardous building materials including PCBs, DEHP, and mercury and determined that that Mitigation Measure L-1: Hazardous Building Materials, as outlined below, would reduce effects to a less-than-significant level. The proposed development does not include demolition of an existing building. Therefore, Mitigation Measure L-1 would not apply to the proposed project.

## Soil and Groundwater Contamination

Since certification of the PEIR, Article 22A of the Health Code, also known as the Maher Ordinance, was expanded to include properties throughout the City where there is potential to encounter hazardous materials, primarily industrial zoning districts, sites with industrial uses or underground storage tanks, sites with historic bay fill, and sites in close proximity to freeways or underground storage tanks. The over-arching goal of the Maher Ordinance is to protect public health and safety by requiring appropriate handling, treatment, disposal and when necessary, remediation of contaminated soils that are encountered in the building construction process. Projects that disturb 50 cubic yards or more of soil that are located on sites with potentially hazardous soil or groundwater within Eastern Neighborhoods Plan area are subject to this ordinance.

The project site is located within the Expanded Maher Area,<sup>48</sup> which means it is known or suspected to contain contaminated soil and/or groundwater. In addition, the proposed project would disturb more than 50 cubic yards of soil (proposed excavation equals 100 cubic yards) and introduce a sensitive use (residential use). Therefore, the proposed project must comply with the Maher Ordinance. The Maher Ordinance, which is administered and overseen by the Department of Public Health (DPH), requires the project sponsor to retain the services of a qualified professional to prepare a *phase I environmental site assessment (ESA)* that meets the requirements of Health Code Section 22.A.6.

The phase I ESA would determine the potential for site contamination and level of exposure risk associated with the project. Based on that information, the project sponsor may be required to conduct soil and/or groundwater sampling and analysis. Where such analysis reveals the presence of hazardous substances in excess of state or federal standards, the project sponsor is required to submit a site

SAN FRANCISCO
PLANNING DEPARTMENT

<sup>48</sup> San Francisco Planning Department, Expanded Maher Area, March 2015, <a href="http://www.sf-planning.org/ftp/files/publications-reports/library-of-cartography/Maher%20Map.pdf">http://www.sf-planning.org/ftp/files/publications-reports/library-of-cartography/Maher%20Map.pdf</a>, accessed June 7, 2017.

mitigation plan (SMP) to the DPH or other appropriate state or federal agency(ies), and to remediate any site contamination in accordance with an approved SMP prior to the issuance of any building permit.

Accordingly, the project sponsor had a phase I ESA prepared to assess the potential for site contamination.<sup>49</sup> The phase I ESA determined that the project site is not included on any list compiled pursuant to California Government Code Section 65962.5.<sup>50</sup> However, it identified evidence of a Recognized Environmental Condition (REC) associated with the property as well as other environmental concerns, including the prior use of the property as a machine shop, and recommended that soil and groundwater sampling (exploratory borings) be conducted at the site to determine the extent of migration of contaminants of concern from off-site sources and to evaluate the impacts of the site's former use as a machine shop.<sup>51</sup>

In compliance with the Maher Ordinance, the project sponsor has submitted a Maher Ordinance Application and phase I ESA to DPH.<sup>52</sup> DPH reviewed the phase I ESA and determined that the project sponsor would be required to submit a *phase II ESA* work plan in accordance with the subsurface sampling methodology described in article 22A, section 22A.7.<sup>53</sup> The proposed project would be required to submit the phase II ESA and remediate any potential soil and/or groundwater contamination in accordance with Article 22A of the Health Code. Therefore, the proposed project would not result in any significant impacts related to hazardous materials that were not identified in the Eastern Neighborhoods PEIR.

Тор	ics:	Significant Impact Peculiar to Project or Project Site	Significant Impact not Identified in PEIR	Significant Impact due to Substantial New Information	No Significant Impact not Previously Identified in PEIR
16.	. MINERAL AND ENERGY RESOURCES—Would the project:				
a)	Result in the loss of availability of a known mineral resource that would be of value to the region and the residents of the state?				$\boxtimes$
b)	Result in the loss of availability of a locally important mineral resource recovery site delineated on a local general plan, specific plan or other land use plan?				
c)	Encourage activities which result in the use of large amounts of fuel, water, or energy, or use these in a wasteful manner?				

The Eastern Neighborhoods PEIR determined that the Area Plan would facilitate the construction of both new residential units and commercial buildings. Development of these uses would not result in the use of large amounts of fuel, water, or energy in a wasteful manner or in the context of energy use throughout

<sup>&</sup>lt;sup>49</sup> PIERS Environmental Services, Phase I Environmental Site Assessment Report for 225-227 Shipley Street, San Francisco, California, November 2015.

<sup>&</sup>lt;sup>50</sup> Ibid., pp. 2-25.

<sup>&</sup>lt;sup>51</sup> *Ibid.*, pp.4-5.

<sup>52</sup> Department of Public Health, Maher Ordinance Application: 225 Shipley Street, San Francisco, California, January 9, 2017.

<sup>53</sup> Bernardo, Josuwa, Senior Environmental Health Inspector, Department of Public Health, Environmental Health, letter correspondence with Kieran Buckley, 225-227 Shipley Street property owner, August 17, 2017.

the City and region. The energy demand for individual buildings would be typical for such projects and would meet, or exceed, current state and local codes and standards concerning energy consumption, including Title 24 of the California Code of Regulations enforced by DBI. The Plan Area does not include any natural resources routinely extracted and the rezoning does not result in any natural resource extraction programs. Therefore, the Eastern Neighborhoods PEIR concluded that implementation of the Area Plan would not result in a significant impact on mineral and energy resources. No mitigation measures were identified in the PEIR.

As the proposed project is consistent with the development density established under the Eastern Neighborhoods Rezoning and Area Plans, there would be no additional impacts on mineral and energy resources beyond those analyzed in the Eastern Neighborhoods PEIR.

Тор	oics:	Significant Impact Peculiar to Project or Project Site	Significant Impact not Identified in PEIR	Significant Impact due to Substantial New Information	No Significant Impact not Previously Identified in PEIR
17	. AGRICULTURE AND FOREST RESOURCES:—Would the project:				
a)	Convert Prime Farmland, Unique Farmland, or Farmland of Statewide Importance, as shown on the maps prepared pursuant to the Farmland Mapping and Monitoring Program of the California Resources Agency, to non-agricultural use?				
b)	Conflict with existing zoning for agricultural use, or a Williamson Act contract?			. 🗆	
c)	Conflict with existing zoning for, or cause rezoning of, forest land (as defined in Public Resources Code Section 12220(g)) or timberland (as defined by Public Resources Code Section 4526)?				
d)	Result in the loss of forest land or conversion of forest land to non-forest use?				
e)	Involve other changes in the existing environment which, due to their location or nature, could result in conversion of Farmland to non-agricultural use or forest land to non-forest use?				. 🛮

The Eastern Neighborhoods PEIR determined that no agricultural resources exist in the Area Plan; therefore the rezoning and community plans would have no effect on agricultural resources. No mitigation measures were identified in the PEIR. The Eastern Neighborhoods PEIR did not analyze the effects on forest resources.

As the proposed project is consistent with the development density established under the Eastern Neighborhoods Rezoning and Area Plans, there would be no additional impacts on agriculture and forest resources beyond those analyzed in the Eastern Neighborhoods PEIR.

## **MITIGATION MEASURES**

## Project Mitigation Measure 1: Accidental Discovery (Implementing PEIR Mitigation Measure J-2)

The following mitigation measure is required to avoid any potential adverse effect from the proposed project on accidentally discovered buried or submerged historical resources as defined in *CEQA Guidelines* Section 15064.5(a) and (c). The project sponsor shall distribute the Planning Department archeological resource "ALERT" sheet to the project prime contractor; to any project subcontractor (including demolition, excavation, grading, foundation, pile driving, etc. firms); or utilities firm involved in soils disturbing activities within the project site. Prior to any soils disturbing activities being undertaken each contractor is responsible for ensuring that the "ALERT" sheet is circulated to all field personnel including, machine operators, field crew, pile drivers, supervisory personnel, etc. The project sponsor shall provide the Environmental Review Officer (ERO) with a signed affidavit from the responsible parties (prime contractor, subcontractor(s), and utilities firm) to the ERO confirming that all field personnel have received copies of the Alert Sheet.

Should any indication of an archeological resource be encountered during any soils disturbing activity of the project, the project Head Foreman and/or project sponsor shall immediately notify the ERO and shall immediately suspend any soils disturbing activities in the vicinity of the discovery until the ERO has determined what additional measures should be undertaken.

If the ERO determines that an archeological resource may be present within the project site, the project sponsor shall retain the services of an archaeological consultant from the pool of qualified archaeological consultants maintained by the Planning Department archaeologist. The archeological consultant shall advise the ERO as to whether the discovery is an archeological resource, retains sufficient integrity, and is of potential scientific/historical/cultural significance. If an archeological resource is present, the archeological consultant shall identify and evaluate the archeological resource. The archeological consultant shall make a recommendation as to what action, if any, is warranted. Based on this information, the ERO may require, if warranted, specific additional measures to be implemented by the project sponsor.

Measures might include: preservation in situ of the archeological resource; an archaeological monitoring program; or an archeological testing program. If an archeological monitoring program or archeological testing program is required, it shall be consistent with the Environmental Planning (EP) division guidelines for such programs. The ERO may also require that the project sponsor immediately implement a site security program if the archeological resource is at risk from vandalism, looting, or other damaging actions.

The project archeological consultant shall submit a Final Archeological Resources Report (FARR) to the ERO that evaluates the historical significance of any discovered archeological resource and describing the archeological and historical research methods employed in the archeological monitoring/data recovery program(s) undertaken. Information that may put at risk any archeological resource shall be provided in a separate removable insert within the final report.

Copies of the Draft FARR shall be sent to the ERO for review and approval. Once approved by the ERO, copies of the FARR shall be distributed as follows: California Archaeological Site Survey Northwest Information Center (NWIC) shall receive one (1) copy and the ERO shall receive a copy of the transmittal of the FARR to the NWIC. The Environmental Planning division of the Planning Department shall

SAN FRANCISCO
PLANNING DEPARTMENT

receive one bound copy, one unbound copy and one unlocked, searchable PDF copy on CD of the FARR along with copies of any formal site recordation forms (CA DPR 523 series) and/or documentation for nomination to the National Register of Historic Places/California Register of Historical Resources. In instances of high public interest or interpretive value, the ERO may require a different final report content, format, and distribution than that presented above.

## Project Mitigation Measure 2: Construction Noise (Implementing PEIR Mitigation Measure F-2)

The project sponsor(s) shall develop a set of site-specific noise attenuation measures under the supervision of a qualified acoustical consultant. Prior to commencing construction, a plan for such measures shall be submitted to the Department of Building Inspection to ensure that maximum feasible noise attenuation will be achieved. These attenuation measures shall include as many of the following control strategies as feasible:

- Erect temporary plywood noise barriers around a construction site, particularly where a site adjoins noise-sensitive uses;
- Utilize noise control blankets on a building structure as the building is erected to reduce noise emission from the site;
- Evaluate the feasibility of noise control at the receivers by temporarily improving the noise reduction capability of adjacent buildings housing sensitive uses;
- Monitor the effectiveness of noise attenuation measures by taking noise measurements; and
- Post signs on-site pertaining to permitted construction days and hours and complaint procedures and who to notify in the event of a problem, with telephone numbers listed.



## SAN FRANCISCO PLANNING DEPARTMENT

## Agreement to Implement Mitigation Measure(s)

1650 Mission St.

Suite 400 San Francisco, CA 94103-2479

Reception:

Fax:

Planning Information:

415.558.6378

415.558.6409

415.558.6377

Case No.: 2016-000601ENV

Project Title: 225-227 Shipley Street

BPA Nos: 201512316246

Zoning: MUR (Mixed Use Residential) District

45-X Height and Bulk District

Block/Lot: 3753/098 and 3753/099

Lot Size: 3,750 square feet or 0.09 acres (combined lots)

Project Sponsor: William Pashelinsky, (415) 379-3676

Lead Agency: San Francisco Planning Department

Staff Contact: Jennifer McKellar – 415 575-8754

## **MITIGATION MEASURES**

Please refer to the attached Mitigation Monitoring and Reporting Program for 225-227 Shipley Street, dated September 26, 2017, for further detail on requirements.

- Project Mitigation Measure 1: Procedures for Accidental Discovery of Archeological Resources (Implementing Eastern Neighborhoods PEIR Mitigation Measure J-2)
- Project Mitigation Measure 2: Construction Noise (Implementing Eastern Neighborhoods PEIR Mitigation Measure F-2)

I agree to implement the above mitigation measure(s) as a condition of project approval

Property Owner or Legal Agent Signature

Date

## MONITORING AND REPORTING PROGRAM

	Monitoring	Schedule
	Monitoring/Reporting	Responsibility
Mitigation	Action and	Schedule
	Implementation	Responsibility

additional measures should be undertaken.

Adopted Mitigation Measures

within the project site, the project sponsor shall retain the services of If an warranted. Based on this information, the ERO may require, if If the ERO determines that an archeological resource may be present an archaeological consultant from the pool of qualified archaeological consultants maintained by the Planning Department archaeologist. The archeological consultant shall advise the ERO as to whether the discovery is an archeological resource, retains sufficient integrity, and archeological resource is present, the archeological consultant shall identify and evaluate the archeological resource. The archeological consultant shall make a recommendation as to what action, if any, is warranted, specific additional measures to be implemented by the is of potential scientific/historical/cultural significance. project sponsor.

Measures might include: preservation in situ of the archeological resource; an archaeological monitoring program; or an archeological archeological testing program is required, it shall be consistent with the Environmental Planning (EP) division guidelines for such programs. The ERO may also require that the project sponsor immediately implement a site security program if the archeological resource is at risk from vandalism, looting, or other damaging testing program. If an archeological monitoring program or actions. The project archeological consultant shall submit a Final Archeological Resources Report (FARR) to the ERO that evaluates the

	Monitoring/Reporting	Responsibility
Mitigation	Action and	Schedule
	Implementation	Responsibility
		Adopted Mitigation Measures

Monitoring Schedule

historical significance of any discovered archeological resource and describing the archeological and historical research methods employed in the archeological monitoring/data recovery program(s) undertaken. Information that may put at risk any archeological resource shall be provided in a separate removable insert within the final report.

Copies of the Draft FARR shall be sent to the ERO for review and approval. Once approved by the ERO, copies of the FARR shall be distributed as follows: California Archaeological Site Survey Northwest Information Center (NWIC) shall receive one (1) copy and the ERO shall receive a copy of the transmittal of the FARR to the NWIC. The Environmental Planning division of the Planning Department shall receive one bound copy, one unbound copy and one unlocked, searchable PDF copy on CD of the FARR along with copies of any formal site recordation forms (CA DPR 523 series) and/or documentation for nomination to the National Register of Historic Places/California Register of Historical Resources. In instances of high public interest or interpretive value, the ERO may require a different final report content, format, and distribution than that presented above.

## MONITORING AND REPORTING PROGRAM

			TOTAL CITY OF	THE CHILL CHILL	L ALTA
		,	Mitigation		:
	Adopted Mitigation Measures	Implementation Responsibility	Action and Schedule	Monitoring/Reporting Responsibility	Monitoring Schedule
Prc	Project Mitigation Measure 2: Construction Noise (Implementing	Project sponsor/	Submit noise	Each Project Sponsor to	Considered
Eat	Eastern Neighborhoods PEIR Mitigation Measure F-2)	contractor(s)	attenuation	provide Planning	complete upon
			plan to the	Department with	receipt of final
Ţ	The project sponsor(s) shall develop a set of site-specific noise		Department	monthly reports during	monitoring report
att	attenuation measures under the supervision of a qualified acoustical		of Building	construction period.	at completion of
cor	consultant. Prior to commencing construction, a plan for such		Inspection		construction.
me	measures shall be submitted to the Department of Building		prior to start		
Ins	Inspection to ensure that maximum feasible noise attenuation will be		of demolition		,
ack	achieved. These attenuation measures shall include as many of the		or		
fol	following control strategies as feasible:		construction		
•	Erect temporary plywood noise barriers around a construction		activities		
	site, particularly where a site adjoins noise-sensitive uses;				
•	Utilize noise control blankets on a building structure as the		Submit		
	building is erected to reduce noise emission from the site;		monthly		
•	Evaluate the feasibility of noise control at the receivers by		reports to the		
	temporarily improving the noise reduction capability of adjacent		Planning		
	buildings housing sensitive uses;		Department		
•	Monitor the effectiveness of noise attenuation measures by taking		during		
	noise measurements; and		construction		
•	Post signs on-site pertaining to permitted construction days and		period		
	hours and complaint procedures and who to notify in the event				

of a problem, with telephone numbers listed.





## SAN FRANCISCO PLANNING DEPARTMENT

## Agreement to Implement Mitigation Measure(s)

Case No.:

2016-000601ENV

Project Title:

225-227 Shipley Street

BPA Nos:

201512316246

Zoning:

MUR (Mixed Use Residential) District

45-X Height and Bulk District

Block/Lot:

3753/098 and 3753/099

Lot Size:

3,750 square feet or 0.09 acres (combined lots)

Project Sponsor:

William Pashelinsky, (415) 379-3676 San Francisco Planning Department

Lead Agency: Staff Contact:

Jennifer McKellar - 415 575-8754

## **MITIGATION MEASURES**

Please refer to the attached Mitigation Monitoring and Reporting Program for 225-227 Shipley Street, dated September 26, 2017, for further detail on requirements.

- Project Mitigation Measure 1: Procedures for Accidental Discovery of Archeological Resources (Implementing Eastern Neighborhoods PEIR Mitigation Measure J-2)
- Project Mitigation Measure 2: Construction Noise (Implementing Eastern Neighborhoods PEIR Mitigation Measure F-2)

Lagree to implement the above mitigation measure(s) as a condition of project approval

Property Owner or Legal Agent S lature

www.sfplanning.org

Revised 10/5/12

1650 Mission St. Suite 400 San Francisco, CA 94103-2479

Reception: 415.558.6378

415.558.6409

Planning Information: 415.558.6377

	S	MONITORING	ONLICKING AND REPORTING PROGRAM	M
•		Mitigation		
	Implementation	Action and	Monitoring/Reporting	Monitoring
Adopted Mitigation Measures	Responsibility	Schedule	Responsibility	Schedule

Project Mitigation Measure 1: Procedures for Accidental Discovery Project	Project
of Archeological Resources (Implementing Eastern Neighborhoods archeold	archeolo
PEIR Mitigation Measure J-2)	consulta

etc. firms); or utilities firm involved in soils disturbing activities within the project site. Prior to any soils disturbing activities being undertaken each contractor is responsible for ensuring that the "ALERI" sheet is circulated to all field personnel including, machine operators, field crew, pile drivers, supervisory personnel, etc. The project sponsor shall provide the Environmental Review Officer (ERO) with a signed affidavit from the responsible parties (prime The following mitigation measure is required to avoid any potential adverse effect from the proposed project on accidentally discovered buried or submerged historical resources as defined in CEQA Guidelines Section 15064.5(a) and (c). The project sponsor shall distribute the Planning Department archeological resource "ALERT" sheet to the project prime contractor; to any project subcontractor (including demolition, excavation, grading, foundation, pile driving, contractor, subcontractor(s), and utilities firm) to the ERO confirming hat all field personnel have received copies of the Alert Sheet. Should any indication of an archeological resource be encountered during any soils disturbing activity of the project, the project Head Foreman and/or project sponsor shall immediately notify the ERO and shall immediately suspend any soils disturbing activities in the vicinity of the discovery until the ERO has determined what

construction activities disturbing and During soilssponsor/archeological consultant and ERO Project construction issuance of and during any permit disturbing activities for soilsctivities Prior to ant at the direction of the sponsor/ logical ERO

## MONITORING AND REPORTING PROGRAM

		Mitigation		
	Implementation	Action and	Monitoring/Reporting	Σ
Adopted Mitigation Measures	Responsibility	Schedule	Responsibility	<b>U</b> 3

Aonitoring Schedule

additional measures should be undertaken.

If the ERO determines that an archeological resource may be present within the project site, the project sponsor shall retain the services of an archaeological consultant from the pool of qualified archaeological consultants maintained by the Planning Department archaeological. The archeological consultant shall advise the ERO as to whether the discovery is an archeological resource, retains sufficient integrity, and is of potential scientific/historical/cultural significance. If an archeological resource is present, the archeological consultant shall identify and evaluate the archeological resource. The archeological consultant shall make a recommendation as to what action, if any, is warranted. Based on this information, the ERO may require, if warranted, specific additional measures to be implemented by the project sponsor.

Measures might include: preservation in situ of the archeological resource; an archaeological monitoring program; or an archeological testing program. If an archeological monitoring program or archeological testing program is required, it shall be consistent with the Environmental Planning (EP) division guidelines for such programs. The ERO may also require that the project sponsor immediately implement a site security program if the archeological resource is at risk from vandalism, looting, or other damaging actions.

The project archeological consultant shall submit a Final Archeological Resources Report (FARR) to the ERO that evaluates the

## MONITORING AND REPORTING PROGRAM

Action and Mitigation Schedule [mp]ementation Responsibility

Adopted Mitigation Measures

Monitoring/Reporting

Responsibility

Monitoring

Schedule

describing the archeological and historical research methods employed in the archeological monitoring/data recovery program(s) undertaken. Information that may put at risk any archeological historical significance of any discovered archeological resource and resource shall be provided in a separate removable insert within the final report.

approval. Once approved by the ERO, copies of the FARR shall be Copies of the Draft FARR shall be sent to the ERO for review and distributed as follows: California Archaeological Site Survey Northwest Information Center (NWIC) shall receive one (1) copy and he ERO shall receive a copy of the transmittal of the FARR to the NWIC. The Environmental Planning division of the Planning Department shall receive one bound copy, one unbound copy and one unlocked, searchable PDF copy on CD of the FARR along with Historic Places/California Register of Historical Resources. In instances of high public interest or interpretive value, the ERO may require a different final report content, format, and distribution than copies of any formal site recordation forms (CA DPR 523 series) and/or documentation for nomination to the National Register of that presented above.

PROGRAM		rting Monitoring	y Schedule	
MONITORING AND REPORTING PROGRAM		Monitoring/Reporting	Responsibility	
MONITORIN	Mitigation	Action and	Schedule	
		Implementation	Responsibility	
			Adopted Mitigation Measures	

Pr Ea	Project Mitigation Measure 2: Construction Noise (Implementing Eastern Neighborhoods PEIR Mitigation Measure F-2)	Project sponsor/ contractor(s)	Submit noise attenuation	Each Project Sponsor to provide Planning	Considered complete upon
Ë	The project sponsor(s) shall develop a set of site-specific noise		plan to the Department	Department with monthly reports during	receipt of final monitoring report
att	attenuation measures under the supervision of a qualified acoustical		of Building	construction period.	at completion of
9	consultant, Prior to commencing construction, a plan for such		Inspection	•	construction.
ШE	measures shall be submitted to the Department of Building	ŧ	prior to start		į
Ĭīs	Inspection to ensure that maximum feasible noise attenuation will be		of demolition		
act	achieved. These attenuation measures shall include as many of the		or		
fol	following control strategies as feasible:		construction		
•	Erect temporary plywood noise barriers around a construction		activities		
	site, particularly where a site adjoins noise-sensitive uses;				
•	Utilize noise control blankets on a building structure as the		Submit		
	building is erected to reduce noise emission from the site;		monthly		
•	Evaluate the feasibility of noise control at the receivers by		reports to the		
	temporarily improving the noise reduction capability of adjacent		Planning		
	buildings housing sensitive uses;		Department		
•	Monitor the effectiveness of noise attenuation measures by taking		during		
	noise measurements; and		construction		
•	Post signs on-site pertaining to permitted construction days and		period		

hours and complaint procedures and who to notify in the event

of a problem, with telephone numbers listed.