# Appendix 4.6A HRER (City), 1095 Connecticut Street (Potrero Terrace/Annex), July 15, 2011



MEMO

## **Historic Resource Evaluation Response**

Environmental Planner:

Rachel Schuett

(415) 575-9030

rachel.schuett@sfgov.org

Preservation Planner:

Matt Weintraub

(415) 575-6812

matt.weintraub@sfgov.org

Project Address:

1095 Connecticut Street (Potrero Terrace/Annex)

Block/Lot:

4167/004, 004A, 4220A, 4222A, 4285B, 4223/001

Case No.:

2010.0515E

Date of Review:

July 15, 2011 (Part I)

## PART I: HISTORIC RESOURCE EVALUATION BUILDING(S) AND PROPERTY DESCRIPTION

Potrero Terrace/Potrero Annex ("Potrero housing complex") is a mid-20th century public housing complex that includes a total of 61 separate buildings and 606 units on a sloping, hillside site that covers 24.84 total acres. The Potrero housing complex is identified by several street addresses, including 1095 Connecticut Street, which is the Administration Building. The Potrero housing complex was constructed in two phases: Potrero Terrace was built in 1941; and Potrero Annex was built in 1953-1954. The Potrero housing complex includes long rectangular buildings arranged in curvilinear rows on terraced building pads, and a similar curvilinear street pattern, which conform to the sloping topography of the site. Most buildings include two full levels at uphill elevations and three full levels at downhill elevations. Buildings are simple in design and display minimal architectural articulation or detail. Other site features include mature trees, concrete retaining walls, walkways and steps, and yards around and between buildings.

The Potrero housing complex is located on the south and southeast slopes of Potrero Hill, in southeast San Francisco. The housing complex site is bounded approximately by: 23<sup>rd</sup> Street to the north (with the northern boundary of Potrero Annex located at 22<sup>nd</sup> Street); Texas Street to the east; Wisconsin Street to the west (with the western boundary of Potrero Annex located at the eastern boundary of the Potrero Hill Recreation Center); and 25<sup>th</sup> and 26<sup>th</sup> Streets to the south. The housing complex site includes 6 separate, irregularly shaped City-owned parcels that range in area from 57,890 square feet to 245,695 square feet. Potrero Terrace includes parcels 4220A, 4222A, 4285B, and 4233/001. Potrero Annex includes parcels 4167/004 and 4167/004A.

The Potrero housing complex site is located within a RM-2 (Residential, Mixed, Moderate Density) Zoning District and a 40-X Height and Bulk District.

#### Potrero Terrace

The Potrero Terrace phase, constructed in 1941, consists of 38 separate buildings on 17.6 acres. It contains 469 units and the Administration Building (1095 Connecticut Street). Potrero Terrace forms the original and primary portion of the Potrero housing complex. The boundary of Potrero Terrace is mostly rectangular and regular in shape. The natural terrain of the site is bowl-shaped, which results from its location within a low valley on the south-facing slope of Potrero Hill. The Potrero Terrace complex is designed to conform to the natural contours of the sloping site, which minimized grading activities and results in the complex's distinctive feature of "terraces". The terraces are formed by buildings arranged end-to-end in rows that run across the bowl-shaped site. The terraces are located in a pattern of concentric, broken rings that wheel around the complex's focal point, the Administration Building at 25<sup>th</sup> and Connecticut Streets. The internal street circulation system fans out in a radial pattern from the centrally located Administration Building, through the terrace rings, to all corners of the Potrero Terrace complex. According to information provided by the Project Sponsor:

The most prominent feature in the project is the site topography. The buildings are set along contour lines while roads run up the slope. One contemporary SFHA [San Francisco Housing Authority] document focused much attention on the end result of this careful planning, saying the project had "[t]he aspect of a Mediterranean Hillside because of the view of the bay, the following of the contour lines, the simple form of the buildings, the [red] color of the tile roofs."

Potrero Terrace buildings are reinforced poured-in-place concrete construction, and feature hipped roofs with mission barrel tiles. Exterior concrete walls display expressed form board lines in horizontal patterns. Potrero Terrace buildings are accessed at both uphill and downhill primary elevations, which include regular rows of entrances with solid wood and/or hollow metal doors, and rectangular windows filled with wood, vinyl, and/or aluminum sash. The three-story (downhill) elevations also include balconies with metal railings at the second floors. The narrow side elevations include single entry doors, metal railings, and flat concrete awnings. Potrero Terrace contains three types of residential buildings in varying quantities, including: 5 type E buildings (each containing 8 units); 15 type F buildings (two subtypes each containing 10 or 11 units); and 18 type G buildings (three sub-types with varying window and door placements, each containing 15 units).

#### Potrero Annex

The Potrero Annex phase, constructed in 1953-1954, consists of 23 separate buildings on 7.24 acres. It contains 137 units, a Family Resource Center, and a childcare center. The Potrero Annex phase was constructed adjacent to and north of the original Potrero Terrace site, on an irregularly shaped site with very steep, somewhat uneven terrain on the east-facing slope of Potrero Hill. According to information provided by the Project Sponsor: "The SFHA described Potrero Annex's site as 'marginal land which perhaps otherwise would have laid undeveloped for many years' that was chosen because 'available sites were becoming increasingly difficult to find'." Development of the marginal site was accomplished by

<sup>&</sup>lt;sup>1</sup> Potrero Terrace, San Francisco, California, Historic Resource Evaluation, July 26, 2001, Carey & Co. Inc.

<sup>&</sup>lt;sup>2</sup> Potrero Annex, San Francisco, California, Historic Resource Evaluation, July 26, 2001, Carey & Co. Inc.

substantially altering the Annex site with cut-and-fill activities to create deeply stepped terraces, and by extending previously existing rows of buildings, pathways, and streets of Potrero Terrace onto the Annex site. Due to the constrained, very steep nature of the Annex site, it exhibits crowding and some irregular placement of buildings. Also, due to the Annex site's location on the opposite side of a valley crest that defines the original bowl-shaped site of Potrero Terrace, Potrero Annex is largely disconnected visually and spatially from Potrero Terrace.

Potrero Annex buildings are wood-frame construction with stucco-clad exteriors, slightly canted flat roofs and projecting eaves. The two-story (uphill, west-facing) elevations include single and paired entrances with solid wood and/or hollow metal doors and flat canopies, and a belt course between levels. The three-story (downhill, east-facing) elevations include rectangular windows filled with wood, vinyl, and/or aluminum sash, and wood balconies that are canted outward at second and third floors with exposed joists and closed rails. The narrow side elevations include balconies and steps that wrap around from the east-facing elevations. All 23 buildings in Potrero Annex are of the same type.

#### PRE-EXISTING HISTORIC RATING / SURVEY

In 2001, Carey & Co. Inc. produced 2 separate Historic Resource Evaluation (HRE) reports (see attached) for Potrero Terrace and Potrero Annex, at the request of the San Francisco Housing Authority (SFHA), in order to comply with Section 106 of the National Historic Preservation Act (NHPA). In the HRE reports, Carey & Co. concluded that Potrero Terrace and Potrero Annex, as separate properties, are not eligible for listing in the National Register of Historic Places.<sup>3</sup>

In 2009, CIRCA: Historic Property Development ("CIRCA") produced a single HRE report (see attached) for 15 separate SFHA properties, including Potrero Terrace and Potrero Annex, at the request of SFHA, in order to comply with the California Environmental Quality Act (CEQA), and to update previously completed evaluations of SFHA properties. In the HRE report, CIRCA concluded that Potrero Terrace and Potrero Annex as separate properties are not eligible for listing in the California Register of Historical Resources.<sup>4</sup>

In 2011, Carey & Co. produced a Landscape Integrity Analysis report (see attached) for the Potrero housing complex at the request of the San Francisco Planning Department, in order to augment previously completed evaluations of Potrero Terrace and Potrero Annex. In the Landscape Integrity Analysis report, Carey & Co. concluded that the separate landscape components of Potrero Terrace and Potrero Annex do not retain integrity.<sup>5</sup> Also in 2011, Carey & Co. provided a letter (see attached) that addressed new information for the Potrero housing complex that became available after previous

<sup>&</sup>lt;sup>3</sup> Potrero Terrace, San Francisco, California, Historic Resource Evaluation, July 26, 2001, Carey & Co. Inc.; and Potrero Annex, San Francisco, California, Historic Resource Evaluation, July 26, 2001, Carey & Co. Inc.

<sup>&</sup>lt;sup>4</sup> Historic Resources Evaluation Report, Evaluation Review and Update, Selected SFHA Properties, March 31, 2009, CIRCA: Historic Property Development.

<sup>&</sup>lt;sup>5</sup> Potrero Terrace and Potrero Annex Housing Project, Thomas Church and Douglas Baylis Landscape Design, San Francisco, California, Integrity Analysis, May 31, 2011, Carey & Co. Inc.

evaluations were completed in 2001, and that clarified applicable criteria for evaluating potential significance.<sup>6</sup>

This Historic Resource Evaluation Response (HRER) evaluates the Potrero housing complex as a single property comprised of two phases, Potrero Terrace and Potrero Annex. This HRER incorporates information from previously completed separate HRE reports for Potrero Terrace and Potrero Annex, as well as the previously completed Landscape Integrity Report for the Potrero housing complex (which includes separate assessments for Potrero Terrace and Potrero Annex).

According to the Planning Department's San Francisco Preservation Bulletin No. 16: City and County of San Francisco Planning Department CEQA Review Procedures for Historic Resources, the Potrero housing complex (consisting of Potrero Terrace and Potrero Annex) is considered to be a "Category B" property (Properties Requiring Further Consultation and Review) for the purposes of the Planning Department's California Environmental Quality Act (CEQA) review procedures due to age (constructed in 1941 and 1953-1954, and more than 50 years of age).

#### **NEIGHBORHOOD CONTEXT AND DESCRIPTION**

The Potrero housing complex is located on the south side of Potrero Hill, which is the "back-slope" of Potrero Hill in relation to downtown San Francisco, which is located several miles to the north. Immediately to the north and west of the Potrero housing complex, residential neighborhoods contain primarily individual wood-frame houses and flats located on south Potrero Hill. Immediately to the south and east of the Potrero housing complex, large-scale commercial and industrial properties, as well as some residential properties, occupy relatively flat lands at the base of south Potrero Hill. Also, nearby public uses consist of: the Potrero Hill Recreation Center (gymnasium/field house and public park), located directly north and west of the Potrero housing complex, at the top of Potrero Hill; Starr King Elementary School, located west of the Potrero housing complex, overlooking the residential neighborhoods and southwest slopes of Potrero Hill; and the Caleb G. Clarke Potrero Hill Health Center, located directly north of Starr King Elementary School. In some places, the prevailing rectilinear street grid of the area, overlaid upon steep natural topography, results in cut-and-fill sites, street switchbacks, and impassable, unimproved street segments.

The immediate area around the Potrero housing complex is eclectic in design and visual appearance. Properties located within the area do not exhibit a predominant architectural style or a cohesive historic character, and the majority of properties display varying levels of physical alterations to historic features and materials. Residential properties that are present in the area were constructed during various periods of time from the late 19th century and early 20th century to the contemporary era. They exhibit elements associated with a wide range of architectural styles such as: Queen Anne; Shingle; Craftsman; Edwardian; Period Revival; Modern; as well as vernacular property types that lack distinguishable styles. Typical residential properties include long narrow lots with buildings located at or near the front property lines,

<sup>&</sup>lt;sup>6</sup> Letter dated June 3, 2011, Carey & Co. Inc.

and with little or no side yards. Some older residential buildings are located at the backs of lots, and newer residential buildings may be constructed in front of them.

Large-scale commercial, industrial, and public uses that are present in the immediate area around the Potrero housing complex site were constructed during periods of time from the first half of the 20<sup>th</sup> century to the contemporary era. They generally occupy level sites on medium-size to large lots. Commercial, industrial, and public use properties are generally massive buildings constructed of brick, concrete, and/or steel, and they display mostly utilitarian forms and minimal architectural detail. Commercial/industrial properties, which are primarily warehouses, typically incorporate outdoor loading/storage/staging areas, parking areas, and/or access ways on site. Public properties, including a recreation center/park and a school, incorporate landscaped open spaces.

#### Brief History of the Area

The development history of south Potrero Hill, which contains the Potrero housing complex site, may be organized into the following general historical periods:

- Ohlone period, pre-1776. A Native American people, the Ohlone, occupied the San Francisco Peninsula during the pre-European contact era. For hundreds and perhaps thousands of years, the Ohlone lived in seasonal villages that ringed the bay, including near the creeks and shoreline that existed at the base of Potrero Hill (now filled). The Ohlone culture was dramatically changed and ultimately displaced by Europeans and Americans during the post-contact era, which largely obscures physical records of Ohlone history. No intact structures of pre-contact Ohlone origin are known to exist above current ground level in San Francisco.
- Hispanic period, 1776-1846. Starting with the establishment of a Spanish mission and colony in the current Mission District of San Francisco, and continuing through the period of Mexican California and the ranchos, Potrero Hill served as the Potrero Nuevo, or "new pasture". During the Spanish mission period, Ohlone "neophytes" at Mission Dolores constructed a low wall to demarcate the Potrero Nuevo, where mission cattle grazed. After the independent nation of Mexico dissolved the former Spanish mission's land holdings in 1834, Mexican ranchers continued the grazing tradition on the Potrero Nuevo, and they engaged in the lucrative international hide-and-tallow market. In 1844, Mexico granted exclusive use of the Potrero Nuevo to the de Haro family, whose patriarch was Francisco de Haro, an alcalde (mayor) of Yerba Buena Pueblo, which preceded the city of San Francisco. Except for construction of isolated adobe buildings and denuding of grasses by cattle, Potrero Hill continued in its natural state. No intact structures of Hispanic origin are known to exist above current ground level on Potrero Hill.
- Early American period, 1846-1906. Between U.S. expansion into California in 1846 and the Gold Rush that followed soon after, and the 1906 Earthquake and Fire, the north slopes of Potrero Hill developed considerably, while the south slopes remained difficult to access and develop. By 1850, American settler George Treat had fenced off Potrero Hill from the west (along the low wall that Ohlone neophytes had constructed to demarcate the Potrero Nuevo), and squatters gradually encroached onto the hill. For decades, the de Haro family pursued their legal claim to ownership of Potrero Nuevo, and final rejection of the de Haro claim by the U.S. cleared the way for full-

scale development. Filling of creeks and shoreline, installation of streetcar lines, and expansion of urban infrastructure occurred earlier near the north slopes of Potrero Hill, which were closest to the developing city of San Francisco. By the end of the 19th century, north Potrero Hill was occupied by growing residential neighborhoods, while the more remote south slopes remained sparsely developed and rural in character. Various occupants of Potrero Hill, which at that time was still located adjacent to waterfront, engaged in maritime occupations such as boat building, outfitting, and fishing. Typical properties of the period, which are extant on the south slopes of Potrero Hill, include modest wood-framed houses designed in National vernacular, Italianate, and Stick architectural styles.

- Post-Earthquake & Fire period, 1906-1920. Following the 1906 Earthquake and Fire that destroyed four-fifths of San Francisco (but did not affect Potrero Hill), a building boom occurred in all neighborhoods of San Francisco. The building boom resulted from the intense demand for housing created by hundreds of thousands of post-disaster refugees, many of whom did become permanently resettled until years after the disaster. The refugee/post-disaster population that gravitated to Potrero Hill was working-class in character. On the south slopes of Potrero Hill, the post-fire building boom is characterized primarily by extant wood-framed "workingman's" cottages, bungalows, and row-houses, built between 1906 and 1908 (the peak of the post-fire building boom) and designed in Queen Anne, Shingle, Craftsman, and Edwardian architectural styles, as well as vernacular forms that lack discernible styles. Some vernacular dwellings may have originated in U.S. Army relief camps, as mass-produced "refugee cottages" that were later acquired by private citizens, moved to new sites, and reoccupied as permanent housing. Also during this time, the nearby Bayshore Cut-off was completed in 1907, which provided greater access to the south base of Potrero Hill, and facilitated installation of railroads and commercial/industrial development in the area (as well as increased filling of creeks and shoreline).
- Early Modern period, 1920-1941. As the early 20th century unfolded, increasing widespread availability of personal automobiles and public infrastructure provided for much greater access to all areas of San Francisco, including the south slopes of Potrero Hill. Also, the rise of modern realtor-based housing practices resulted in widespread replication of standardized, economical dwelling types by realtors and contractors. Typical two-story houses designed for San Francisco's long narrow lots included full-height garages/basements at ground floors, and living rooms at raised "first" floors. Residential designs incorporated newer building practices such as plaster (stucco) facing, and newer styles such as Period Revival, Spanish Colonial Revival, and Modern (Deco/Streamline). On Potrero Hill, houses of the period tended to be individually built, rather than constructed as parts of large housing tracts, as occurred in other areas of San Francisco. The overall development pattern on south Potrero Hill remained semi-rural, and several streets remained unimproved in the area, even as new houses gradually filled in the blocks. During the Depression era, new private residential construction virtually ceased, and planning began for public housing projects.
- Late Modern period, 1941-1962. During the mid-20<sup>th</sup> century period, the south slopes of Potrero Hill were characterized primarily by consolidation and development of large sites for government and public uses. These included: the San Francisco Housing Authority's Potrero

Terrace public housing complex; "temporary" defense workers housing constructed by the government during World War II (structures no longer extant, but sites preserved as private open space); the Housing Authority's postwar extension of Potrero Terrace, the Potrero Annex; the Potrero Hill Recreation Center (gymnasium, field house, and park/open space); and Starr King Elementary School. Construction of these large projects involved preparation of sites by removal of earlier development, including relocation and/or demolition of private residences. Around the large project sites, private residential construction continued to fill in open lots within the neighborhoods, with flats and apartments predominating. Also during the period, large warehouses and facilities designed for truck traffic were constructed at the south base of Potrero Hill, near the major automobile thoroughfares of Bayshore Boulevard and Army (Cesar Chavez) Street, and railroad traffic and related uses diminished.

#### CEQA HISTORICAL RESOURCE(S) EVALUATION

Department staff finds that the subject property (the Potrero housing complex) is not a resource for the purposes of CEQA because it does not appear to be eligible for inclusion in the California Register of Historical Resources (California Register) as an individual historic resource or as a contributor to a historic district. To be considered a resource for the purposes of CEQA (and to be eligible for listing in the California Register), a property must be significant under the California Register criteria, and it must demonstrate integrity. While the Potrero housing complex appears to be individually significant under California Register Criterion 1 (Events), Criterion 2 (Persons), and Criterion 3 (Architecture), the Potrero housing complex does not appear to retain integrity due to cumulative physical changes to the property that have occurred, and that have adversely affected design, materials, workmanship, feeling, and association. The property does not appear to contribute to a historic district.

To assist in the evaluation of the subject property, the Project Sponsor has submitted the following reports:

- Potrero Terrace, San Francisco, California, Historic Resource Evaluation, July 26, 2001, Carey & Co. Inc.
- Department of Potrero Annex, San Francisco, California, Historic Resource Evaluation, July 26, 2001, Carey & Co. Inc.
- □ Historic Resources Evaluation Report, Evaluation Review and Update, Selected SFHA Properties, March 31, 2009, CIRCA: Historic Property Development.
- Design, San Francisco, California, Integrity Analysis, May 31, 2011, Carey & Co. Inc.

Staff has reviewed the reports. In addition, staff has conducted additional research and analysis, including site visits, in order to complete the evaluation of the property and the project.

Included is an evaluation of the subject property (Potrero housing complex), which is not eligible for the California Register of Historical Resources.

#### Step A: Significance

Under CEQA section 21084.1, a property qualifies as a historic resource if it is "listed in, or determined to be eligible for listing in, the California Register of Historical Resources." Properties that are included in a local register are also presumed to be historical resources for the purposes of CEQA. The fact that a resource is not listed in, or determined to be eligible for listing in, the California Register of Historical Resources or not included in a local register of historical resources, shall not preclude a lead agency from determining whether the resource may qualify as a historical resource under CEQA. (Please note: The Department's determination is made based on the Department's historical files on the property and neighborhood and additional research provided by the Project Sponsor.)

Based on evaluation of the subject property (the Potrero housing complex) according to the California Register criteria, Department staff finds that the Potrero housing complex (specifically, the Potrero Terrace phase) is individually significant under Criterion 1 (Events) and Criterion 3 (Architecture), and the Potrero housing complex has potential to be individually significant under Criterion 2 (Persons).

Included is an evaluation of the subject property (the Potrero housing complex), based on the following California Register criteria:

Criterion 1 - Event:	Xes	☐ No	Unable to determine
Criterion 2 - Persons:	$\boxtimes$ Yes	☐ No	Unable to determine
Criterion 3 - Architecture:	Xes	☐ No	Unable to determine
Criterion 4 - Information Potential:	Yes	⊠ No	Unable to determine
Potential Historic District:	Yes	No No	Unable to determine
Period of Significance:	1941 (Potrer	o Terrace)	

Criterion 1: It is associated with events that have made a significant contribution to the broad patterns of local or regional history, or the cultural heritage of California or the United States.

Based on a review of information provided by the Project Sponsor and located in the Planning Department's background files, the subject property (the Potrero housing complex) is determined to be eligible under California Register Criterion 1.

#### Potrero Terrace

The construction and occupation of Potrero Terrace as one of the first "super-block" public housing complexes in San Francisco, as well as the occupation of Potrero Terrace by World War II defense workers, were significant events in relation to the history of public housing development in San Francisco and nationwide. Potrero Terrace was one of only five public housing projects in San Francisco to be undertaken before World War II, and one of only three to be completed or partially occupied before December 1941 and to be reclassified as World War II defense worker housing. Of these latter three, Holly Courts (May 1940) is a "court plan" type that was the first completed public housing project located west of the Rocky Mountains; and Potrero Terrace (1941) and Sunnydale (1941) are the earliest

examples of larger "super-block" public housing projects in San Francisco. Of the two "super-block" projects (Potrero Terrace and Sunnydale), Sunnydale is larger and was constructed more rapidly. However, Potrero Terrace is more important in the history of public housing because it best exemplifies the federal government's very specific model for a "super-block" public housing project located on a hillside in a western U.S. city during the pre-World War II period, during which time only a few such housing projects were actually constructed. According to the 2001 Carey & Co. HRE report:

While design and construction of housing projects was the responsibility of local housing authorities, the federal government provided advice and guidance through "education" books or pamphlets. One such book, entitled *Design of Low-Rent Housing Projects: Planning the Site* (1939), described how designers could work with different types of topographic situations. In one example, the preferred scheme for 320 families "on a very steep site in a large western city" lays the buildings along the site contours but cuts the roads across them. The sketch in the book is practically identical to the site plan for Potrero Terrace [which was designed the same year that the book was published].<sup>8</sup>

Potrero Terrace is therefore determined to be eligible under California Register Criterion 1.

#### Potrero Annex

Unlike Potrero Terrace, Potrero Annex was not included in the original 11 public housing projects that were planned in San Francisco before World War II, nor was its construction more than a decade after Potrero Terrace was constructed as notable as that of other postwar public housing projects in San Francisco such as Ping Yuen. Potrero Annex was constructed on a marginal site that was developed by SFHA primarily because other sites for new development were scarce. Potrero Annex is a later, peripheral extension of the original Potrero Terrace complex, and Potrero Annex does not meet the specific design standards that are exemplified by Potrero Terrace.

Potrero Annex is therefore determined not to be eligible under California Register Criterion 1.

#### **Summary**

The subject property (the Potrero housing complex) is therefore determined to be eligible under California Register Criterion 1. This is because the Potrero Terrace phase, which forms the original and primary portion of the Potrero housing complex, is eligible under California Register Criterion 1, as one of the first public housing projects to be designed, constructed, and occupied in San Francisco, which contributed to a nationwide pattern of "super-block" public housing development. Also, Potrero Terrace was one of three prewar public housing complexes in San Francisco to be occupied by defense workers during World War II. The Potrero Annex phase, which is a later and smaller expansion of the original Potrero Terrace complex, and which was not occupied by wartime defense workers, is not individually

<sup>&</sup>lt;sup>7</sup> Historic Resources Evaluation Report, Evaluation Review and Update, Selected SFHA Properties, March 31, 2009, CIRCA: Historic Property Development.

<sup>&</sup>lt;sup>8</sup> Potrero Terrace, San Francisco, California, Historic Resource Evaluation, July 26, 2001, Carey & Co. Inc.

eligible under California Register Criterion 1, and may be considered to be a non-character-defining feature of Potrero Terrace in relation to Criterion 1.

Criterion 2: It is associated with the lives of persons important in our local, regional or national past.

Based on a review of information provided by the Project Sponsor and located in the Planning Department's background files, the subject property (the Potrero housing complex) is determined to be potentially eligible under California Register Criterion 2.

The Potrero housing complex is documented to include a housing unit (5 Turner Terrace in the Potrero Annex phase) where poet Allen Ginsberg lived and worked in the mid-1950s. According to *San Francisco's Potrero Hill*, published in 2005, a photograph of Ginsberg is accompanied by the following caption:

Poet Allen Ginsberg is seen here in 1955 typing (possibly the *Howl* manuscript) at Peter Orlovsky's apartment at 5 Turner Terrace, Potrero Terrace [Annex] Project. *Howl* changed the world's expectations of poetry and overcame censorship trials to become one of the most widely read poems of the century. (Photo by Peter Orlovsky; courtesy Department of Special Collections, Stanford University Libraries.)<sup>9</sup>

However, specific association of the housing unit at 5 Turner Terrace with the *Howl* manuscript is not confirmed. Also, according to National Register Bulletin #16, if significance is related to the productive life of a person, then the property must be one that best represents the person's historic contributions. In the case of poet Allen Ginsberg, *Howl* associations may be much stronger with other properties such as San Francisco's City Lights bookstore (extant), which published the poem, as well as other locations where the poem is documented to have been written, named, and/or read. Nonetheless, the possibility of significant association with poet Allen Ginsberg remains.

Also, the Potrero housing complex is documented to include a housing unit (144 Dakota Street in the Potrero Terrace phase) that was the childhood home of Kevin Starr, author and former State Librarian, from 1950 to 1955. However, according to National Register Bulletin #16, significance under National Register Criterion B (which is approximately equivalent to California Register Criterion 2) is usually required to be related to the productive life of a person, or to be one of last remaining examples if no examples related to the productive life remain. In the case of Kevin Starr, Potrero Terrace is related to the formative life of the person and not to the productive life, and examples that are related to the productive life of the person likely exist elsewhere, such at the State Capitol where State Librarian functions occur, and at other places that may be associated in specific ways with Starr's career as an author.

In addition, the Potrero housing complex may be associated with the lives of other important persons whose productive lives may have occurred in residence at the complex, which could not be determined by available information. This may be determined by further research that includes using primary sources of information such as SFHA records and/or Census records to identify historic residents of the Potrero

SAN FRANCISCO
PLANNING DEPARTMENT

<sup>&</sup>lt;sup>9</sup> San Francisco's Potrero Hill, 2005, Peter Linenthal, Abigail Johnston, and the Potrero Hill Archives Project (Images of America series by Arcadia Publishing).

<sup>10</sup>Ibid.

housing complex, and cross-referencing potentially thousands of listings with media archives, Internet searches, etc. to identify and evaluate potential significance. This research is beyond the scope of this HRER; therefore, potential significance is assumed under Criterion 2.

#### **Summary**

The subject property (the Potrero housing complex) is therefore determined to be potentially eligible under California Register Criterion 2. This is because a housing unit in the Potrero Annex phase may be associated with the productive life of an important person, poet Allen Ginsberg. Also, the Potrero housing complex may possibly be associated with the lives of other important persons whose productive lives may have occurred in residence at the complex.

Criterion 3: It embodies the distinctive characteristics of a type, period, region, or method of construction, or represents the work of a master, or possesses high artistic values.

Based on a review of information provided by the Project Sponsor and located in the Planning Department's background files, the subject property (the Potrero housing complex) is determined to be eligible under California Register Criterion 3.

#### Potrero Terrace

As noted under Criterion 1 (Events), Potrero Terrace embodies the federal government's very specific model for a "super-block" public housing project located on a hillside in a western U.S. city during the pre-World War II period, during which time only a few such housing projects were actually constructed. Potrero Terrace was designed in 1939 identically to an example plan released by the federal government the same year, which was "the preferred scheme for 320 families 'on a very steep site in a large western city' [that] lays the buildings along the site contours but cuts the roads across them." While Potrero Terrace actually exceeded the housing supply that was called for in the federal government's example by half, it did so while carefully following the design principles of "super-block" site planning that were characteristic of the period. According to the 2001 Carey & Co. HRE report:

For the most up-to-date ideas on public housing site planning, American designers looked to the "European planning and design philosophies"...[T]he English "superblock" was a large contiguous block of land, defined by multi-use roads along its edges but featuring small vehicle- or pedestrian-only pathways "indented into the periphery of the block"...Orientation toward sun and air flow was part of the German version of the super-block, *Zeilenbau*, in which parallel rows of buildings led to "[n]o closed courtyards, no traffic, no wasted pavement, and an open vista in two directions for every window and balcony." Despite topographical differences, Potrero Terrace [exemplified] super-block-type site planning...<sup>12</sup>

SAN FRANCISCO
PLANNING DEPARTMENT

11 of 21

<sup>&</sup>lt;sup>11</sup> Potrero Terrace, San Francisco, California, Historic Resource Evaluation, July 26, 2001, Carey & Co. Inc.

<sup>12</sup> Ibid.

Also, Potrero Terrace represents the work of masters in architecture. The complex was designed by three master architects: (1) Frederick C. Meyer, a Bay Area-based California architect who achieved greatest acclaim for his work on the San Francisco Civic Center with John Galen Howard and John Reid, Jr.; (2) Warren C. Perry, an Ecole des Beaux Arts-trained architect and Director of the School of Architecture at the University of California, Berkeley; and (3) John Bakewell, Jr., a Bernard Maybeck student, Ecole des Beaux Arts-trained architect, and longtime partner of Arthur Brown, Jr. In addition, the landscape of Potrero Terrace was designed by Bay Area-based, modern landscape pioneer architect Thomas D. Church. According to the 2011 Carey & Co. Landscape Integrity Report:

Church's simple, low-maintenance design for Potrero Terrace intended to soften and humanize the relentlessly rectilinear rows of the large public housing development...Church's design for the Potrero Terrace Housing Project was consistent with his broader body of work and used combinations of trees, hedges and ground cover to create pleasant spaces that worked with the architecture...Church combined formal hedges to define parking and living spaces, with informal clusters of trees...located in the open spaces...At various locations the hedges were supposed to be arranged in curlicues. All of the trees and plants were of the hearty, low-maintenance type that bloomed in red, white, yellow, and blue during the spring. The plants were not deciduous, so they always offered a textured landscape in various shades of green.<sup>13</sup>

In addition, Potrero Terrace is significant because it displays high artistic values as a successful example of a mid-20th century, "Mediterranean Hillside" public housing complex. The physically integrated complex of terraced buildings, streets, pathways, and plantings was constructed in a radial plan on the large, bowl-shaped site, in a way that embraces the natural topography, controls erosion, and minimized cut-and-fill activities. This results in an orderly, visually connected complex that fans outward from a central location (the Administration Building), and that incorporates rows of regularly spaced, low-slung buildings located on terraced pads across the hillsides, accessed by streets and pathways that follow contours or that cut gradually across them. The overall contour-oriented site plan, in combination with the original architectural treatment of buildings (uniformly consistent elevations with simplified Spanish influences) and the original landscape plan (copiously distributed trees, hedges, and ground cover), represented a highly successful design for the period of the prewar mid-20th century.

Potrero Terrace is therefore determined to be eligible under California Register Criterion 3.

#### Potrero Annex

Potrero Annex was not part of the original plan for Potrero Terrace because it is located on land that was considered to be marginal due to its extreme slope, and because it is not directly contiguous with the bowl-shaped "super-block" site. Potrero Annex occupies a steep slope that winds around the east face of Potrero Hill, which is visually disconnected and further away from the center of the original complex (the Administration Building) than any other part of the complex. Due to the constrained nature of the annex site, the plan of Potrero Annex is characterized primarily by deeply stepped terraces accomplished by

SAN FRANCISCO
PLANNING DEPARTMENT

12 of 21

<sup>&</sup>lt;sup>13</sup> Potrero Terrace and Potrero Annex Housing Project, Thomas Church and Douglas Baylis Landscape Design, San Francisco, California, Integrity Analysis, May 31, 2011, Carey & Co. Inc.

cut-and-fill, and it exhibits crowding and irregular placement of buildings, which are not apparent in Potrero Terrace's careful arrangement of terraces and regular building rows. Also, Potrero Annex's utilitarian, wood-frame construction and lack of stylistic references in building design depart from Potrero Terrace's "Mediterranean Hillside" appearance.

Furthermore, Potrero Annex is the work of architects who are lesser known than the architects of Potrero Terrace. Potrero Annex was designed by the architectural firm of Ward & Bolles, which was headed by J. Francis Ward and John S. Bolles, who designed various residential, commercial, industrial, institutional, and military projects during the mid-20<sup>th</sup> century. Most notably, Ward is associated with San Francisco's Sea Cliff neighborhood, several consulate buildings, and Salvation Army buildings; and Bolles is associated with the Ping Yuen public housing complex and the International Business Machines headquarters in San Jose, and also served as president of the San Francisco Art Association. Although Ward and Bolles produced some notable works, they do not appear to have been widely influential in the field of architecture (separately or together), nor does Potrero Annex appear to be particularly representative of their best work.

Also, the landscape of Potrero Annex was designed by modern landscape pioneer architect Douglas Baylis, a co-founder of the "California School" of landscape architecture with Thomas D. Church, for whom Baylis worked before starting his own firm. However, Baylis' landscape design for the constrained site of Potrero Terrace was not representative of his best work, but instead responded primarily to utilitarian needs for shade and erosion control on the steep site, as well as an aesthetic need to "soften" the visual appearance of the complex. According to the 2011 Carey & Co. Landscape Integrity Analysis report:

Little is known about the original landscape design for Potrero Annex...The existing evidence, however, indicates that Baylis designed an informal landscape fairly densely filled with trees. Hedges do not appear to have been part of his design. Particularly when compared to Church's adjacent design for Potrero Terrace, Baylis did not include significant fields of open space; the steep, narrow site of Potrero Annex likely made such a spatial design impossible.<sup>14</sup>

Potrero Annex is therefore determined not to be eligible under California Register Criterion 3.

#### Summary

The subject property (the Potrero housing complex) is therefore determined to be eligible under California Register Criterion 3. This is because the Potrero Terrace phase, which forms the original and primary portion of the Potrero housing complex, is eligible under California Register Criterion 3, as an excellent example of "super-block" public housing that was designed and constructed on steep terrain, and as the representative work of master architects. The Potrero Annex phase, which is inferior in design and construction to the original Potrero Terrace complex, is not eligible under California Register Criterion 3, and may be considered to be a non-character-defining feature of Potrero Terrace in relation to Criterion 3.

SAN FRANCISCO
PLANNING DEPARTMENT

<sup>14</sup> Ibid.

#### Criterion 4: It yields, or may be likely to yield, information important in prehistory or history.

Based upon a review of information provided by the Project Sponsor and located in the Planning Department's background files, the subject property (the Potrero housing complex) is not significant under Criterion 4, in relation to the built environment. The Potrero housing complex does not include rare construction types and it is not known to have any potential to yield information that is important to understanding the physical construction of the built environment. In relation to Criteria 4 and potential archaeological resources that may be associated with the Potrero housing complex, the archaeological analysis of the site is conducted separately and is included in separate report(s) available from the Planning Department.

#### Potential to Contribute to a Historic District

Based upon a review of information provided by the Project Sponsor and located in the Planning Department's background files, the subject property (the Potrero housing complex) does not contribute to any potential historic district at the federal, State, or local level.

According to the National Park Service, a historic district "possesses a significant concentration, linkage, or continuity of sites, buildings, structures, or objects united historically or aesthetically by plan or physical development". The Potrero housing complex was specifically designed not to be united with nearby properties and neighborhoods, by virtue of its programmatic architecture and its self-contained "super-block" plan that is differentiated from the surrounding street grid. All previously existing structures on the Potrero housing complex site, which may have been linked historically and/or aesthetically by plan and/or physical development to surrounding properties, were removed in order to construct the complex. Also, there are no extant nearby examples of temporary housing constructed for defense workers during World War II, which may have been linked historically by plan to the Potrero Terrace as wartime worker housing. Furthermore, large public uses that were constructed in the area during the mid-20th century, such as the Potrero Hill Recreation Center and Starr King Elementary School, are not directly linked by plan or physical development to the Potrero housing project.

The subject property (the Potrero housing complex) is therefore determined not to be a contributor to any potential historic district at the federal, State, or local level. This is because the Potrero housing complex is not united historically or aesthetically by plan or physical development to any significant concentration, linkage, or continuity of sites, buildings, structures, or objects.

#### Step B: Integrity

To be a resource for the purposes of CEQA, a property must not only be shown to be significant under the California Register of Historical Resources criteria, but it also must have integrity. Integrity is defined as "the authenticity of a property's historic identity, evidenced by the survival of physical characteristics that existed during the property's period of significance." Historic integrity enables a property to illustrate significant aspects of its past. All seven qualities do not need to be present as long the overall sense of past time and place is evident.

## Historic Resource Evaluation Response July 15, 2011

#### CASE NO. 2010.0515E 1095 Connecticut Street (Potrero Terrace/Potrero Annex)

Location:		Lacks	Setting:	Retains	Lacks
Association:	Retains	∠ Lacks	Feeling:	Retains	\( \) Lacks
Design:	Retains	□ Lacks	Materials:	Retains	\( \) Lacks
Workmanship	: Retains	\times Lacks			

The subject property (the Potrero housing complex) retains integrity in only two qualities: location and setting. It lacks integrity in every other quality, including: design, materials, workmanship, feeling, and association. A detailed analysis of the subject property (the Potrero housing complex), based on the seven aspects of integrity, follows:

#### Location

Location is the place where the historic property was constructed or the place where the historic event occurred. The current location of the Potrero housing complex (including buildings and extant site features) is the place where it was constructed.

Therefore, integrity of location is retained.

#### Setting

Setting is the physical environment of a historic property, and it refers to the character of the place in which the property played its historical role. At the time of its construction and historic occupation, the setting of the Potrero housing complex was a developing area on the south slope of San Francisco's Potrero Hill, with residential, commercial, and industrial uses located nearby, as well as undeveloped sites. After construction and during historic occupation of the Potrero housing complex (including Potrero Terrace and Potrero Annex), new construction that occurred in the area was generally in character with the historic setting. This included expansion of residential neighborhoods to the west of the complex, expansion of commercial and industrial uses to the south and east, development of additional large-scale public uses (recreation center/park and school), and retention of some undeveloped sites and open spaces in the area (including through permanent dedications).

Therefore, integrity of setting is retained.

#### Design

Design is the combination of elements that create the form, plan, space, structure, and style of a property. In the case of the Potrero housing complex, cumulative physical changes have resulted in diminishment of historic design. An important character-defining feature of the complex, as originally designed, is building architecture that exhibits uniform appearance, functionality, and efficiency. According to the 2011 Carey & Co. Landscape Integrity Report: "The buildings [of Potrero Terrace] were all identical – three-story, hipped roof structures with stucco cladding, wood sash, one-over-one double hung windows.

SAN FRANCISCO
PLANNING DEPARTMENT

15 of 21

Porches with wrought iron balustrades span the length of the primary façade of each building. Lines from the form boards and colorful paint provide the only other decoration."<sup>15</sup>

However, cumulative physical alterations that have occurred to exteriors of buildings compromise the originally consistent building designs. Most original windows were removed and replaced in piecemeal fashion with different kinds of windows; all main entry doors and terrace doors were removed and replaced with doors that do not match the historic doors; and many wall openings are boarded up and nonfunctional. As a consequence of these alterations to the primary building elevations, which are otherwise mostly lacking detail, the appearance of architectural uniformity, functionality, and efficiency is lost, and design is adversely affected. In the Potrero Annex phase, additional physical alterations to buildings include removal of original lattice metal supports and open wood trellis features from around the front entries, which further degrades overall design.

Also, the design of the Potrero housing complex is adversely affected by severe deterioration of the landscape designs, which are important elements of the integrated complex design. According to the 2011 Carey & Co. Landscape Integrity Analysis report:

The existing landscape designed by master architect Thomas Church for Potrero Terrace does not retain historical integrity, as there is too little remaining historic fabric to convey the original design's significance. The character defining features of the original plan, as evidenced by the drawings, include the use of a combination of trees, hedges, and ground cover to arrange space, to distinguish between public and private spaces, and to subdivide public areas into spaces for people to use. A number of trees still stand, though probably only about half of those originally planned for, and virtually none of the hedges and ground cover remains. No one area captures the complete balance between the informal trees in public areas and formal hedges lining pathways from parking areas to buildings...Similarly, the landscape [that] Douglas Baylis designed for Potrero Annex retains poor integrity. Although only a vague planting scheme remains of Baylis's original plans, it clearly shows a landscape filled with trees, softening the stark architecture and likely creating shade. Few of these trees remain.<sup>16</sup>

In addition, the overall design of the Potrero housing complex, which originally consisted of Potrero Terrace (built 1941), is adversely affected by the later development of Potrero Annex (built 1953-1954). The original, self-contained "super-block" design of Potrero Terrace is characterized by a regularized project boundary, a visually connected, bowl-shaped site with generally consistent slope, and a unifying radial plan that fans out from the Administration Building and includes regularly spaced, carefully arranged terraced building pads, rows of buildings, streets, and landscape elements. The construction of Potrero Annex involved incorporating a marginal site located on very steep slope at the periphery of the original complex. This was accomplished by substantially altering the Annex site with grading and filling, and by extending previously existing rows of buildings, pathways, and streets of Potrero Terrace onto the irregularly shaped Potrero Annex site. This resulted in: a change in overall shape of the complex

<sup>15</sup> Ibid.

<sup>16</sup> Ibid.

from regular (which characterizes "super-block" design) to irregular; a loss of internal connectivity within the complex, due to the visual and spatial remoteness of Potrero Annex, which is located on a separate slope in relation to Potrero Terrace; and overall obscuring of the original successful "super-block" design.

Therefore, integrity of design is not retained.

#### Materials

Materials are the physical elements that were combined or deposited during a particular period of time and in a particular pattern or configuration to form a historic property. According to the 2001 Carey & Co. HRE report: "[C]ertain alterations and improvements have removed original material and changed certain character-defining features of the buildings." Material changes to buildings, which apparently occurred mostly in the 1970s, included: removal of most original wood sash windows throughout the complex, and replacement with non-matching aluminum or vinyl sash (or boarding up of window openings); removal of original paneled and/or glazed wood entry doors, and replacement with non-matching solid wood or hollow metal doors (or boarding up of entry openings); removal of original glazed wood terrace doors, and replacement with glazed aluminum doors; removal of metal lattice and wood trellis entry features in Potrero Annex; and replacement of interior finishes and appliances throughout the complex.

Also, most of the original landscape plant materials throughout the complex were removed, destroyed, and/or lost to attrition, including approximately half (or more) of the trees, such as Monterey pines, olive trees, a variety of acacia trees, and Silver Wattle trees, and virtually all of the shrubs and ground cover, such as Tarata, Blue Veronica, Australian Tea trees, Yunnan Fire Thorn plants, Lemon Woodwood, Mirror Plant, and Red Ironbark. According to the 2011 Carey & Co. Landscape Integrity Analysis report:

[In Potrero Terrace] Thomas Church used perennial trees and shrubs with white, yellow, red, and blue flowers to create hedge-lined buildings and pathways combined with groups of shade trees. Today, some of the groups of trees stand, but the hedges are nearly all gone and the landscape is generally barren. While little historical evidence exists to determine exactly how Baylis designed Potrero Annex, the available documentation indicates that less than half of the original planting scheme still stands. Again, the landscape appears largely barren. These alterations have substantially and adversely impacted the landscapes' integrity...to the extent that they no longer express their historical significance.<sup>18</sup>

Therefore, integrity of materials is not retained.

<sup>&</sup>lt;sup>17</sup> Potrero Terrace, San Francisco, California, Historic Resource Evaluation, July 26, 2001, Carey & Co. Inc.

<sup>&</sup>lt;sup>18</sup> Potrero Terrace and Potrero Annex Housing Project, Thomas Church and Douglas Baylis Landscape Design, San Francisco, California, Integrity Analysis, May 31, 2011, Carey & Co. Inc.

#### Workmanship

Workmanship is the physical evidence of the crafts of a particular culture or people during any given period in history or prehistory. The Potrero housing complex was constructed using efficient mass production techniques and standardized materials and features that were distinctive of the mid-20<sup>th</sup> century period. However, maintenance and repair activities (or lack thereof) have not maintained the original standardized, functional nature of workmanship in building architecture. Many window and door openings of vacant units are boarded up and nonfunctional, while other original windows and doors have been replaced with contemporary windows and doors that differ from historic elements in materials, operation, and manufacturing techniques.

Also, the severe deterioration of the landscapes, including removal, destruction, and/or loss of much original plant material (such as the entire shrub and ground cover palettes), indicates a degradation of workmanship. According to the 2001 Carey & Co. HRE report: "[T]he original landscape design for the complex does not remain, except for some trees. This is most probably the result of lack of maintenance and the natural attrition of plant material." Also, according to the 2001 Carey & Co. HRE report: "[A]side from the remaining lawn areas, the majority of the trees and plants from the original landscape from the complex are not extant. This is most probably the result of lack of maintenance and the natural attrition of plant material." In both cases, deterioration of landscapes that were originally designed to require low levels of maintenance indicates a loss of historic workmanship.

Therefore, integrity of workmanship is not retained.

#### Feeling

Feeling is a property's expression of the aesthetic or historic sense of a particular period of time, which results from the presence of physical features that, taken together, convey the property's historic character. To a large degree, the aesthetic and historic sense of the Potrero housing complex is no longer expressed, and the property does not convey historic character, due to cumulative changes to physical features that have occurred over time. These changes include: severe deterioration of "softening" landscapes, including removal and/or loss of most original plant materials and entire landscape elements; loss of architectural character and consistency among buildings due to widespread, inconsistent alterations to windows and doors (including boarding up of openings); and postwar expansion of the original, integrated "super-block" complex onto a marginal annex site, which adversely changed the overall spatial relationships and character of the complex.

Therefore, integrity of feeling is not retained.

#### Association

Association is the direct link between an important historic event or person and a historic property. The presence of physical features provides the link to important historic events, persons, and architecture,

<sup>19</sup> Potrero Terrace, San Francisco, California, Historic Resource Evaluation, July 26, 2001, Carey & Co. Inc.

<sup>20</sup> Potrero Annex, San Francisco, California, Historic Resource Evaluation, July 26, 2001, Carey & Co. Inc.

while the absence of physical features weakens the link to important historic events, persons, and architecture. In the Potrero housing complex, the absence and/or diminishment of various character-defining features (such as original landscape materials and landscape elements, standardized windows, doors, and building elevations, and the original pre-annex plan) weakens direct links to historic events of the early public housing movement, as well as weakens direct links to the successful "super-block" design of master architects. In addition, the complete renovations to interiors of housing units (which occurred in the early and mid-1970s) results in weakening of associations to important persons whose productive lives may have occurred in residence at the complex.

Therefore, integrity of association is not retained.

#### Step C: Character-defining Features

If the subject property has been determined to have significance and retains integrity, please list the character-defining features of the building(s) and/or property. A property must retain the essential physical features that enable it to convey its historic identity in order to avoid significant adverse impacts to the resource. These essential features are those that define both why a property is significant and when it was significant, and without which a property can no longer be identified as being associated with its significance.

The Potrero housing complex is individually significant under Criterion 1 (Events), Criterion 2 (Persons), and Criterion 3 (Architecture), but the Potrero housing complex does not retain integrity because aspects of design, materials, workmanship, feeling, and association are adversely affected by cumulative physical alterations. The property no longer retains certain essential features that defined its significance, and the property can not longer be identified as being associated with its significance. The property is not a resource as defined by CEQA.

A listing of character-defining features is not required because the property does not retain integrity and it is not a resource as defined by CEQA. However, an analysis of extant and non-extant character-defining features was included in the assessment of integrity. For informational purposes only, a list of extant and not extant character-defining features follows:

#### Character-defining Features (Extant)

Extant character-defining features of the Potrero housing complex include:

- Rows of long buildings arranged along contour lines and curvilinear streets
- Concrete and/or stucco exterior walls
- Regular patterns of window and door openings
- Hipped roofs with mission tiles, or canted flat roofs with eaves
- Yards, concrete site walls, and steps

#### **Character-defining Features (Not Extant)**

Non-extant character-defining features of the Potrero housing complex include:

- Consistent, uniform appearance of building elevations, including matching windows and entrances (compromised by non-matching window/door replacement and boarding-up of vacant units)
- Integrated landscape plan and landscape elements (mostly removed, destroyed, and/or lost, including virtually all original shrubs/ground cover and most trees)
- Regularized project boundary/shape, generally consistent slope, and internal visual/geographic cohesion (original Potrero Terrace plan compromised by construction of Potrero Annex on peripheral, marginal site)
- Original unit interiors (renovated with new finishes/paint and new appliances)\*

\*Original unit interiors may be considered to be character-defining features in relation to potential significance under California Register Criterion 2, which can apply to physical features and spaces associated with the productive lives of persons who were important in history.

#### CEQA HISTORIC RESOURCE DETERMINATION

No Historic Resource Present
If there is no historic resource present, please have the Senior Preservation Planner review, sign, and process for the Environmental Planning Division.
No Historic Resource Present, but is located within a California Register-eligible historic district
If there is a California Register-eligible historic district present, please fill out the <i>Notice of Additional Environmental Evaluation Review</i> and have the project sponsor file the <b>Part II: Project Evaluation</b> application fee directly to the Environmental Planning Division.
Historic Resource Present
If a historic resource is present, please fill out the <i>Notice of Additional Environmental Evaluation Review</i> and have the project sponsor file the <b>Part II: Project Evaluation</b> application fee directly to the Environmental Planning Division.

#### **PART I: SENIOR PRESERVATION PLANNER REVIEW**

Signature: Date: 7-73 20	Signature:	Uma Da	Date:	7-15-	201
--------------------------	------------	--------	-------	-------	-----

Tina Tam, Senior Preservation Planner

Attachments: Potrero Terrace, San Francisco, California, Historic Resource Evaluation, July 26, 2001, Carey & Co. Inc.

Potrero Annex, San Francisco, California, Historic Resource Evaluation, July 26, 2001, Carey & Co. Inc.

Historic Resources Evaluation Report, Evaluation Review and Update, Selected SFHA Properties, March 31, 2009,

CIRCA: Historic Property Development

Potrero Terrace and Potrero Annex Housing Project, Thomas Church and Douglas Baylis Landscape Design, San

Francisco, California, Integrity Analysis, May 31, 2011, Carey & Co. Inc.

Letter dated June 3, 2011, Carey & Co. Inc.

cc: Linda Avery, Recording Secretary, Historic Preservation Commission

Virnaliza Byrd / Historic Resource Impact Review File

Beth Skrondal / Historic Resource Survey Team

I:\DECISION DOCUMENTS\HRER

					•			
						·		
		•						
							· .	

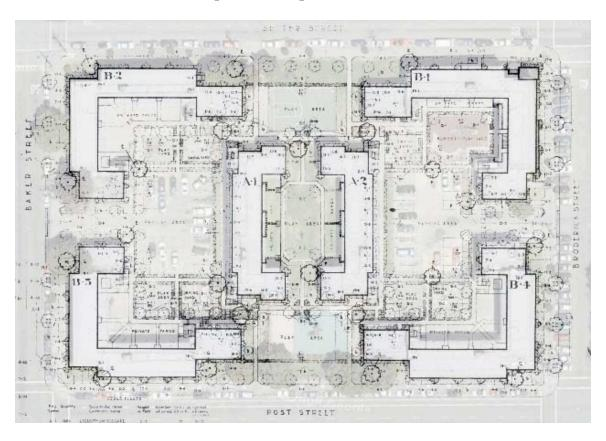
Appendix 4.6B HRER, Evaluation Review and Update, Selected SFHA Properties, March 31, 2009, CIRCA: Historic Property Development.

## **Historical Resources Evaluation Report**

Evaluation Review and Update, Selected SFHA Properties San Francisco, California

### **Final Report**

Prepared for the Christopher A. Joseph & Associates, Inc.



Westside Courts

Prepared by

**CIRCA:** Historic Property Development

One Sutter Street, Suite #910 San Francisco, CA 94104

31 March 2009

#### TABLE OF CONTENTS

#### 1.0 INTRODUCTION

Project Description Methodology Summary

#### 2.0 EVALUATIVE FRAMEWORK

The National Register Criteria for Evaluation The California Register Criteria for Evaluation

#### 3.0 HISTORICAL BACKGROUND

#### 4.0 PROPERTY EVALUATIONS

#### **Previously Evaluated Properties**

Holly Courts (100 Appleton Avenue)

Westside Courts (2501 Sutter Street)

Ping Yuen (655-895 Pacific Avenue)

Ping Yuen North (838 Pacific Avenue)

Potrero Terrace (1095 Connecticut street)

Potrero Annex (Missouri Street at 23<sup>rd</sup> Street)

Sunnydale (1654 Sunnydale Avenue)

Westbrook Apartments (90 Kiska Road)

Alemany (956 Ellsworth Street)

Hunters Point A-UW/LW (1065 Oakdale Avenue)

Hunters Point A-E (Kirkwood Avenue at Dormitory Road)

Hunters View (125 West Point Road)

#### **Previously Unevaluated Properties**

Alice Griffith (Griffith Street at Gilman Street)

Rosa Parks Apartments (1251 Turk Street)

Velasco (Velasco Avenue at Castillo Street)

#### **BIBLIOGRAPHY & RESOURCES**

#### **APPENDICES**

Appendix A: Photographs

#### 1.0 INTRODUCTION

#### **Project Description**

Christopher A. Joseph & Associates, Inc. (Client) contracted Circa: Historic Property Development (Circa) in August 2008 to survey and evaluate 15 selected San Francisco Housing Authority (SFHA) properties throughout the City of San Francisco. Twelve of these properties had been previously evaluated for historical significance and three had not been previously assessed. This review was requested for CEQA purposes, as the previous evaluations, completed in 2001-2002, are approaching 10 years old and therefore nearly outdated by state standards. Those properties that had not been previously evaluated are nearing 50 years of age and evaluations for historical significance were requested by SFHA. At the writing of this report there were no anticipated projects for any of the properties; this Historic Resources Evaluation Report (HRER) has been completed for update and evaluative purposes only.

#### Methodology

Since a number of the selected properties had been evaluated in the past, the Client provided existing evaluation reports, original drawings and related documentation to Circa for review. These documents were reviewed prior to fieldwork to inform historic significance, condition and integrity levels. To complete this Historic Resources Evaluation, Circa conducted a site visit to each property in September 2008 (with exception of Holly Courts and Alice Griffith, which were visited in February and June 2008 respectively). While on-site, Circa staff took digital photographs, identified character-defining features, assessed existing exterior building conditions and surveyed the architectural integrity of each property, taking into consideration the noted conditions and features from previous evaluations where possible. Additional primary and secondary source research was conducted at the San Francisco History Room, San Francisco Public Library, the San Francisco Planning Department and other repositories to further develop the historic context and determine levels of significance and integrity for each property.

Most of the previous evaluations completed by Carey & Co. Inc. used only the National Register Criteria for evaluation as they were evaluated for the purposes of Section 106/NEPA. Circa has updated or confirmed these National Register of Historic Places (NRHP)-level evaluations and has also provided evaluations for each property at the California level (CRHR).

#### Summary

Out of 15 SFHA properties evaluated for the purposes of this study, 12 have been found ineligible for listing on the NRHP or the CRHR. These include the following housing developments: Ping Yuen North, Potrero Terrace, Potrero Annex, Sunnydale, Westbrook, Alemany, Hunters Point East and Hunters Point West, Hunters View, Alice Griffith, Rosa Parks and Velasco. The previous evaluations for three SFHA properties (Holly Courts, Westside Courts and Ping Yuen) were confirmed; these properties remain eligible for listing on the NRHP and CRHR as historic districts.

#### 2.0 **EVALUATIVE FRAMEWORK**

In general, to be eligible for individual listing on the National Register of Historic Places, a structure must be more than 50 years old, must have historic significance, and must retain its physical integrity. In California, the Office of Historic Preservation (OHP) recommends that properties over 45 years of age and older be evaluated for significance. According to Instructions for Recording Historical Resources, an OHP bulletin, "the 45year criteria recognizes that there is commonly a five year lag between resource identification and the date that planning decisions are made. It explicitly encourages the collection of data about resources that may become eligible for the NRHP or CRHR within that planning period."<sup>1</sup>

#### The National Register of Historic (NRHP) Places Criteria for Evaluation

The National Register of Historic Places is the official list of properties, structures, districts, and objects significant in American history, architecture, archeology, engineering, and culture. National Register properties have significance to the prehistory and history of their community, State, or Nation.

The National Register Criteria for Evaluation is... "the basis for judging a property's significance for their association with important events or persons, for their importance in design or construction, or for their information potential..." National Register Bulletin 15. The National Register Criteria recognizes the following categories:

- Associative Value Event; Criteria A: properties significant for their association or linkages to events
- Associative Value Person; Criteria B: properties significant for their association to persons important to the past
- Design or Construction Value; Criteria C: properties significant as representatives of the manmade expression of culture or technology
- **Information Value; Criteria D:** properties significant for their ability to yield important information about prehistory or history<sup>2</sup>

Determining a property's eligibility for the National Register is a two-part process. In order for a property to meet the requirements for listing, it must meet one of the National Register Criteria listed above and it must retain historic integrity of those features necessary to convey its significance.

Integrity is the measure by which properties are evaluated. To retain integrity a property must have most of the seven aspects of integrity as defined by the National Register Criteria for Evaluation.

March 1995), 2.

<sup>&</sup>lt;sup>1</sup> California Office of Historic Preservation, *Instructions for Recording Historical Resources* (Sacramento, CA:

<sup>&</sup>lt;sup>2</sup> U.S. Department of the Interior, National Park Service. *National Register Bulletin 15: How to Apply the National* Register Criteria for Evaluation.

The seven aspects of integrity are quoted as follows:

- **Location** Location is the place where the historic property was constructed or the place where the historic event occurred.
- **Design** Design is the combination of elements that create the form, plan, space, structure, and style of a property.
- **Setting** Setting is the physical environment of the historic property.
- **Materials** Materials are the physical elements that were combined or deposited during a particular period of time and in a particular pattern or configuration form a historic property.
- **Workmanship** Workmanship is the physical evidence of the crafts of a particular culture or people during any given period in history or prehistory.
- **Feeling** Feeling is a property's expression of the aesthetic or historic sense of a particular period of time.
- **Association** Association is the direct link between an important historic event or person and a historic property.<sup>3</sup>

#### The California Register of Historical Resources Criteria for Evaluation

The California Register of Historic Places is the official list of properties, structures, districts, and objects significant at the local, state or national level. California Register properties must have significance under one of the four following criteria and must retain enough of their historic character or appearance to be recognizable as historical resources and convey the reasons for their significance (i.e. retain integrity). The California Register utilizes the same seven aspects of integrity as the National Register. Properties that are eligible for the National Register are automatically eligible for the California Register. Properties that do not meet the integrity threshold for the National Register may meet that of the California Register.

- 1. **Event**: Associated with events that have made a significant contribution to broad patterns of local or regional history, or cultural heritage of California or the United States;
- 2. **Person**: Associated with the lives of persons important to the local, California or national history
- 3. **Architecture/Design**: Embodies the distinctive characteristics of a design-type, period, region, or method of construction, or represents the work of a master, or possesses high artistic value; or
- 4. **Information Potential**: Yields important information about prehistory or history of the local area, California or the nation.<sup>4</sup>

.

<sup>&</sup>lt;sup>3</sup> Ibid. (NRB 15: section VIII)

<sup>&</sup>lt;sup>4</sup> California Office of Historic Preservation, *Technical Assistance Series #7: How to Nominate a Resource to the California Register of Historical Resources* (Sacramento, CA: 09/04/01), 11.

Eligibility for the California Register <u>does not assign</u> any property to the register. To be listed on the California Register a formal application must be completed and sent to the State Historic Resources Commission (SHRC) for consideration. Consent of the property owner is not required, but a resource cannot be listed if the owner objects. The SHRC can, however, formally determine a property eligible for the California Register if the resource owner objects.

#### 3.0 HISTORICAL BACKGROUND

#### **Public Housing in the United States**

The Great Depression put an extraordinary strain on the country's urban housing stock. With little money to invest in repairing or building new housing to accommodate the influx of people moving from rural areas to urban centers for work, the existing residential conditions went from marginal to deplorable in many cases. To combat rising unemployment and improve the economy though the construction of public highways and buildings, the Federal government passed the National Industrial Recovery Act (NIRA) in June 1933. Under this act, several key New Deal agencies were established to simultaneously provide jobs and improve the country's infrastructure. Title II of the act appropriated \$3.3 billion for the creation of the Public Works Administration (PWA).<sup>5</sup> Under this agency, a special housing division was created to construct residential buildings that showcased the benefits of modern housing. This agency's prime directive was to provide jobs while building housing for low-income families. It was not as concerned about economies of scale or economic design and construction.

In its brief history, the PWA completed seven low-income housing projects, all on the east coast. They were heavily influenced by European, specifically German, cooperative design concepts and were fairly modern in their use of materials and arrangement. The designers were given wide latitude to develop creative solutions for layout, program and choice of materials. The results were well-designed, high-quality homes that sadly were out of the price range of most low-income families. In fact, only one of these original seven projects met the low-income tenant objective.<sup>6</sup>

#### **1937 Housing Act**

In 1937, Congress passed the first United States Housing Act. This act established the United States Housing Authority (USHA) as a part of the Department of the Interior. It is this act that created the decentralized public housing governance structure that is still in existence today. It put the Federal government in the funding role while giving governance of the resulting housing to local housing authorities. "Under this decentralized program, local public housing authorities were given primary responsibility for initiating, designing, building, and operating their own housing projects, while the newly created United States Housing Authority provided program direction, financial

\_

<sup>&</sup>lt;sup>5</sup> Paul R Lusginan, "Public Housing in the United States, 1933-1949," *Cultural Resources Management Bulletin, No.* 1, 2002, p. 36.

<sup>&</sup>lt;sup>6</sup> Ibid, p. 37.

support, and technical and design assistance." This was done by issuing low-interest, 60-year loans for up to 90% of the development costs for public housing and slum clearance. San Francisco was one of the first cities to apply for the Federal program, establishing the San Francisco Housing Authority (SFHA) in 1938. This initial Federal program was highly influential on the modern public housing governance system even though it was short-lived. It resulted in over 370 projects throughout the country over the course of its three-year term, including Holly Courts in San Francisco.

The emphasis on design and modern living in the PWA projects created a strong backlash from social critics who saw the program as wasteful and the extras as luxuries that should not be included in public housing. Powerful lobbyists for the real estate industry also posed strong opposition to the act because they saw it as a threat to real estate and rental values near housing projects. Their fear was the low costs and low rents of the projects would force the entire local market down. 10 As a result of the 1935 District Court ruling in United States v. Certain Lands in the City of Louisville, influential lobby groups and other cost-conscious interest groups were able to affect strict expenditure limits on all USHA-funded construction to make sure it could not compete with the open rental market. 11 The ruling limited the power of the Government to exercise eminent domain to acquire land, which in turn, limited the funds available for the design and construction of the projects. As a result, strict limitations were placed on costs. Projects were funded under the terms of \$1000 per room or \$4000 per dwelling unit, including all construction and land acquisition costs. These strict guidelines virtually mandated that systematic, "cookie cutter" design be used and that cost minimizing measures become paramount to maximizing the number of dwelling units that could be built. Individual designs for single-family dwellings gave way to more rectilinear, apartment-style residences all constructed in a similar form with simplistic details. In spite of this, many early public housing projects displayed a surprising quality of material, craftsmanship and design.

Even in 1938, land values in San Francisco were discouragingly high. Meeting the required \$1000/\$4000 rubric established by the USHA proved to be impossible even within the depressed real estate market. Therefore, from the beginning, SFHA had to rely on a combination of Federal and City money to acquire and develop public housing. As a result, the first housing projects took longer to reach completion than in many early adopting cities on the east coast. However, in spite of the delay, in 1940 Holly Courts opened, becoming the first public housing project completed west of the Rocky Mountains under this system.

Generally, site planning was considered an economical way to make the developments attractive and distinctive. At the time, two major types of planning predominated public

<sup>8</sup> Fred L. McGhee, National Register Nomination: Santa Rita Courts, Austin, Travis County, Texas. 1990, p. 7.

<sup>7</sup> Ibid

<sup>&</sup>lt;sup>9</sup> Carey & Co., Inc., Historic Resource Evaluation for Hunters View Housing Development, San Francisco, California, Prepared July 26, 2001 and updated September 10, 2007, p. 9.

<sup>&</sup>lt;sup>10</sup> Ibid, p. 8.

<sup>&</sup>lt;sup>11</sup> Alexander Garvin, *The American City*, 2002, p. 207.

<sup>&</sup>lt;sup>12</sup> Ibid. p. 4.

<sup>&</sup>lt;sup>13</sup> "Beginning of the Housing Projects," *Hunters Point Beacon*, October 22, 1943.

housing design: the super-block and the court plan. The super-block was a common planning concept promoted in the European Modernist writings of the time. According to a previous study:

This concept allowed 'very large economies in paving...and at the same time whole neighborhoods were rendered immune from traffic noise and dirt and dangers.' Orientation toward sun and air flow was part of the German version of the super-block, Zeilenbau, in which parallel rows of buildings led to '[n]o closed courtyards, no traffic, no wasted pavement, and an open vista in two directions for every window and balcony.' Despite topographical influences, Potrero Terrace and Sunnydale are the two examples of super-block-type site planning among San Francisco's five permanent pre-WWII housing projects. 14

The court plan traded the openness of the super-block for more intimate arrangements. In this plan, designers "placed inward-facing buildings at the perimeter of the site, creating 'spaciousness of effect and esthetically satisfying enclosed areas' between the buildings." Enclosed inner courtyards were deemed safer for children and more manageable to maintain than street side lawns or gardens. In general, the court plan was "chosen when sun, wind, and views were not programmatic considerations, such as on small sites in dense urban neighborhoods. In San Francisco, court plan-type site planning...can be seen at Holly Courts, Westside Courts, and Valencia Gardens."16

Landscape design was also an important part of early housing project design though budget constraints and maintenance requirements limited the types of plantings that were acceptable. According to the previous study:

Only the varieties that were 'thoroughly hardy and free from horticultural handicaps' were considered appropriate for the purposes of low-rent housing. Trees were not generally recommended due to the desire for maximum sun and wind, and shrubs, flowers, and grass were discouraged because caring for these items was very expensive. Vines, on the other hand, added 'the charm of green foliage' and helped reduce the harshness of unarticulated concrete facades. The federal government also looked favorably on landscape designs that included tenant-maintained areas, believing that this would reduce costs and promote civic pride. 17

To guide the local housing authorities on site planning, design, management and maintenance issues, the USHA published numerous brochures and pamphlets on a variety

<sup>&</sup>lt;sup>14</sup> Carey & Co., Inc., Hunters View Housing Development: Historic Resource Evaluation, July 26, 2001 and updated September 10, 2007, p. 4-5. Quotes from Catherine Bauer, Modern Housing (Boston & New York: Houghton Mifflin Company, 1934), 178, 180-81.

<sup>&</sup>lt;sup>15</sup> Carey & Co., Inc., Hunters View Housing Development: Historic Resource Evaluation, July 26, 2001 and updated September 10, 2007, p. 5. Quote from Nathan Straus, Foreword to U.S. Department of the Interior, U.S. Housing Authority, Design of Low-Rent Housing Projects: Planning the Site (Bulletin no. 11 on Policy and Procedure, 1939), 22.

<sup>&</sup>lt;sup>16</sup> Ibid, 5.

<sup>&</sup>lt;sup>17</sup> Ibid, 5. Quotes: U.S. Department of the Interior, U.S. Housing Authority, 71.

of subjects from design to tool maintenance. Some public housing projects from this early era incorporated the suggested styles and layouts exactly and others had a more liberal interpretation. One book, entitled *Design of Low-Rent Housing Projects: Planning the Site* (1939):

...described how designers could work with different types of topographic situations. In one example, the preferred schemed for 320 families 'on a very steep site in a large western city' lays the buildings along the site contours but cuts the roads across them. The sketch in the book is practically identical to the site plan for Potrero Terrace.<sup>18</sup>

The whole USHA program was viewed as a positive, socially responsible, progressive step to address poor living conditions throughout the country. Many prominent social critics, architects, planners and designers of the time either worked on or wrote about the public housing being built. In general, the expectation was for the units to serve as transitional housing for whole family units to move from poverty to the middle-class. The selection criteria were created to promote this ideal, and included interviews of the prospective tenants in their current living quarters as well as minimum income guidelines. People had to be gainfully employed and meet a certain level of self-sufficiency to qualify.<sup>19</sup>

The USHA was initially authorized for a period of three years. In 1939, when the process to extend the bill was starting to gain steam, Congress felt that the economy was improving sufficiently enough that it no longer needed the extra building stimulus provided by the USHA programs. It was not renewed. Instead, the government began to shift its focus from providing public housing to building defense-related housing in preparation for entering World War II.

#### **World War II and Wartime Housing**

As part of the country's shift to a wartime reality, all housing construction was stopped to conserve construction materials for the war effort. This included all public housing projects currently underway. Special provisions were made to those housing projects in strategic locations near defense bases and industrial zones. There, the housing projects were allowed to finish with the provision that all unoccupied units be made available for war housing. In this way, many public housing projects throughout the United States became part of the war effort. Potrero Terrace and Sunnydale initially were used for wartime purposes when they opened in 1941, with Westside Courts and Valencia Gardens following in 1943.<sup>20</sup>

The mandates for extreme speed and economy in war housing construction were handed down by provisions in the 1940 Lanham Act. This act appropriated \$150 million to the Federal Works Agency to provide defense-related housing in the most congested and

\_

<sup>&</sup>lt;sup>18</sup> Ibid, 5. Quotes: U.S. Department of the Interior, U.S. Housing Authority, 46-47.

<sup>&</sup>lt;sup>19</sup> Amy Howard, *Northern Shelter: Community, Identity and Spatial Politics in San Francisco Public Housing,* 1938-2000, Dissertation, College of William and Mary, 2005, p. 12.

<sup>&</sup>lt;sup>20</sup> "Beginning of the Housing Projects," *Hunters Point Beacon*, October 22, 1943.

stressed cities. The provisions also placed very strict restrictions on construction costs, limited average costs per dwelling unit to less than \$3,750 per family unit, with no single unit exceeding \$4,500.<sup>21</sup> To emphasize the temporary nature of the housing authorized under the Lanham Act, it was amended in July 1943 to required that all housing built with its funding be demolished within two years after the war was over. This amendment specifically forbade the units to be used as subsidized housing for low-income families after the end of World War II.<sup>22</sup> Between 1940 and 1944, the Lanham act was responsible for the construction of over 625,000 housing units.<sup>23</sup> Of these, over 580,000 units were considered temporary construction. The idea was that these units would be of such low construction quality that they would have to be removed from the housing market after the war, thus posing no long term competition threats to the existing housing markets in the effected cities.<sup>24</sup>

The first of the war housing construction projects to open was the Middle Point War Housing complex along the bay between Evans Avenue and Innes Avenue in early 1943. In the next six months, five more war housing complexes opened on the north and south slopes of Hunters Point Hill, at the eastern end of the point near the shipyard and in the flat land near the bay further south, including the Double Rock War Dwellings, the precursor to today's Alice Griffith Housing.

The war housing construction projects were all constructed according to very similar plans. Generally they consisted of groups of two-story rectangular buildings with eight apartments to a building. There was a range from one to three bedrooms and they came either furnished or unfurnished. The families rented the apartments by the month for between \$27.50 for a two-room, unfurnished unit to \$42 for a furnished five-room unit. <sup>25</sup> Most of the complexes had at least one elementary school, childcare facilities and a community center that doubled as a health center for routine checkups and minor illnesses.

#### **Post-WWII – A New Era in Public Housing**

While the Lanham Act provided for many more units of housing than would have been possible under previous legislation, cost restrictions placed on these housing units prevented them from doing more than addressing short-term housing needs. After the war, there were still a large number of people who lived in sub-standard housing but had no alternatives because the money slated for public housing construction had been diverted to temporary defense worker accommodations. Critics of the Lanham Act were quick to point out that temporary housing units had an uncanny ability to become de facto permanent housing for those who desperately needed shelter of any kind. They predicted

<sup>&</sup>lt;sup>21</sup> Robinson & Associates and Jeffery Shrimpton, Draft: Public Housing in the United States, 1933-1949: A Historic Context, August 14, 1997, p. 80.

<sup>&</sup>lt;sup>22</sup>Ibid, p. 82.

<sup>&</sup>lt;sup>23</sup> Paul R Lusginan, "Public Housing in the United States, 1933-1949," *Cultural Resources Management Bulletin, No. 1*, 2002, p. 37.

<sup>&</sup>lt;sup>24</sup> Robinson & Associates and Jeffery Shrimpton, Draft: Public Housing in the United States, 1933-1949: A Historic Context, August 14, 1997, p. 79.

<sup>&</sup>lt;sup>25</sup> Hunters Point Beacon, June 1, 1944. All prices are in 1944 dollars.

that the temporary wartime housing would create the exact housing conditions that they were fighting – substandard, dangerous, urban slums. Unfortunately, their words came to fruition within just a few years, spawning a new era of public debate surrounding the public housing issue.

In 1949, Congress passed the Housing Act. This Act renewed federal subsidies to local housing authorities and closely linked public housing construction to urban development and slum clearance. In many cases, it was used to relocate families displaced by highway and urban renewal projects. Because many of the anticipated social benefits of public housing (moving families from poverty to the middle class, "improving" character for the children, etc.) failed to materialize, critics began to attack the public housing programs.

At the same time the USHA changed its federal polices regarding public housing, the "SFHA began to shift away from its aim of creating public housing communities...By the 1960s, the SFHA, like the Federal government, has abandoned all facets of its initial plan for public housing to serve as a stepping-stone to middle-class 'respectability'."<sup>26</sup> The architecture began to reflect these changing views and utilized construction materials and methods that most economical. The result was projects with higher densities even in areas where land values did not necessarily require such developments. In many urban areas, this gave rise to a new construction type – the high-rise concrete developments of 1950s and 1960s.<sup>27</sup>

(Note: the remainder of this section is quoted from a previous study, see citation below).<sup>28</sup> "Despite increased funding, more liberal cost limits, and the potential savings due to higher densities, the federal government continued to strongly encourage standardized design as a cost-cutting measure. At this point in the second major phase of public housing in the U.S., design appears to have been a low priority. The second wave of support for public housing lasted only a few years longer than the first. The reason for its rapid demise was not war, as was the case in the 1940s, but rather the perception that public housing was failing to achieve the expectations of the programs' creators. By the mid-1950s, 'the general public's growing unhappiness...with the high incidence of crime, the generally sterile appearance, [and] the rising costs of construction and maintenance' was evidenced in a considerable change in contemporary writing on the subject of public housing. Fewer articles were written about new public housing projects, with the notable exception being those projects that differed in some way from the standardized norm. <sup>29</sup>

"Problems with segregation policies caused even more discussion. Throughout the war local housing authorities had relatively little control over tenant selection; priority was given to defense workers and their families. However, as defense workers and veterans

<sup>&</sup>lt;sup>26</sup> Amy Howard, Northern Shelter: Community, Identity and Spatial Politics in San Francisco Public Housing, 1938-2000, Dissertation, College of William and Mary, 2005, p. 12.

<sup>&</sup>lt;sup>27</sup> Ibid. p. xiii.

<sup>&</sup>lt;sup>28</sup> Carey & Co., Inc., *Hunters View Housing Development: Historic Resource Evaluation*, July 26, 2001 and updated September 10, 2007, p. 7-11.

<sup>&</sup>lt;sup>29</sup> Ibid, quote from: Gwendolyn Wright, "The Evolution of Public Housing Policy and Design in the San Francisco Bay Area," Ph.D. diss. exam (University of California, Berkeley, 1976), 42-3.

were phased out of public housing and new units were constructed, local housing authorities were again confronted with who to allow into the program and where those individuals would live. While the Housing Act of 1949 provided detailed guidance on how to identify low-income families, it did not address the problem's demographic aspect. In 1952, the National Association for the Advancement of Colored People (NAACP) filed suit on behalf of three African-American families because they had been denied application to a San Francisco housing project reserved specifically for Caucasians. The San Francisco Housing Authority's segregation policy was eventually found unconstitutional, setting the precedent for the rest of the nation.

# Public Housing in San Francisco

"Like many other local housing authorities, the history of the San Francisco Housing Authority (SFHA) begins with the United States Housing Act of 1937. Empowered by this act, the California Legislature passed the Housing Authorities Law in 1938, which allowed local communities to create their own housing authorities and begin asking for federal funding. The SFHA was formed in 1938 and was among the first California cities to request USHA funding.

"In addition to requesting funds, the SFHA's initial efforts were directed toward determining how great the need for public housing was at the time. With the first survey indicating that 46,000 homes in San Francisco were 'substandard,' the agency planned 11 public housing projects with a total of 2,855 units. Five of these were undertaken before WWII (Holly Courts, Potrero Terrace, Sunnydale, Valencia Gardens, and Westside Courts) and three were completed or partially occupied before December 1941 (Holly Courts, Potrero Terrace, Sunnydale). Of these, two projects deserve particular attention: Holly Courts, because it was the first completed public housing project located west of the Rocky Mountains (May 1940) and was designed by Arthur Brown Jr., and, Westside Courts, because it was the only public housing project in San Francisco programmed specifically for African-American families.

"Also like many other housing authorities, the SFHA undertook a public information campaign. This included brochures and pamphlets emphasizing modern conveniences, improved sanitary conditions, and careful planning. One of these brochures, entitled Holly Courts, describes the highlighted project with typical language:

The things to notice in the architecture of Holly are the service and simplicity, service to fulfill the basic needs of the tenants in little as well as big factors, in a floor that can be swept easily as well as in walls that won't fall down: simplicity primarily to keep construction costs low. The two together are important to good architecture...In spite of their rectangular simplicity and concrete construction, the buildings avoid austerity by the informality, their close relation to the play spaces, and their warm friendly color and texture.<sup>31</sup>

<sup>&</sup>lt;sup>30</sup> Ibid, and "History of the Authority," *San Francisco Housing Authority 1942-1943 Annual Report*, no. 5 (April 15,1943).

<sup>&</sup>lt;sup>31</sup> Ibid, and *Holly Courts* (San Francisco: San Francisco Housing Association, 1940), 1.

"War-related changes in public housing policies made the SFHA the largest landlord in the City, managing the five permanent projects as well as 10,000 new temporary housing units. Many of these units were concentrated in Hunters Point, where land was easily secured and close to defense jobs, as well as in areas that private industry considered less desirable, such as steep terrain on Potrero Hill and along Alemany Boulevard. These locations eventually became the sites for permanent housing projects after the war.

"Despite this new housing, the City experienced a serious housing shortage during and after the war. Three million people moved to California between 1940 and 1947, with most of these choosing to settle in the San Francisco Bay and Los Angeles areas. San Francisco's lack of older buildings meant that 'there could be less filtering down of homes from one class to another.' Moreover, while federal mortgage programs made it possible for many more people to afford new homes, private industry was unable to build housing fast enough to satisfy demand. The 1945 executive order allowed the SFHA to defer the disposition of temporary war housing; however, the situation continued until the Housing Act of 1949 provided local housing authority officials with new funding and a refined mandate.

"Soon after the Housing Act of 1949, the California legislature passed State Article XXXIV. Considered 'the major success of the anti-public housing lobby in California,' it required that any proposed public housing projects be approved in local referenda.<sup>33</sup> When San Francisco voters passed several projects, though, the housing authority was able to proceed relatively unimpeded.

"The first projects on the SFHA's list after World War II were the remaining six of the original 11 planned before the war. Designs for Ping Yuen in Chinatown and North Beach Place in North Beach were finished when the program was suspended so these two provided the most logical and most easily achievable starting point for the revived effort. Construction was completed for both projects in 1952, providing the first new permanent public housing in San Francisco in over a decade. Other projects that followed in the early 1950s tended to relate to the ongoing process of phasing out and disposing of temporary defense housing units. This usually meant providing new permanent housing near occupied temporary units or reusing land that had been recently cleared. Building new units adjacent to older ones was also an option, as in the case of Potrero Annex.

"While the SFHA was starting to construct new, voter-approved permanent public housing, the agency was fending off negative national attention on its segregation policy. The 'neighborhood patterns' policy officially began in 1942 when officials decided to base the racial mix of a project on that of the surrounding neighborhood. Out of the original 11 projects, for example, Westside Courts was set aside for African-Americans because there was a high concentration of African-Americans living in that area, Ping Yuen in Chinatown was reserved solely for the Chinese, and the remaining housing developments were meant for Caucasians. SFHA officials used the federal requirement of

-

<sup>&</sup>lt;sup>32</sup> Ibid, and Gwendolyn Wright, 28.

<sup>&</sup>lt;sup>33</sup> Ibid, and Gwendolyn Wright, 33.

neighborhood 'harmony' as justification, but within a decade the policy came under attack. In 1950, the San Francisco Board of Supervisors forced the agency into a partial compromise; the SFHA agreed to stop using the policy for tenants in newly designed and constructed projects but was able to continue enforcing it in 'all war-deferred projects and existing low-rental housing.' The issue was finally settled by the United States Supreme Court in 1954, one week after its landmark ruling against the 'separate but equal' policy in public schools. In the public housing case, the Supreme Court refused to hear an appeal from a federal district judge's ruling that San Francisco's 'neighborhood pattern' policy was unconstitutional under the 14<sup>th</sup> Amendment.<sup>34</sup>

"During the first half of the 1950s, the SFHA's efforts focused on the disposition of temporary defense housing units, reviving the projects which had been postponed by the war, building new permanent housing, and defending their 'neighborhood pattern' policy. The decisions made during this busy period in the agency's history continue as part of the legacy of San Francisco's public housing program."

# **Public Housing Today**

The changes in policy during the 1960s that led to a decrease in the incomes of public housing recipients also contributed to an increased isolation of these communities. Most of the social writings from the times seem to dismiss the project communities, failing to give credit to the strong social networks that often developed.<sup>36</sup> Bad press, political corruption, increasing crime rates and other negative factors changed the public perception of public housing, attaching to its residents a debilitating social stigma.

More recent years have seen efforts to reverse these decades-old trends. In the 1992, the Federal government began its HOPE VI (Housing Opportunities for People Everywhere) program with the goal of encouraging local housing authorities to partner with community groups to improve the most troubled public housing locations. The idea was to redevelop these projects into mixed-use communities that provided for a greater mix of economic and social strata within the larger community. Facilities for residents and nonresidents would bring in a broader mix of people and reduce the negative connotations associated with public housing. In San Francisco, five HOPE IV grants were received from 1994 to 1999. They were used to construct projects in North Beach, the Mission, the Western Addition, Hayes Valley, and Bernal Heights.<sup>37</sup> This included the demolition and reconstruction of one of San Francisco's first public housing projects, Valencia Gardens. While the success of these projects has yet to be fully determined, the philosophies are now the predominant ones used in the planning of public housing. They are seen as a way to respond to the isolation that developed in the 1960s through the 1980s as well as a means to address the economic disparities and lack of community amenities that often found in traditional public housing complexes.

<sup>&</sup>lt;sup>34</sup> Ibid. and "Cooperation Agreement Bans Racial Segregation," *The Journal of Housing* 7, no. 3 (March 1950), 82.

<sup>&</sup>lt;sup>35</sup> This ends the quoted material.

<sup>&</sup>lt;sup>36</sup> Amy Howard, *Northern Shelter: Community, Identity and Spatial Politics in San Francisco Public Housing, 1938-2000*, Dissertation, College of William and Mary, 2005, p. 13.

<sup>&</sup>lt;sup>37</sup> Rachel Peterson, *Hope IV in San Francisco*, San Francisco Planning and Urban Research Association Newsletter, March 2005.

# 4.0 PROPERTY EVALUATIONS

# Holly Courts (1940) - 100 Appleton Avenue

118 Apartments

# Historical Summary

Holly Courts, designed by architect Arthur Brown Jr. and landscape architect L. Glenn Hall, was completed in 1940 making it the first public housing project built west of the Rocky Mountains. The housing development represents Brown's "only foray into the design of public housing" and the symmetrical arrangement of the buildings on the site and the strong axial emphasis of the circulation represents Brown's lifelong interpretation of architectural classicism".<sup>38</sup>

# Description

Holly Courts housing complex is located in a wedge-shaped city block bound by Appleton Avenue (north), Holly Park Circle (east), Highland Avenue (south) and Patton Street (west), just south of the Mission District. The 2.68-acre lot slopes steeply downward from east to west. The development consists of ten separate buildings arranged symmetrically along a central, axial concrete pathway that stretches from Holly Park Circle to Patton Street. Four cross axes run north to south between Appleton and Highland avenues.

The development is comprised of two-story, flat-roofed buildings, constructed of board-formed concrete. All buildings have a below grade basement level except Building A along Patton which features a raised basement (due to slope). In plan, each building has an adjacent mirrored opposite creating interior courtyards between buildings. Landscape features within these courtyards include common interior spaces and playgrounds, private yards, paved "dry yards" and trash sheds.<sup>39</sup>

### Condition and Alterations

According to the May 2001 Carey & Co., Inc. report, the buildings were constructed in 1940 with interior improvements conducted in 1973. Aside from remaining lawn areas, most original trees and plantings were found to be no longer extant. In general, the buildings remain fairly intact however some original features have been lost to alterations over time. Exterior alterations include removal of the original latticed metal entry supports flanking the front entries and replacement of the original glazed, paneled wood entry doors with the existing solid wood doors. The original steel casement windows were also replaced with aluminum sliding sash windows. The dates of these alterations

-

<sup>&</sup>lt;sup>38</sup> Carey & Co., Inc. *Historic Resource Evaluation, Holly Courts Development, San Francisco, California* (25 May 2001), 6-8.

<sup>&</sup>lt;sup>39</sup> Ibid. 2.

are unknown. In 1985 solar panels were installed on the roof of each building and, and in 1992 metal security gates were installed at each courtyard entrance.<sup>40</sup>

Circa conducted a site visit in February 2008 to reevaluate the condition and integrity of the property. This site visit confirmed that the buildings still retain a good degree of material integrity and appears to be in good condition. At the time of survey Circa did not note any major alterations other than those listed in the Carey & Co. findings listed above.

#### **Evaluation**

Holly Courts was surveyed and evaluated in the *Historic Resource Evaluation*, *Holly Courts Housing Development*, *San Francisco*, *CA*, prepared by Carey & Co. Inc. in May 2001. Carey & Co. found that the Holly Courts Housing Development, although somewhat altered, retains an adequate level of integrity to be eligible as a National Register historic district under Criteria A and C as the first public housing project built in the western United States (Criterion A), and because it is a work of a master, nationally recognized architect Arthur Brown Jr. (Criterion C).<sup>41</sup>

Circa concurs with the determination made by Carey & Co. and supported by the Office of Historic Preservation that Holly Courts housing development is eligible as a National Register Historic District under Criteria A and C. Field survey indicated that there have been no major alterations to the property since that determination was made that would negatively effect the property's integrity and, as a result, its eligibility for listing as an historical resource. Properties listed in, or officially determined eligible for listing in the National Register, are automatically qualified for listing in the California Register of Historical Resources.

# Westside Courts (1943) - 2501 Sutter Street

136 Apartments

# Historical Summary

Westside Courts was designed by architects Lester Hurd and James H. Mitchell, and landscape architect Emery LaVallee in 1941, and completed two years later. This project was the only one of the original eleven planned by the San Francisco Housing Authority that was set aside for African-Americans, based on the city's policy that dictated that the racial mix of housing project was determined by the surrounding neighborhood. Based on a 1952 lawsuit filed by the NAACP, the segregation was determined unconstitutional and discontinued.<sup>42</sup>

<sup>41</sup> Ibid, 8.

<sup>&</sup>lt;sup>40</sup> Ibid, 3.

<sup>&</sup>lt;sup>42</sup> Dr. Knox Mellon, SHPO, Office of Historic Preservation in Sacramento, to Daryl Higashi, Deputy Director, Mayor's Office of Housing in San Francisco, 25 September 2001. Also see Carey & Co., Inc. *Historic Resource Evaluation, Westside Courts Housing Development, San Francisco, California* (25 May 2001) for more extensive historical documentation.

# Description

The 136-unit housing development occupies a full city block bounded by Sutter Street (north), Broderick Street (east), Post Street (south) and Baker Street (east) in San Francisco's Western Addition. Four buildings, roughly L-shaped in plan, are set at each of the lot's four corners creating interior courtyards that are paved and used for parking and common space. Two slightly U-shaped buildings are set facing each other in the center of the block, framing a grassy central courtyard featuring a Benny Bufano sculpture of a horse and rider set on a brick plinth. The development encompasses 84 one-bedroom units, 24 two-bedroom units, 20 three-bedroom units and 8 four-bedroom units.

The board-formed, reinforced concrete buildings range from two to four stories in height and the flat roofs have shallow eave projections. Fenestration consists of aluminum sliding sash windows set in wood window frames. Some windows have been covered with plywood boards. Exterior stairwells and corridors provide access to individual units. A basketball court and fenced play area and "drying areas" for hanging laundry are also located on site. Concrete sidewalks provide pedestrian access throughout the site and vehicular access is provided at both the east and west sides of the development. The SFHA administration offices are located at the corner of Sutter and Broderick Streets.

#### Condition and Alterations

The 2001 Carey & Co., Inc. report found the buildings to be in good condition though the "majority of the trees and plantings from the original landscape [were] not extant...most probably [as] a result of lack of maintenance and the natural attrition of plant material." Carey & Co. also found the architectural designs of the buildings to be fairly intact with exception of a few alterations. The interiors of the apartments were modernized in 1973 and the original apartment doors were replaced with the existing solid wood doors in 1978. The existing aluminum sliders replaced original double-hung wood windows (no date).<sup>43</sup>

Circa conducted a site visit in September 2008 to reevaluate the condition and integrity of the property. This site visit confirmed that the buildings still retain a high degree of material integrity and appear to be in good condition. Though a few window openings had been covered with plywood boards, no other major alterations were noted.

### Evaluation

California (25 May 2001), 3.

Westside Courts was surveyed and evaluated in the *Historic Resource Evaluation*, *Westside Courts Housing Development*, *San Francisco*, *CA*, prepared by Carey & Co. Inc. in May 2001. Carey & Co. found the Westside Courts Housing Complex to be eligible as a district for the National Register of Historic Places under Criterion A for its

43 Carey & Co., Inc. Historic Resource Evaluation, Westside Courts Housing Development, San Francisco,

Pg 16 HRER, 31 March 2009 Circa: Historic Property Development "association with events and broad patterns of history, because it was the only public housing project in San Francisco reserved exclusively for African-Americans". 44

This determination was supported by the California Office of Historic Preservation (OHP/SHPO) in an October 2001 letter to the City and County of San Francisco Mayor's Office of Housing. OHP/SHPO concurred with the findings that the property is significant as a "physical reminder of racial segregation policies in public housing and serves as a reminder of that part of American history".<sup>45</sup>

Circa concurs with the determination made by Carey & Co. and supported by the Office of Historic Preservation that Westside Courts housing development is eligible as a National Register Historic District under Criterion A. Field survey indicated that there have been no major alterations to the property since that determination was made that would negatively effect the property's integrity and, as a result, its eligibility for listing as an historical resource. Properties listed in, or officially determined eligible for listing in the National Register, are automatically qualified for listing in the California Register of Historical Resources.

# **Ping Yuen (1952) - 655-895 Pacific Avenue**

3 Buildings, 234 Apartments

# Historical Summary<sup>46</sup>

Ping Yuen, or "Tranquil Gardens" in Chinese, was one of the original eleven public housing projects planned by the SFHA. Designed by architects Mark Daniels and Henry Temple Howard developed the original plans in 1940 but construction was deferred due to the onset of World War II. When the project was reactivated in 1949, the original architects were no longer in business and J. Francis Ward and John S. Bolles were hired. The new architects made minor revisions to the original plans and landscape architect Douglass Bayliss provided the planting scheme. Construction began in October 1050 and was completed the following year.

# Description

This housing complex consists of three buildings containing 46 one-bedroom units, 92 two-bedroom units, 75 three-bedroom units and 21 four-bedroom units. The 2.6-acre site is located on three separate city blocks in the Chinatown neighborhood, bound by Columbus Avenue, Powell Street, Pacific Avenue and Jackson Street - the site slopes gently down from west to east. The east and west buildings have the same compound, asymmetrical plan, while the larger central building has a compound symmetrical plan - in plan, this central building is actually formed by two mirror images of the smaller end buildings. The east building is referred to as Building C, the central building is Building

<sup>&</sup>lt;sup>44</sup> Ibid, 2.

<sup>&</sup>lt;sup>45</sup> Dr. Knox Mellon, SHPO, Office of Historic Preservation in Sacramento, to Daryl Higashi, Deputy Director, Mayor's Office of Housing in San Francisco, 25 September 2001.

<sup>&</sup>lt;sup>46</sup> For full developmental history see: Carey & Co., Inc. *Historic Resource Evaluation, Ping Yuen Housing Development, San Francisco, California* (22 June 2001).

A, and the west building is Building E. The buildings have long elevations facing the street with wings projecting to the south at the rear. Each building fronts onto Pacific Avenue, is separated from the street by a tall, metal fence and gates, and features courtyards and gardens at the rear, south side. The courtyards contain flower and vegetable gardens, playgrounds, basketball courts, sitting areas, and raised, hexagonal concrete planters. Along the southern boundary of each courtyard is a series of concrete ramps that accommodate the sloping of each site.

The front, north elevation of these concrete, six story buildings feature projecting end blocks with a long middle section - this section has a side-gabled terra cotta tile roof and exterior hallways accented with inset panels and colored, diamond-shaped ceramic tiles. Supporting these hallways are rows of columns with notched spandrels between; however, the vertical supports at the bottom floor are chamfered, rectangular posts with incised Chinese characters indicating "Ping Yuen." the windows are original one-over-on double-hung wood sash at the hallways, with paired wood casement windows at the end blocks and at the rear elevations, the second and third floors pf each building (except at the exterior hallways) are separated by a concrete beltcourse with a stylized geometric relief pattern. The end blocks feature concrete panels with incised Chinese characters indicating whether the building is a Ping Yuen East, Central or West.

The rear of the buildings feature cross wings extending to the south which create separate courtyards-the east and west buildings have two wings each, while the central building has four wings. These unadorned, rear elevations are composed of rows of wood casement windows. The only break from these window rows is at the westernmost wing, where its east elevation has exterior hallways (similar to the front elevations) along the inner portion.

The larger, central building (Building A) is symmetrical with the two rectangular projecting end blocks, a large central block, and two long sections between with the exterior hallways as described above. At the south end of the westernmost cross wing is the small, one-story administrative building formerly also containing the project's health center. Directly in front of the large, central block is an ornate, Chinese-inspired gate constructed of concrete with colorful steel decorative elements.<sup>47</sup>

### **Condition and Alterations**

The property was surveyed and evaluated in the June 2001 *Historic Resource Evaluation*, *Ping Yuen Housing Development, San Francisco, CA*, prepared by Carey & Co. Inc. At that time, the surveyors found that the property retained all seven aspects of integrity and that the buildings and landscape design appeared to be in excellent condition. Few alterations were noted.

<sup>47</sup> Physical description quoted entirely from the CA Department of Parks and Recreation Primary Record form (DPR A form) completed by Carey & Co., Inc. for the property and dated 6/14/01.

Circa conducted a site visit in February 2008 to reevaluate the condition and integrity of the property. This site visit confirmed that the exteriors of all three buildings still retain a high degree of material integrity and appear to be in excellent condition.

#### **Evaluation**

In their 2001 Historic Resource Evaluation for Ping Yuen, Carey & Co., Inc. found the development eligible for the National Register of Historic Places as a historic district. The report states that "under Criterion A, it appears eligible because it was the first federally funded housing project designed and built in a Chinese community and with that group's culture in mind."

Dr. Knox Mellon, the State Historic Preservation Officer, confirmed this assessment in a letter dated 25 September 2001 to Daryl Higashi, Deputy Director of the Mayor's Office of Housing.<sup>48</sup>

Circa concurs with the determination made by Carey & Co. and supported by the State Historic Preservation Officer that the Ping Yuen Housing Development is eligible as a National Register Historic District under Criterion A. Field survey indicated that there have been no major alterations to the property since that determination was made that would negatively effect the property's integrity and, as a result, its eligibility for listing as an historical resource. Properties listed in, or officially determined eligible for listing in the National Register, are automatically qualified for listing in the California Register of Historical Resources.

# Ping Yuen North (1961) - 838 Pacific Avenue

194 Apartments

## Historical Summary

Ping Yuen North was designed by Bay Area architect John Bolles and landscape architect Douglas Bayliss; construction was completed in 1961. Like at the nearby Ping Yuen housing development discussed above, the designers drew cultural inspiration from the surrounding neighborhood and incorporated design features such as sculptural panels with symbols of Chinese legend and mythology. The fish, symbolizing luck and honor, is a common animal in these relief panels found on the rear elevations of the building. The 194-unit housing development, opened in the same year as another hi-rise concrete apartment building in San Francisco, now known as Rosa Parks Senior Housing. Both buildings are representative of the type of hi-density urban housing developments that dominated public housing construction in the post World War II decades.

John S. Bolles

"In 1958, prominent Bay Area Architect John S. Bolles designed the stadium. Born in Berkley on June 25, 1905, Bolles obtained his bachelor's degree in Engineering from the

<sup>&</sup>lt;sup>48</sup> Dr. Knox Mellon, Office of Historic Preservation in Sacramento, to Daryl Higashi, Mayor's Office of Housing in San Francisco, 25 September 2001 (Letter regarding SFHA properties and historic status).

University of Oklahoma in 1926, and graduated from Harvard with a Master's degree in Architecture in 1932. During the 1930s, he worked as a structural engineer in Oklahoma and as an archaeologist for the Oriental Institute of the University of Chicago on the excavations at Persepolis, the ancient capital of Persia, and for Washington's Carnegie Institute on a comprehensive study of one of the most important Mayan sites in the Yucatan.

"In the late 1930s, Bolles moved back to the Bay Area and joined his father's architectural firm. Father and son designed the Temple of Religion and the Christian "Science Monitor building on Treasure Island for the 1939 Golden Gate International Exposition. In 1941, he passed the State of California Architectural license examination and between 1943 and 1945 Bolles served as project engineer for the Federal Public Housing Authority in San Francisco. During this time he also began collaborating with architect Joseph Francis Ward, a New Zealander, who has been associated with architect Albert Farr since 1922. Together, Bolles and Ward designed several residences in San Francisco during the 1940s and early 1950s. In 1954, Bolles began working independently on commercial, industrial, and residential buildings. A Modernist, Bolles' work often displayed a bold incorporation of modern art and sculpture. Eventually he started his own firm in San Francisco called John S. Bolles and Associates.

"Noteworthy designs by Bolles in San Francisco include Candlestick Park, Embarcadero Park, and the Anna Wadden Library (Bayview Branch of the San Francisco Public Library) built in 1969. He also designed a number of buildings in Northern California including the McGraw-Hill complex in Navato, the General Motors assembly plant in Fremont, Gallo Winery in Modesto, Downtown Plaza in Sacramento and several Macy's department stores. Additionally, Bolles designed the IBM campus in San Jose of which IBM Building 25 was found eligible for the [National Register of Historic Places, California Register of Historic Resources,] and is a San Jose Landmark candidate. While his work throughout Northern California is extensive, he is best known for designing Candlestick Park. Bolles died in 1983."

Douglas Bayliss is best known for his work in the "California School" of landscape architecture in which the more structured Beaux-Arts conventions were replaced with an approach that centered on the California climate and lifestyle. Bayliss graduated with a Landscape Architecture degree from the University of California, Berkeley in 1941 and began working with Thomas Church. It was during his tenure in Church's firm that several government-funded housing projects were designed. Bayliss opened his own firm with wife Maggie Bayliss after the war and his projects over the next two decades included Washington Square in North Beach, San Francisco Civic Center Plaza, IBM Headquarters near San Jose and several BART stations. He is often credited along with Church, Garrett Eckbo and Robert Royston as one of the founders of the "California School" of modernism in Landscape Architecture.

<sup>&</sup>lt;sup>49</sup> Biographical summary quoted from :Jones & Stokes, *Bayview Transportation Improvements Project-Evaluation Exemption for Monster Park*, May 15, 2007, pp. 6-7.

# Description

Ping Yuen North occupies the city block bound by Broadway Street (north), Cordelia Street (East), Pacific Avenue (south) and Powell Street (west). Located in Chinatown, a high-density mixed residential/commercial neighborhood, the complex consists of a "C"-shaped landscaped courtyard to the west and a paved service area to the east. Street trees line the west, south and partial north lot lines and the site slopes upward from east to west. Metal security gates and fencing enclose the property along the north, south and east lot lines. The western courtyard contains a playground and basketball court in addition to large paved open spaces. Site plantings are limited to small concrete planters and a continuous planting strip along the western edge of the site.

Constructed of steel and concrete, this compound plan high-rise residential building is eleven stories in height, not including a base entry floor at the ground level. The base is battered and finished with exposed large aggregate cladding that is pierced at regular intervals by rectangular vents. The primary elevation along Pacific Avenue is organized vertically into five bays by stepped piers, and horizontally by grouped bands of seven metal sash fixed/awning windows alternating with unornamented concrete spandrel panels at each floor level. The east elevation is detailed the same as the front elevation though with more bays. Other secondary elevations, including the north elevation and all courtyard-facing elevations on the west side of the complex, feature exterior corridors at each floor. With exception of the east elevation, fenestration on the secondary elevations consists of metal sliding sash windows. Circulation towers attach to both the north and west elevations of the complex (5 total).

#### Condition and Alterations

Ping Yuen North appears to have undergone few exterior modifications and to be in good condition. Information provided by the SFHA indicates that many of the building's exterior balcony drains are blocked with dirt and rusted, causing the surrounding concrete surfaces to spall. Interior issues include an aging plumbing system, corroded window frames and an outdated sprinkler system. According to SFHA records, some of the upgrade and modification work completed from 1992 to 2007 at Ping Yuen North includes site improvements (sidewalk/electrical/exterior painting), roof repair, security and ADA improvements, an elevator upgrade and addition of six new units.

### Evaluation

In their 2002 Historic Resource Evaluation for SFHA Properties, Carey & Co., Inc. found the development ineligible for listing in the NRHP and the CRHR. The report states that,

"...evaluation of this property was based mainly on the third context type, in which distinctive design or physical characteristics are needed to establish historic significance. Additionally, since the property [was not 50-years old], it must have been determined 'exceptionally significant' under this context in order to be found eligible for listing on the NRHP or the CRHR.

While representative of its period, this property's overall architectural design displays no exceptionally notable features. [They] therefore assigned the property

a historic status code of 6Z, indicating that it [was] ineligible for listing on the National Register through a complete evaluation process. Since the CRHR criteria for historic significance are the same as those used for the NRHP, it [was] also [their] opinion that the property is not eligible for listing on the California Register."50

Ping Yuen North was constructed 47 years ago and therefore still does not meet the 50year age requirement for consideration as a historic resource on the NRHP. It also does not display a level of "exceptional" significance that would qualify it for this listing. For the purposes of CEQA however, properties 45 years old or older should be evaluated for significance. Research conducted for the purposes of this evaluation did not provide any indication that Ping Yuen North was associated with events or persons notably significant in National, California or local history. Therefore, since the property is neither architecturally significant nor associated with significant people or events, Circa also finds that the property is not eligible for listing on the California Register of Historical Resources. Since the property is not found to have historical significance, a discussion of integrity is unnecessary.

# Potrero Terrace (1941) - 1095 Connecticut Street

469 Apartments

# Historical Summary

Potrero Terrace was constructed in 1941 and designed in 1939 by Frederick H. Meyer, Warren C. Perry and John Bakewell, Jr. Thomas Church designed the landscaping for the housing development. While Potrero Terrace and Holly Courts were designed at almost the same time, the projects were very different in size and scope. Potrero Terrace had almost four times as many units and the steeply sloping plan prevented the use of an enclosed plan.<sup>51</sup>

# **Description**

Potrero Terrace consists of 469 units in 38 buildings and is set on the south side of Potrero Hill. The housing development is bound by Wisconsin Street (west), 23<sup>rd</sup> Street (north), Texas Street (east) and 26th Street (south) and the 17.6-acre site slopes steeply down from north to south. Each building is situated to follow the natural contours of the site. The development is comprised of 27 one-bedroom units, 387 two-bedroom units and 55 three-bedroom units, all housed in one of three building types (Type E, F or G).

Each building is rectangular in plan, constructed of reinforced, board-form concrete and topped by a hipped, mission tile roof. Due to the steep slope of the site, one elevation of each building is a full three stories, while the other is two stories. The three story

<sup>51</sup> Carey & Co., Inc. Historic Resource Evaluation, Potrero Terrace Housing Development, San Francisco, California (25 May 2001) 5-6. See this report for full developmental history and evaluation.

Pg 22

elevations have a second story balcony enclosed by a metal wire mesh railing. The primary entry doors are solid wood and the second floor balcony doors are glazed aluminum with sidelight and transom. Individual units are accessed from both elevations. Fenestration varies from the original two-over-two double-hung wood sash windows to vinyl double-hung and aluminum sliding sash replacements. The end elevations feature a single entry door with wire mesh railing sheltered by a flat concrete awning projection above.

Circulation paths throughout the development consist of concrete walkways, steps and retaining walls. Other site features include T-shaped clothesline poles and a few mature trees.<sup>52</sup>

#### Condition and Alterations

The property was surveyed and evaluated in the May 2001 *Historic Resource Evaluation*, *Potrero Terrace Housing Development, San Francisco, CA*, prepared by Carey & Co. Inc. At that time, the surveyors found that the building exteriors appeared to be in good condition; however, the original landscape design was not extant. Carey & Co. found that the architectural design of the buildings remained largely intact, however modifications and improvements over time had removed or altered original materials and features. Alterations include interior upgrades (1975), replacement of original wood paneled entry doors with existing solid wood doors and replacement of some original two-over-two wood sash windows with existing aluminum or vinyl sash windows (1978). New metal gutters and downspouts were added in 1993 and exterior security lighting was installed in 1994. Roof repair, floor membrane installation and concrete balcony repairs were undertaken in 2001.<sup>53</sup>

Circa conducted a site visit in September 2008 to reevaluate the condition and integrity of the property. This site visit confirmed that the building exteriors still appear to be in good condition. Many window openings had been covered with plywood boards and the wire mesh railing at the second story balconies had been replaced with new metal railings.

#### **Evaluation**

In their 2001 Historic Resource Evaluation for Potrero Terrace, Carey & Co., Inc. found the development ineligible for listing in the National Register of Historic Places. The report states that, "...though over fifty years old, [Potrero Terrace] is neither architecturally remarkable nor associated with significant people or events, and therefore would not be eligible for listing in the National Register." Dr. Knox Mellon, the State Historic Preservation Officer, supported this assessment in a letter dated 25 September 2001 to Daryl Higashi, Deputy Director of the Mayor's Office of Housing. Dr. Mellon states, "I concur with the determination made by the City that [Potrero Terrace does] not maintain sufficient significance to be eligible for inclusion in the National Register". 54

<sup>53</sup> Ibid, 3.

<sup>&</sup>lt;sup>52</sup> Ibid, 2-3.

<sup>&</sup>lt;sup>54</sup> Dr. Knox Mellon, Office of Historic Preservation in Sacramento, to Daryl Higashi, Mayor's Office of Housing in San Francisco, 25 September 2001 (Letter regarding SFHA properties and historic status).

Circa concurs with the determination made by Carey & Co. and supported by the State Historic Preservation Officer that the Potrero Terrace Housing Development does not maintain sufficient historical significance and is ineligible for listing in the National Register. Though the California Register does have a lower threshold for evaluation of historical integrity than the National Register, the legislation does not state that the California Register has a lower threshold of significance. Therefore, since the property is neither architecturally significant nor associated with notable people or events important in National, California or local history, Circa also finds that the property is not eligible for listing on the California Register of Historical Resources.

# Potrero Annex (1955) - Missouri Street at 23<sup>rd</sup> Street

137 Apartments

# Historical Summary

The Potrero Annex Housing development was designed in 1952 by the architecture firm of Ward & Bolles and landscape architect Douglas Bayliss. Construction began in 1953 and he the development was completed in late 1954. According to the Carey & Co., Inc. report, the site was described by the SFHA as "marginal land which perhaps otherwise would have laid undeveloped for many years" and was chosen because "available sites were becoming increasingly difficult to find." the report continues, "indeed the steeply sloped site proved challenging for designers; the solution was similar to low-density prewar projects in which roads and buildings followed topographical lines while footpaths cut across open areas to provide interior circulation."55

J. Francis Ward designed a number of high-end residential properties in San Francisco between 1920 and World War II. During the war he designed for the Twelfth Navel District and after took a number of commissions from industrial and commercial clients. John S. Bolles was from San Francisco and designed the Ping Yuen housing project as well as the better-known International Business Machines headquarters building in San Jose. Douglas Bayliss is best known as one of the founders of the "California School" of landscape architecture. His projects include the San Francisco civic Center Plaza, Washington Square in North Beach and several BART stations.<sup>56</sup>

# **Description**

Potrero Annex consists of 23 buildings containing 13 one-bedroom units, 46 twobedroom units, 55 three-bedroom units, 18 four-bedroom units, five five-bedroom units and a child care center. Set on a steep 7.24-acre site on the east slope of Potrero Hill, the development is located between Potrero Hill recreation Center and Interstate-280. Two cul-de-sacs, Watchman Way and Turner Terrace, extend east into the development from Missouri Street. Landscape features include concrete sidewalks between buildings, concrete stairs, chain link fencing and some mature trees.

<sup>56</sup> Ibid, 10.

<sup>&</sup>lt;sup>55</sup> Carey & Co., Inc. Historic Resource Evaluation, Potrero Annex Housing Development, San Francisco, California (22 June 2001), 9. See this report for full developmental history and evaluation.

The rectangular plan, wood frame buildings have flat roofs canted at a slight angle and projecting eaves with soffit vent panels. The two- to three-story buildings are glazed with a combination of original two-over-two double-hung wood windows and replacement aluminum sliding sash or double-hung vinyl windows. The east-facing elevations have wood balconies with exposed joists and a closed clapboard rail at the second and third stories. West elevations feature single or paired entries sheltered by a projecting flat awning and the first and second stories are divided by a beltcourse.<sup>57</sup>

### Condition and Alterations

The property was surveyed and evaluated in the June 2001 Historic Resource Evaluation, Potrero Annex Housing Development, San Francisco, CA, prepared by Carey & Co. Inc. At that time, the surveyors found that the building exteriors appeared to be in good condition; however, the original landscape design was not extant. Carey & Co., Inc. found that the architectural design of the buildings remained largely intact, however modifications and improvements over time had removed or altered original materials and features. Alterations include interior upgrades (1973), removal of the latticed metal supports flanking the front entries (n.d.) and the replacement of the original glazed or paneled wood doors with the existing hollow metal doors (n.d.). Many of the original double-hung wood sash windows have been replaced with aluminum sliding or doublehung vinyl sash windows and wood trellises that originally attached to the west elevations at the beltcourse level have been removed. Though the specific dates of these modifications are unknown, most likely occurred around 1980.<sup>58</sup>

Circa conducted a site visit in September 2008 to reevaluate the condition and integrity of the property and found the building exteriors to be in good to fair condition. Plywood boards have been installed over a number of window and door openings. In addition, many other alterations have been made that resulted in a loss of integrity of design materials, setting workmanship and feeling.

## Evaluation

In their 2001 Historic Resource Evaluation for Potrero Annex, Carey & Co., Inc. found the development ineligible for listing in the National Register of Historic Places under any of the criteria. The report also states that, "to be listed in the NRHP, a property must not only be shown to be significant under the established criteria, it must also possess historic 'integrity' [or]...the ability of a property to convey its significance." The report continues, "[w]hile Potrero Annex retains [integrity of] location and association, substantial alterations and lack of original landscaping have compromised the project's design, setting, materials, workmanship and feeling."59

<sup>59</sup> Ibid, 10.

<sup>&</sup>lt;sup>57</sup> Carey & Co., Inc. Historic Resource Evaluation, Potrero Annex Housing Development, San Francisco, California (22 June 2001), 2. See this report for full developmental history and evaluation.

<sup>&</sup>lt;sup>58</sup> Ibid, 2.

Dr. Knox Mellon, the State Historic Preservation Officer, supported this assessment in a letter dated 25 September 2001 to Daryl Higashi, Deputy Director of the Mayor's Office of Housing. Dr. Mellon states, "I concur with the determination made by the City that [Potrero Annex does] not maintain sufficient significance to be eligible for inclusion in the National Register". 60

Circa concurs with the determination made by Carey & Co. and supported by the State Historic Preservation Officer that the Potrero Annex Housing Development does not maintain marked historical significance and is therefore ineligible for listing in the National Register. The Carey & Co. evaluation did not find the property to be historically significant and also noted that the property lacked integrity. As with the National Register, evaluation for eligibility to the California Register requires an establishment of historic significance before integrity is considered. However, the California Register's integrity threshold is slightly lower than the federal level. As a result, some resources that are historically significant but do not meet NRHP integrity standards may be eligible for listing on the California Register. Since the property is neither architecturally significant nor associated with notable people or events important in National, California or local history, a discussion of integrity is unnecessary. As such, Circa finds that the property is also ineligible for listing on the California Register of Historical Resources.

# Sunnydale (1941) - 1654 Sunnydale Avenue

767 Apartments

# Historical Summary

Designed by architects Albert F. Roller and Roland I. Stringham in 1939, this housing development was constructed in 1941. Thomas D. Church designed the original landscape plan. Sunnydale was the largest of the five pre-WWII permanent housing projects. Standardization was one of the key features at this project as it allowed for rapid construction. Contemporary documents refer to the "house a day for 90 days" and were complimentary of the efficiency achievable through the standardized policies of the USHA.<sup>61</sup>

Site planning was another element of Sunnydale that gained a great deal of attention. The super block, a planning concept gaining favor at this time, provided the organizing principle; roads defined large sections of the project while footpaths provided the interior circulation. Giving less land over to roads meant that more could be allocated to play areas, drying yards, and other common areas. A 1941 magazine declared that, "super blocks take the place of the well known chaotic criss-cross of modern speculative subdivision; twenty such blocks would ordinarily cover a comparable area." In comparison, very little attention was given to building design. A SFHA document, in

<sup>60</sup> Dr. Knox Mellon, Office of Historic Preservation in Sacramento, to Daryl Higashi, Mayor's Office of Housing in San Francisco, 25 September 2001 (Letter regarding SFHA properties and historic status).

Pg 26 HRER, 31 March 2009 Circa: Historic Property Development

<sup>&</sup>lt;sup>61</sup> Carey & Co., Inc. *Historic Resource Evaluation, Sunnydale Housing Development, San Francisco, California* (25 May 2001), 6-7. See this report for full developmental history and evaluation.

fact, stated that, "from the architectural point of view, it is the development of the super block and the arrangement of plan that is interesting rather than the buildings themselves."

# Description

Sunnydale housing development consists of 767 units in 90 separate buildings located in Visitacion Valley on a 48.83 acres site bound by John McLaren Park to the north and west, Hahn Street to the east, and Velasco Street to the south. Curvilinear streets wind through the complex. Each building was intentionally oriented according to the slope and aligned with the natural typography in order to reduce the required amount of soil cut and fill and to help prevent erosion. While all buildings are similar in style and materials, there are six different types of buildings within the development, building types A-F. There are six type A buildings, three type B, five type C, seven type D, forty-five type E, and twenty-four type F buildings. Sunnydale has 71 one-bedroom units, 531 two-bedroom units, 150 three-bedroom units and 15 four-bedroom units. The Administration Building at the intersection of Santos Street and Sunnydale Avenue serves as the on-site SFHA property management office and also provides community recreation and health facilities.

The rectangular plan buildings are constructed of reinforced, board-formed concrete, and are topped by side gabled roofs clad in flat tiles. The buildings range from one- to two-stories, with two building types having a single story at the rear and two stories in front because of the sloped site. The original windows have been replaced with aluminum sliding sash and the entry doors are solid wood. Corrugated concrete panels flanking the primary entryways, some upper story windows and elaborate the second story corners of the buildings. Flat concrete awning projections shelter both primary and secondary entry doors. These simple buildings have minimal architectural articulation and detail.

The type A buildings each have eight units, with a one-story upper section and a two-story lower section. The type B buildings, with eleven units each, are a bit longer and also have a one story upper section and a two story lower section. The one-story type C buildings only have three units each. With two full stories at each side, the type D buildings contain four units; the most prevalent type E buildings are just two attached type D buildings, so they have eight units each. The type F buildings, which are the longest, have twelve units each.

The reinforced concrete, two-story Administration Building is a U-shaped building composed of three adjoining gabled buildings. In front of the primary entrance is a black granite Benny Bufano sculpture depicting a woman's head with a bear behind it. Glazing on the front elevation consists of aluminum sash windows; narrow corrugated concrete panels flank the window openings. The building retains some original steel sash casement windows flanked by corrugated concrete panels. A border of the same corrugated concrete panels frames the primary entry.

-

<sup>&</sup>lt;sup>62</sup> Ibid, 7.

The circulation between the buildings consists of concrete walkways, steps and retaining walls. T-shaped pipes with clotheslines strung between, located at the rear elevation of the buildings, are for hanging wash. The landscaping is minimal-between the concrete walkways are a combination of grass lawn and dirt, with some mature trees extant along the curvilinear streets. Paved parking areas are located between some of the buildings.<sup>63</sup>

### **Condition and Alterations**

The property was surveyed and evaluated in the May 2001 Historic Resource Evaluation, Sunnydale Housing Development, San Francisco, CA, prepared by Carey & Co. Inc. At that time, the surveyors found that the building exteriors appeared to be in good condition; however, the original landscape design was not extant with exception of some trees lining major streets. Carey & Co., Inc. found that the architectural design of the buildings remained fairly intact, however certain modifications had removed original material and changed certain character-defining features. At an unknown date, the original steel sash casement windows were removed and replaced with the existing aluminum sash windows. In addition, the original 3-panel wood entry doors have been replaced with the current solid wood doors. The original flat clay tile roofs are currently being replaced with similar flat concrete tiles.

The Administration Building has been heavily altered with new stone cladding surrounding the main west entry, the addition of new entry doors, new gabled canopy over the primary entrance, and the installation of new aluminum windows.

Circa conducted a site visit in September 2008 to reevaluate the condition and integrity of the property. This site visit confirmed that the building exteriors still appear to be in good condition. Though a few window and door openings had been covered with plywood boards, no other major alterations beyond those listed in the Carey & Co. report above were noted.

#### **Evaluation**

In their 2001 Historic Resource Evaluation for Sunnydale, Carey & Co., Inc. found the development ineligible for listing in the National Register of Historic Places. The report states that, "while Sunnydale reflects the 'super-block' approach to site planning on a steep slope, it is not necessarily a distinctive example of this planning type. Architecturally, the buildings are not significant, and there are no historic people or events associated with the complex. Therefore, Sunnydale is not eligible for inclusion in the National Register under any of the NRHP criteria." Dr. Knox Mellon, the State Historic Preservation Officer, supported this assessment in a letter dated 25 September 2001 to Daryl Higashi, Deputy Director of the Mayor's Office of Housing. Dr. Mellon states, "I concur with the determination made by the City that [Sunnydale does] not maintain sufficient significance to be eligible for inclusion in the National Register". 65

<sup>64</sup> Ibid, 8.

<sup>&</sup>lt;sup>63</sup> Ibid, 2-3.

<sup>&</sup>lt;sup>65</sup> Dr. Knox Mellon, Office of Historic Preservation in Sacramento, to Daryl Higashi, Mayor's Office of Housing in San Francisco, 25 September 2001 (Letter regarding SFHA properties and historic status).

Circa concurs with the determination made by Carey & Co. and supported by the State Historic Preservation Officer that the Sunnydale Housing Development does not maintain sufficient historical significance and is ineligible for listing in the National Register. Though the California Register does have a lower threshold for evaluation of historical integrity than the National Register, the legislation does not state that the California Register has a lower threshold of significance. Therefore, since the property is neither architecturally significant nor associated with notable people or events important in National, California or local history, Circa also finds that the property is not eligible for listing on the California Register of Historical Resources.

# Westbrook Apartments (1956) - 90 Kiska Road

225 Apartments

### Historical Summary

Westbrook, originally called Harbor Slope, was designed in 1953-4 by the architectural firm of Ryan & Lee and landscape architects Katy & Paul Steinmetz. Construction was completed in 1956. At the time of construction, the neighborhood consisted of thousands of temporary defense housing units that were slowly giving way to more permanent, family-oriented housing developments. Westbrook was the third of four 1950s-era permanent housing projects to be built in the area, eventually becoming a part of the city's largest and most isolated concentrations of public housing.

The SFHA decided to build Westbrook in late 1952, when officials abandoned plans for one of the original 11 projects, De Haro, because its Potrero Hill site had become too industrialized. The site chosen by the SFHA for Westbrook, adjacent to the new Hunters Point "A" development, contained war-era temporary housing units and was owned by the federal government but SFHA soon received authorization to continue.

In their 1952 Annual Report the SFHA described a similar project, Hunters Point "A," as a "departure from the original reinforced concrete type of building previously constructed in the Public Housing program." Indeed the housing projects planned before the war, including Ping Yuen and North Beach Place, were all of concrete construction. For this project, however, the agency cited the "postwar increase in the cost of construction" and federal per-room limits as reasons for having to "resort to frame and stucco type of building" for all four Hunters Point projects.

Site planning for the Westbrook housing development was based on the "garden-type" plan. Similar to the superblock type popular before the war, roads defined large sections of the development and concrete footpaths provided circulation between the buildings. Allotting less land to vehicular access allowed more space for play areas, drying yards and other common areas. These developments differed from projects in dense urban

areas, such as Ping Yuen and North Beach Place, where buildings were tightly packed into regular city blocks and the perimeter of the development was more defined.<sup>66</sup>

# Description

Westbrook housing development consists of 37 buildings containing four one-bedroom units, 60 two-bedroom units, 116 three-bedroom units and 12 five-bedroom units. The steep 19.1-acre site is bound by Innes Avenue (north), Dormitory Road (east), Kiska Road (south) and Ingalls Street. The rectangular plan buildings are set both perpendicular and parallel to the curved streets that wind through the development. The perpendicularly placed buildings are set into the steep terrain and have stepped foundations to accommodate the grade change. Residents of these buildings are afforded sweeping views of the San Francisco Bay to the north and east. Site features include concrete retaining walls, pathways and stairways with metal pipe handrails.

The one- and two-story wood frame buildings are clad in stucco and topped by gravel clad hipped roofs with moderate eave overhangs. Asphalt shingle-clad pent roofs shelter the apartment entryways and the original windows have been replaced with aluminum double-hung sash. There are nine different plan types within the housing development and, in many of the buildings, the second story is cantilevered out over the first, breaking up the wall plane. The stepped perpendicular buildings feature small front porches with low concrete walls, and the rear elevations have concrete balconies with wire mesh railing. A one-story administration building is located at the southwest corner of the development.<sup>67</sup>

#### Condition and Alterations

The property was surveyed and evaluated in the June 2001 *Historic Resource Evaluation, Westbrook Housing Development, San Francisco, CA*, prepared by Carey & Co. Inc. At that time, the surveyors found that the building exteriors appeared to be in good condition. However, aside from the remaining lawn areas, most of the trees and plantings from the original landscape design were not extant. Carey & Co., Inc. found that the architectural design of the buildings remained fairly intact, however certain modifications over time had removed or altered original features. The original awning and fixed wood sash windows have been replaced with aluminum double hung windows. In addition, the original flat projecting porch roofs over the front entries had been replaced with the existing shingle-clad pent roofs.<sup>68</sup>

Circa conducted a site visit in September 2008 to evaluate the condition and integrity of the property. This site visit found the building exteriors to be in good to fair condition. Some buildings appear to have been recently painted and others are undergoing minor repairs to the stucco cladding. A number of windows have been covered with plywood

-

<sup>&</sup>lt;sup>66</sup> Carey & Co., Inc. *Historic Resource Evaluation, Westbrook Housing Development, San Francisco, California* (22 June 2001), 9-10. See this report for full developmental history and evaluation.

<sup>&</sup>lt;sup>67</sup> Ibid, 2.

<sup>&</sup>lt;sup>68</sup> Ibid. 2.

boards and the units appear to be vacant. No major alterations other than those described in the Carey & Co. evaluation above were noted.

### Evaluation

In their 2001 Historic Resource Evaluation for Westbrook, Carey & Co., Inc. found the development ineligible for listing in the National Register of Historic Places under any of the criteria. The report also states that, "to be listed in the NRHP, a property must not only be shown to be significant under the established criteria, it must also possess historic 'integrity' [or]...the ability of a property to convey its significance." The report continues, "[w]hile Westbrook retains its location and association, substantial alterations and lack of original landscaping have compromised the project's design, setting, materials, workmanship and feeling".<sup>69</sup>

Dr. Knox Mellon, the State Historic Preservation Officer, supported this assessment in a letter dated 25 September 2001 to Daryl Higashi, Deputy Director of the Mayor's Office of Housing. Dr. Mellon states, "I concur with the determination made by the City that the [Westbrook Apartments do] not maintain sufficient significance to be eligible for inclusion in the National Register". Circa concurs with the determination made by Carey & Co. and supported by the State Historic Preservation Officer that Westbrook does not maintain marked historical significance and is therefore ineligible for listing in the National Register.

The Carey & Co. evaluation did not find the property to be historically significant and also noted that the property lacked integrity. As with the National Register, evaluation for eligibility to the California Register requires an establishment of historic significance before integrity is considered. However, the California Register's integrity threshold is slightly lower than the federal level. As a result, some resources that are historically significant but do not meet NRHP integrity standards may be eligible for listing on the California Register. Since the property is neither architecturally significant nor associated with notable people or events important in National, California or local history, a discussion of integrity is unnecessary. Circa finds that the property is also ineligible for listing on the California Register of Historical Resources.

# Alemany (1955) - 956 Ellsworth Street

157 Apartments

### Historical Summary

Alemany was one of the original 11 public housing developments planned by the SFHA but not constructed until after World War II. The project was reactivated in 1952 and opened to new residents in 1955. Milton T. Pflueger was the architect for the project and Douglas Bayliss designed the landscape. Alemany was Pflueger's only public housing

<sup>&</sup>lt;sup>69</sup> Ibid, 10.

<sup>&</sup>lt;sup>70</sup> Dr. Knox Mellon, Office of Historic Preservation in Sacramento, to Daryl Higashi, Mayor's Office of Housing in San Francisco, 25 September 2001 (Letter regarding SFHA properties and historic status).

project and Bayliss designed a number of landscape plans for SFHA in the post-war years. At the time of construction, Alemany was located directly across from the temporary defense housing development, Guam Village. Interstate-280 was built in 1958 through the land made available by the clearing of Guam Village and today defines the southern edge of the Alemany housing development.<sup>71</sup>

## **Description**

Alemany is comprised of one administration building and 157 residential units in 24 separate buildings; there are 13 one-bedroom units, 96 two-bedroom units and 48 three-bedroom units. Set on a narrow 7.79-acre site between I-280 (south) and a steep rise to Holly Park (north), the housing project abuts St Mary's Park to the west and is bisected by Ellsworth Street, which curves through the development from Alemany Blvd at the south. Most buildings are located on the south side of Ellsworth Street and six of the buildings in this area are set at alternating 45-degree angles to the street, creating triangular courtyards between the buildings for common yard space and playgrounds.

The buildings are wood frame, two- and three-story buildings that are clad in a combination of stucco and wood clapboard siding and topped by a hipped roof. Two main building types make up the complex: two-story buildings with front entries accessed by a concrete sidewalk and three-story buildings with entries accessed by exterior corridors and front entry steps. The primary entries of each building consist of a solid wood door with an aluminum slider sidelight. Fenestration consists primarily of aluminum sliding sash windows. The corners of both building types have a slightly projecting upper level supported on the side elevations by projecting beam ends.

Landscape features include courtyards between buildings with raised concrete planters, playground equipment, a basketball court, laundry drying areas, garbage collection areas and patches of lawn. Within the triangular courtyards are paired rear entries with metal gates separating small rear yards.<sup>72</sup>

## **Condition and Alterations**

The property was surveyed and evaluated in the June 2001 Historic Resource Evaluation, Alemany Housing Development, San Francisco, CA, prepared by Carey & Co. Inc. At that time, the surveyors found that the building exteriors appeared to be in good condition; however, the original landscape design was not extant. Carey & Co., Inc. found that original architectural design of the buildings to be severely impacted because certain modifications and improvements had removed a significant amount of original features. Alterations include replacement of the original glazed or wood paneled entry doors with the existing hollow metal doors, replacement of wood awning windows with aluminum sliding sash windows, and the addition of postmodern-style gabled projections and full-length exterior corridors were added to the front elevations of all three story buildings. Additionally, asphalt shingle-clad canopies were attached over the primary

<sup>72</sup> Ibid, 2.

<sup>&</sup>lt;sup>71</sup> Carey & Co., Inc. *Historic Resource Evaluation, Alemany Housing Development, San Francisco, California* (22 June 2001), 9-10. See this report for full developmental history and evaluation.

entrances of every two-story building. One building, a two-story building at the west end of the development, has been demolished.<sup>73</sup>

Circa conducted a site visit in September 2008 to reevaluate the condition and integrity of the property. This site visit found the building exteriors to be in excellent condition. No major alterations other than those described in the Carey & Co. evaluation above were noted.

#### **Evaluation**

In their 2001 Historic Resource Evaluation for Alemany, Carey & Co., Inc. found the development ineligible for listing in the National Register of Historic Places under any of the Criteria for listing. The report also states that, "to be listed in the NRHP, a property must not only be shown to be significant under the established criteria, it must also possess historic 'integrity' [or]...the ability of a property to convey its significance." The report continues, "While Alemany retains its location and association, substantial alterations and lack of original landscaping have compromised the design, materials, workmanship and feeling [of the property]. The project's setting has been negatively impacted by the construction of Interstate-280 nearby.<sup>74</sup>

Dr. Knox Mellon, the State Historic Preservation Officer, supported this assessment in a letter dated 25 September 2001 to Daryl Higashi, Deputy Director of the Mayor's Office of Housing. Dr. Mellon states, "I concur with the determination made by the City that [Alemany does] not maintain sufficient significance to be eligible for inclusion in the National Register". Circa concurs with the determination made by Carey & Co. and supported by the State Historic Preservation Officer that the Alemany Housing Development does not maintain marked historical significance and is therefore ineligible for listing in the National Register.

As noted above, the Carey & Co. evaluation stated that the property had undergone significant alterations and lacked integrity. As with the National Register, evaluation for eligibility to the California Register requires an establishment of historic significance before integrity is considered. However, the California Register's integrity threshold is slightly lower than the federal level. As a result, some resources that are historically significant but do not meet NRHP integrity standards may be eligible for listing on the California Register. Since the property is neither architecturally significant nor associated with notable people or events important in National, California or local history, a discussion of integrity for the purposes of the California Register is unnecessary. As such, Circa finds that the property is also ineligible for listing on the California Register of Historical Resources.

<sup>&</sup>lt;sup>73</sup> Ibid, 2-3.

<sup>&</sup>lt;sup>74</sup> Ibid, 10-11.

<sup>&</sup>lt;sup>75</sup> Dr. Knox Mellon, Office of Historic Preservation in Sacramento, to Daryl Higashi, Mayor's Office of Housing in San Francisco, 25 September 2001 (Letter regarding SFHA properties and historic status).

# Hunters Point East (A-E) (1953) - Kirkwood Ave. at Dormitory Road Hunters Point West (A-UW/LW) (1953) - 1065 Oakdale Avenue

213 Apartments Total

# Historical Summary

The Hunter's Point "A" housing development was designed in 1951-2 by architect Angus McSweeny and construction was completed in 1953. McSweeny designed two housing projects for the SFHA, the other being Hunters Point "B" of 1959. He is best known for his collaboration with Paul Ryan and John Michael Lee on the design of St. Mary's cathedral. At the time of construction, the neighborhood consisted of thousands of temporary defense housing units that were slowly giving way to more permanent, familyoriented housing developments. Hunters Point "A" was the first of four 1950s era permanent housing projects to be built in the area, eventually becoming a part of the city's largest and most isolated concentrations of public housing.<sup>76</sup>

In their 1952 Annual Report the SFHA described Hunters Point "A" as a "departure from the original reinforced concrete type of building previously constructed in the Public Housing program." Indeed the housing projects planned before the war, including Ping Yuen and North Beach Place, were all of concrete construction. For this project, however, he agency cited the "postwar increase in the cost of construction" and federal per-room limits as reasons for having to "resort to frame and stucco type of building."<sup>77</sup>

Site planning for the Hunters Point "A" housing development was based on the "gardentype" plan. Similar to the superblock type popular before the war, roads defined large sections of the development and concrete footpaths provided circulation between the buildings. Allotting less land to vehicular access allowed more space for play areas, drying yards and other common areas. These developments differed from projects in dense urban areas, such as Ping Yuen and North Beach Place, where buildings were tightly packed into regular city blocks and the perimeter of the development was more defined. Compared to low-density, pre-war projects like Sunnydale and Potrero Terrace, the designers for Hunters View appear to have focused less on topography and more on picturesque placement of the buildings and intent to take advantage of the sweeping views offered of the San Francisco Bay to the east.<sup>78</sup>

### **Description**

This housing development is comprised of three sections that are referred to as Upper West (UW), Lower West (LW) and East (E). The adjoining UW and LW sections are bound by Navy Road (northeast), Griffith Street (southeast), Palou Avenue (southwest) and Ingalls Street (southeast). Section UW has five buildings with 20 two-bedroom units, six three-bedroom units, and four four-bedroom units. Section LW has 12 buildings containing 13 one-bedroom units, 58 two-bedroom units, 16 three-bedroom units, six

<sup>78</sup> Ibid, 10.

Pg 34

<sup>&</sup>lt;sup>76</sup> Carey & Co., Inc. Historic Resource Evaluation, Hunters Point "A" Housing Development, San Francisco, California (22 June 2001), 9-10. See this report for full developmental history and evaluation.

<sup>&</sup>lt;sup>77</sup> Ibid, 10.

four-bedroom units, nine five-bedroom units, and one six-bedroom unit. Hunters Point East is bound by Innes Avenue (northeast), Earl Street (southeast), Kirkwood Avenue (southwest) and Dormitory Road (northwest). This section consists of ten buildings containing four one-bedroom units, 44 two-bedroom units, 13 three-bedroom units and 19 four-bedroom units. Between the buildings are common yard areas with concrete sidewalks and stairs, laundry drying areas and playgrounds.

Each section is comprised of long, two- and three-story rectangular buildings, many of which have smaller rectangular wings attached at the corner. These wood frame buildings have slightly hipped roofs and moderate eave overhangs and are clad in a combination of stucco and wood board and batten panels. The five, two story UW buildings have large glazed bay projections that are not original. A basketball court, community center, and large open common areas are located in the LW section. All buildings have replacement aluminum awning and double hung sash windows. Many units have front yards surrounded by wood or vinyl picket fences and a shed roof supported by simple wood posts over the primary entry door. One- to three-story wood staircases attach to the buildings located on more of an incline. Concrete planters and metal pipe railing are located throughout the housing development.

### **Condition and Alterations**

The property was surveyed and evaluated in the June 2001 *Historic Resource Evaluation*, *Hunters Point "A" Housing Development, San Francisco, CA*, prepared by Carey & Co. Inc. At that time, the surveyors found that the building exteriors appeared to be in good condition; however, aside from the remaining lawn areas, the original landscape design was not extant. Carey & Co., Inc. found that original architectural design of the buildings remained fairly intact, however certain modifications had removed original features. Alterations include replacement of the original wood paneled entry doors with the current solid wood doors (n.d.) and replacement of the original awning, hopper and fixed wood sash windows with the existing aluminum sliding sash. The open wood stairways that extend from the front elevations of several buildings were added at an unknown date, as were the glazed bay projections at the rear elevations of several buildings. In addition, the original flat concrete roofs over the front entries have been replaced with asphalt shingle-clad pent roofs supported by wood posts. According to SFHA records, most alterations probably occurred around 1978 and 1983.<sup>79</sup>

Circa conducted a site visit in September 2008 to evaluate the condition and integrity of the property. This site visit found the building exteriors to be in good to fair condition. Many window openings have been covered with plywood boards and the units appear to be vacant. White vinyl picket fencing was installed in the front yards of many Hunters Point West units in August 2008 and are already showing signs of vandalism. No major alterations other than those described in the Carey & Co. evaluation above were noted.

-

<sup>&</sup>lt;sup>79</sup> Ibid, 3.

#### Evaluation

In their 2001 Historic Resource Evaluation for Hunters Point "A", Carey & Co., Inc. found the development ineligible for listing in the National Register of Historic Places under any of the criteria. The report also states that, "to be listed in the NRHP, a property must not only be shown to be significant under the established criteria, it must also possess historic 'integrity' [or]...the ability of a property to convey its significance." The report continues, "[w]hile Hunters Point "A" retains its location and association, substantial alterations and lack of original landscaping have compromised the project's design, setting, materials, workmanship and feeling.

As noted, the Carey & Co. evaluation stated that the property had undergone significant alterations and lacked integrity. As with the National Register, evaluation for eligibility to the California Register requires an establishment of historic significance before integrity is considered. However, the California Register's integrity threshold is slightly lower than the federal level. As a result, some resources that are historically significant but do not meet NRHP integrity standards may be eligible for listing on the California Register. The archival research completed for the purposes of this review did not uncover any additional information linking the property to events or people notably significant to California or local history. Since the property is neither associated with notable people or events nor architecturally significant in National, California or local history, a discussion of integrity for the purposes of the California Register is unnecessary. As such, Circa finds that the property is also ineligible for listing on the California Register of Historical Resources.

# **Hunters View (1956) - 112 Middle Point Road**

325 Apartments

#### Historical Summary

Donald Beach Kirby & Associates designed the Hunters View housing project in 1953-4 and the firm of French, Jones, Laflin & Associates designed the landscape. Construction of the approximately 300 units began in 1954 and was completed in 1956. By that time, the Hunters Point neighborhood had already begun its transition from a temporary defense worker population to a more permanent residential neighborhood. Hunters View was the second of four SFHA housing developments built in the area.

In their 1952 *Annual Report* the SFHA described the design of a similar development, Hunters Point "A," as a "departure from the original concrete type of building previously constructed in the Public Housing program." The agency cited the "postwar increase in the cost of construction and federal per-room limits as reasons for having to resort to frame and stucco type of building."

<sup>&</sup>lt;sup>80</sup> Carey & Co., Inc. *Historic Resource Evaluation, Hunters View Housing Development, San Francisco, California* (26 July 2001), 11-12. See this report for full developmental history and evaluation. Quotes from San Francisco Housing Authority, Annual Report (1952), 3.

Site planning for the Hunters View housing development was based on the "garden-type" plan. Similar to the superblock type popular before the war, roads defined large sections of the development and concrete footpaths provided circulation between the buildings. Allotting less land to vehicular access allowed more space for play areas, drying yards and other common areas. These developments differed from projects in dense urban areas, such as Ping Yuen and North Beach Place, where buildings were tightly packed into regular city blocks and the perimeter of the development was more defined. Compared to low-density, pre-war projects like Sunnydale and Potrero Terrace, the designers for Hunters View appear to have focused less on topography and more on picturesque placement of the buildings and intent to take advantage of the stunning views offered of the San Francisco Bay to the east.<sup>81</sup>

# Description

Completed in 1956, the Hunters View housing development consists of 55 buildings containing 10 one-bedroom units, 130 two-bedroom units, 112 three-bedroom units, 64 four-bedroom units and 9 five-bedroom units. Set on a steeply sloping 17.15-acre site, the buildings overlook San Francisco Bay to the east. Middle Point road bisects the property and the buildings are situated around a simple network of roads: three cul-de-sacs to the east of Middle Point Road and the West Point Road loop to the west. Site features include a circulation network of concrete sidewalks and stairs, clothesline areas and common areas with playground equipment.

The rectangular plan buildings are clad in a combination of stucco and vertical board and batten and are topped by flat roofs with projecting eves. The two and three-story wood frame buildings are glazed with replacement one-over-one double-hung and sliding sash aluminum windows. The long elevations are broken up by upper level projections at either end of the building and the metal fire escapes have corrugated metal at the balconies. Asphalt shingle clad shed roofs shelter the primary entries.

The community center features alternating roof sections - the two end sections are gabled, while the center roof plane slants to the east. A playground surrounded by chain link fencing is set to the north of the community center and a basketball court is located to the south.<sup>82</sup>

# **Condition and Alterations**

The property was surveyed and evaluated in the July 2001 Historic Resource Evaluation, Hunters View Housing Development, San Francisco, CA, prepared by Carey & Co. Inc. At that time, the surveyors found that the building exteriors appeared to be in fair to poor condition and the original landscape design was not extant. Carey & Co., Inc. found that original architectural design of the buildings remained fairly intact, however certain modifications had removed or altered original features. Alterations include replacement of the original wood entry doors with the current solid wood doors and the original wood casement windows with aluminum sliding sash windows. Three 3-story buildings were

<sup>&</sup>lt;sup>81</sup> Ibid, 12.

<sup>&</sup>lt;sup>82</sup> Ibid, 2-3.

demolished for construction of the community center, playground and basketball court. Most alterations likely occurred around 1982. The report states that many apartments at the time of the survey appeared to be suffering from neglect. "Numerous apartments had been broken into, resulting in damage to the windows and interior and ultimately the boarding up of all apartment openings. In addition, some apartments show signs of significant fire damage and damage to exterior elements." 83

Circa conducted a site visit in September 2008 to reevaluate the condition and integrity of the property and found the building exteriors to be in good to fair condition. A number of window and door openings had been covered with plywood boards and some buildings also appeared to be suffering from neglect. No major alterations other than those described in the Carey & Co. evaluation above were noted.

#### Evaluation

In their 2001 Historic Resource Evaluation for Hunters View, Carey & Co., Inc. found that neither the Hunters View property as a whole nor any of the individual buildings is eligible for listing in the in the National Register or the California Register for association with a significant event or person, or for its architectural value or information potential. Furthermore, the property was found to have significantly diminished levels of integrity.

Dr. Knox Mellon, the State Historic Preservation Officer, supported this assessment in a letter dated 25 September 2001 to Daryl Higashi, Deputy Director of the Mayor's Office of Housing. Dr. Mellon states, "I concur with the determination made by the City that [Hunters View does] not maintain sufficient significance to be eligible for inclusion in the National Register". A Circa concurs with the determination made by Carey & Co. and supported by the State Historic Preservation Officer that the Hunters View Housing Development does not maintain marked historical significance and is therefore ineligible for listing in the National Register.

As noted above, The Carey & Co. evaluation stated that the property had undergone significant alterations and lacked integrity. As with the National Register, evaluation for eligibility to the California Register requires an establishment of historic significance before integrity is considered. However, the California Register's integrity threshold is slightly lower than the federal level. As a result, some resources that are historically significant but do not meet NRHP integrity standards may be eligible for listing on the California Register. Since the property is neither architecturally significant nor associated with notable people or events important in National, California or local history, a discussion of integrity for the purposes of the California Register is unnecessary. As such, Circa finds that the property is also ineligible for listing on the California Register of Historical Resources.

<sup>&</sup>lt;sup>83</sup> Ibid, 3.

<sup>&</sup>lt;sup>84</sup> Dr. Knox Mellon, Office of Historic Preservation in Sacramento, to Daryl Higashi, Mayor's Office of Housing in San Francisco, 25 September 2001 (Letter regarding SFHA properties and historic status).

# Alice Griffith (1962) - Griffith Street at Gilman Street

254 Apartments

# Historical Summary

Hertzka & Knowles and H.C. Baumann Associated Architects designed the Double Rock Low Rent Housing Project in 1953-4 and Douglas Bayliss was retained as the landscape architect for the project. Construction of the approximately 250 units began in 1960 and was completed in October 1962. Initially referred to as Double Rock, after the earlier temporary war housing development on the site, the project was later renamed to honor former SFHA board member Alice Griffith. Griffith actively opposed the SFHA's restrictive placement known as "neighborhood patterns." This policy allowed settlement within the housing projects only if the applicant reflected the predominate ethnicity of the neighborhood, or if they were White. In spite of the fact that the majority of the tenants were African-Americans who had difficulty finding housing because of rampant racial discrimination, only one permanent housing project, located in the Western Addition, was open to Blacks. The "neighborhood patterns" policy was the City's way to segregate housing in practice while condemning the practice in theory. Alice Griffith resigned her post over the matter and became a voice opposing the policy in public debate. See

Wayne Solomon Hertzka and William Howard Knowles formed Hertzka & Knowles, the San Francisco-based architecture firm in 1932. Hertzka, a Washington native born in 1907, earned his masters degree in architecture from MIT in Cambridge and became a registered architect in California in 1956. Knowles, born in 1909, completed his undergrad work at UC Berkeley and also earned his masters degree in architecture from MIT in 1932. Together the architects worked on a number of projects including 1 Bush Plaza, Anza Elementary School, the Mission BART stations and the Hotel Empire in San Francisco.

Herman C. Baumann started his architectural practice in San Francisco in 1924. A prolific architect, Baumann designed hundreds of apartment buildings in the Bay Area over his career. He also designed hotels and commercial buildings in San Francisco, Oakland and Sacramento. During WWII, Baumann held a contract with the U.S. Navy Bureau of Yards and Docks, designing a number of buildings at Mare Island and other Naval outposts in the Bay Area. After the war, Baumann designed several multi-family housing projects. He is likely best known for his Art Deco apartment houses such as 1895 Pacific Avenue and 1950 Clay Street in San Francisco and the striking Bellevue-Staten apartment building in Oakland.

Douglas Bayliss is best known for his work in the "California School" of landscape architecture in which the more structured Beaux-Arts conventions were replaced with an approach that centered on the California climate and lifestyle. Bayliss graduated with a

<sup>86</sup> Ibid, p. 177.

<sup>&</sup>lt;sup>85</sup> City and County of San Francisco, Planning Department, *Hunters Point Shipyard Reuse FEIR, Appendix E*, certified February 8, 2000, File No.1994.061E, p. E15 and Albert Broussard, *Black San Francisco: The Struggle for Racial Equality in the West, 1900-1954*, 1993, p. 222.

Landscape Architecture degree from the University of California, Berkeley in 1941 and began working with Thomas Church. It was during his tenure in Church's firm that several government-funded housing projects were designed. Bayliss opened his own firm with wife Maggie Bayliss after the war and his projects over the next two decades included Washington Square in North Beach, San Francisco Civic Center Plaza, IBM Headquarters near San Jose and several BART stations. He is often credited along with Church, Garrett Eckbo and Robert Royston as one of the founders of the "California School" of modernism in Landscape Architecture.

# Description

The Alice Griffith Housing Development sits on a single large parcel in the Bayview-Hunters Point neighborhood of San Francisco. Set on a rise overlooking Monster Park to the south, the development is generally bound by Carroll Avenue (north), Arelious Walker Drive (east), Gilman Avenue (south) and Hawes Street (west). A guard kiosk secures the property's Fitzgerald Avenue entrance at Cameron Way. The housing stock consists of 33 apartment buildings, constructed from standardized plans using five slightly different building types. The six Type A apartment and eight Type B buildings contain six apartments each, the four Type C buildings and seven Type E buildings have ten apartments per building, and the eight Type D buildings each contain seven apartments.

The buildings line a simple circulation network of streets including Doublerock Street, a cul-de-sac named after the geologic formation visible at low tide nearby. (This is also the name of the war housing development that occupied this site during WWII.) Rectangular in plan, the concrete buildings are topped by a side facing, gravel covered gable roof and exterior walls are clad primarily in stucco with board and batten panels surrounding the second-story windows. The number of windows per building varies by building type, though the metal sash windows are consistent throughout. These are three-lite vertical windows with central awning sash at the ground level and two-lite windows at the upper level with fixed transom and lower awning sash. Each building has a concrete front walk and entry step and a rear, shared rectangular concrete patio with concrete planters and clotheslines. Simple flat roofs project over both the front and rear entry porches. A community garden and basketball court are located along the east side of the development, and the modern Alice Griffith Opportunity Center building is located at the southeast corner, adjacent to the development's Griffith Street entrance.

### **Condition and Alterations**

In their 2001 evaluation of the housing development, Carey & Co. reported the property to have been in good condition. Circa conducted a site visit in July 2008 to reevaluate the condition of the property and found the development be in good to fair condition. The housing development was completed in 1962 and rehabilitated in 1980. Common alterations include installation of metal screen doors and window bars at the first floor windows. A number of the original board-and-batten panels have been replaced with plain painted plywood boards or T-111 panels. Some window and door openings have been covered with plywood panels and a number of units have been removed from use.

Though the original concrete planters are extant throughout the complex, most of the original planting material has been lost.

### Evaluation

Carey & Co.'s 2001 evaluation for Alice Griffith was based primarily on architecture/design (Criterion 3/C). At that time, the property was not yet fifty years old and therefore would have had to exhibit "exceptional significance" in order to be found eligible for listing on the National or California registers. The report states, "While the property is representative of its period, this property's overall architectural design displays no exceptionally notable features". The property was found ineligible for listing on the National or California registers. To supplement this cursory evaluation, Circa has completed the following evaluation of the property using National and California criterion.

#### **Circa Evaluation**

At the time of this writing, the Alice Griffith public housing is 46 years old. In general, in order to qualify for listing on the National or California Registers, a property must be 50 years old, meet one of the four criteria for significance and retain integrity. Unless the property demonstrates exceptional significance, a property less than 50 years old is not eligible for listing. However, the California Office of Historic Preservation recommends the recordation of properties 45 years or older, recognizing that there is commonly a five year lag between resource identification and the date that planning decisions are made. As criterion for the NRHP and the CRHR are the same, an evaluation using both is provided below:

Under Criterion A/1, archival research yielded no information indicating that Alice Griffith Housing Development is strongly associated with an event or pattern of events important to local or regional history, or to the cultural heritage of California or the United States. The development was one of a number of housing developments constructed as part of SFHA's post WWII campaign to replace temporary war housing and address the need for public housing in the city. As mere association with historic events or trends is not enough to qualify under this criterion, and the property's specific association must be considered important as well, the development does not appear to be eligible for listing under Criterion A/1.

The subject property also does not appear to be eligible under Criterion B/2 for association with persons significant in local, state or national history. Although later named for former SFHA board member Alice Griffith, the housing equality advocate died in 1959 and never lived at the housing development. The property is not directly associated with Griffith's productive life and is therefore not eligible for listing under Criterion B/2.

The subject property does not notably embody the distinctive characteristics of a type, period, region or method of construction, or represent the work of a master or possess high artistic values. While representative of its period, the overall architectural design displays no exceptional design characteristics. Further, though the property was designed

by notable architects and a well-known landscape architect, it is not particularly illustrative of any one of their characteristic design styles. A property is not eligible as the work of a master simply because it was designed by a prominent architect and the subject property does not appear to be eligible under Criterion C/3.

Archival research provided no indication that the property has the potential to yield exceptionally important information important to prehistory or history, therefore the property is not eligible for the CRHR under Criterion D/4.

# Rosa Parks Senior Apartments (1961) - 1251 Turk Street

198 Apartments

## Historical Summary

Originally known as the Yerba Buena Plaza Annex, this 11-story, cast concrete hi-rise apartment building was originally designed by the architectural firm of Spencer & Ambrose and the original landscape planned by Thomas D. Church. The architects were contracted in February 1956, though the building was not completed until September 1961. The 211-unit housing development, opened in the same year as another hi-rise concrete apartment building in Chinatown, Ping Yuen Annex (North). Both buildings are representative of the type of hi-density urban housing developments that dominated public housing construction through the 1960s and 1970s.

A native of Tulare, California, William Clement Ambrose was born in 1888. After attending the University of California Berkeley's School of Architecture, Ambrose's first practical job experience after graduation in 1910 was assisting architect Willis Polk in the rebuilding campaign that followed the 1906 earthquake and fire. After several years of study and travel abroad, Ambrose entered the infantry in World War I. Upon return to San Francisco after the war, he joined the staff of city architect John Reid Jr. Ambrose opened his own office in 1926 and later formed a partnership with Eldridge T. Spencer, another California native and graduate of the UC Berkeley Architecture program. Spencer graduated from the program in 1917 and flew in the Army Signal corps in World War I. Following his military duty, he attended and graduated from the Ecole des Beaux Arts in Paris in 1925.<sup>87</sup>

The architectural partnership of Spencer & Ambrose formed in the mid 1940s and the firm was responsible for a number of prominent Bay Area commissions including the University of California Davis Plant Sciences Building and the North Point Sewage Treatment Plant and the Home Economics Building on the US Berkeley Campus. Spencer was a founder of the Stanford University planning office played a major role in shaping the post-war development of its campus. The firm of Spencer & Ambrose designed a number of buildings for the University including the W.W. Hansen Laboratories (Microwave "Linear Accelerator" Lab and High Energy Physics Lab) and

\_\_\_

<sup>&</sup>lt;sup>87</sup> San Francisco Chronicle, "Eldridge T. Spencer (obit.)," 25 September 1978. Also: San Francisco Chronicle, "William Ambrose Dies," 7 March 1962.

the Ginzton Laboratory, the Organic Chemistry Building, and campus residential buildings, Crothers, Stern and Wilbur Halls.<sup>88</sup>

Ambrose served as a lecturer for the University of California's Extension division and as a member of the State Board of Architectural Examiners from 1943-1951. He was a member of the Northern California chapter of the American Institute of Architects and was made a fellow of the organization in recognition of his service to the institute. William Ambrose died in March of 1962 at the age of 73. Eldridge Spencer retired from his San Francisco practice in 1972, but remained active until his death in 1978 with the Palo Alto firm that bore his name, Spencer & Associates.<sup>89</sup>

Thomas D. Church, a prominent and prolific Bay Area landscape architect, designed the original landscaping for the housing development. Church is considered a pioneer in modern landscape architecture and designed landscapes for as many as 2,000 private gardens, housing developments, corporate and college campuses and other well-known commissions such as the Memorial Court garden at the san Francisco War Memorial and Performing Arts Center and the Sunset magazine headquarters in Menlo Park.<sup>90</sup>

# **Description**

Occupying an entire city block, the Rosa Parks Senior Apartments housing development is bound by Turk Street (north), Buchanan Street (east), Golden Gate Avenue (south) and Webster Street (west). The complex is enclosed by a steel perimeter fence and includes both the multi-story apartment building and another one-story building at the southeast corner of the site. The smaller building is leased to the Parks and Recreation Department and used as the Senior Recreation Center. Paved pedestrian pathways and common areas with benches and site features including covered sitting areas with trellises, raised planting beds and playground areas are located to the south, east and west of the main building. Parking areas for residents and staff are set along the north side of the property.

The 11-story apartment building is constructed of board-formed reinforced concrete and is topped by a flat roof with a simple cornice. Its long primary elevation faces Turk Street and two residential wings project to the south. The exterior walls at the first two stories are covered with stucco and painted. A concrete stringcourse runs along the top of the stucco-clad portions and another one encircles the top of the building, just above the tenth story. The concrete on the remaining wall surfaces has been scored, creating square and rectangular panels, painted in shades of white, gray and yellow. Paired, full height window surrounds with stamped spandrel panels are located on all secondary elevations though most windows remain unframed. Glazing on the front elevation consists of a combination of metal hopper, sliding and fixed sash windows; secondary elevations have aluminum sliding, fixed and casement windows.

<sup>89</sup> Ibid.

<sup>88</sup> Ibid.

<sup>&</sup>lt;sup>90</sup> Carey & Co., Inc. *Historic Resource Evaluation, Hunters View Housing Development, San Francisco, California* (26 July 2001), 11-12.

#### Condition and Alterations

The subject property was completely remodeled by the San Francisco-based architecture firm of Marquis Associates in 1984. Richard Schadt Associates, Inc. also rehabilitated the landscape at this time. This remodel transformed what was by the 1980s a deteriorated family housing project, into a senior housing community. Originally, the front elevation (along Turk Street) and the rear interior elevations facing the west rear courtyard, featured open circulation corridors, running in long horizontal bands across the facades. Open, full-height stairwells were located at either end of the main building mass as well as at the ends of the rear exposed corridors. The 1984 rehabilitation enclosed these open circulation ways to provide greater security for the residents and added exterior elements such as the upper cornice and stringcourse as well as the two-story applied stucco facade around the base of the building. The one-story, stucco-clad elements such as the gatehouse and arcade at the primary entrance, as well as the sunroom additions and sheltered seating areas in the south courtyard were also added at the time of the 1984 renovation. A number of original windows and doors were also replaced at this time.

#### **Evaluation**

Rosa Parks Senior Apartments housing development has not been previously evaluated for listing on the National or California Registers or for local listing.

At the time of this writing, the Rosa Parks senior housing is 47 years old. In general, in order to qualify for listing on the National or California Registers, a property must be 50 years old, meet one of the four criteria for significance and retain integrity. Unless the property demonstrates exceptional significance, a property less than 50 years old is not eligible for listing. However, the California Office of Historic Preservation recommends the recordation of properties 45 years or older, recognizing that there is commonly a five year lag between resource identification and the date that planning decisions are made. As criterion for the NRHP and the CRHR are the same, an evaluation using both is provided below:

Under Criterion A/1, archival research yielded no information indicating that Rosa Parks Senior Housing is strongly associated with an event or pattern of events important to local or regional history, or to the cultural heritage of California or the United States. The development was one of a number of housing developments constructed as part of SFHA's post-WWII campaign to replace temporary war housing and address the need for public housing in the city. As mere association with historic events or trends is not enough in and of itself, to qualify under this criterion, and the property's specific association must be considered important as well, the development does not appear to be eligible for listing under Criterion A/1.

The subject property also does not appear to be eligible under Criterion B/2 for association with persons significant in local, state or national history. Though originally designed by prominent Bay Area architects Spencer & Ambrose and Landscape Architect Thomas Church, better examples of their work exist within the Bay Area. Further, the property has been significantly altered from its original design. The property is therefore not eligible for listing under Criterion B/2.

The subject property does not notably embody the distinctive characteristics of a type, period, region or method of construction, or represent the work of a master or possess high artistic values. While representative of its period, the overall architectural design displays no exceptional design characteristics. Despite its original design by Spencer & Ambrose and Thomas Church, a property is not eligible as the work of a master simply because it was designed by a prominent architect and the subject property does not appear to be eligible under Criterion C/3.

Archival research provided no indication that the property has the potential to yield exceptionally important information important to prehistory or history, therefore the property is not eligible for the CRHR under Criterion D/4.

Furthermore, in order for a property to be eligible for the NRHP/CRHR it must enough integrity to represent its historical value. The 1984 rehabilitation of the property significantly diminished the property's integrity of design, workmanship, association and material. As the property does not possess marked historical significance and also does not retain integrity, it does not appear to be eligible for listing on the NRHP or the CRHR.

# Velasco (1962) - Velasco Avenue at Castillo Street

18 Apartments

### Historical Summary

Originally known as the Hayes Valley Apartments, Velasco housing development appears to have been one of three housing developments designed in 1960 and constructed in 1962. The Hayes Valley Apartments are referred to as "Site A" on the original plan drawings, the umbrella project referred to by the SFHA as "Project No. CAL. 1-18(7) A, B & C". Designed by architect William Mooser Jr. of the San Francisco partnership of Mooser & Haines.

William Mooser Jr., a native and longtime resident of San Francisco, "was the third-generation member of a family whose work in architecture spanned more than a century of California design." In 1898, his father took over the firm of architect William Mooser, founded in 1854. William Mooser Jr. inherited the architectural practice, on the corner of Market and Stockton Streets in San Francisco in 1962 and changed the name to William Mooser Jr. His most noted projects include projects such as the Berkeley Aquatic Park and the Santa Barbara courthouse. In the 1930s he was a San Francisco director in the Works Progress Administrations and was a member of the American institute of Architects.

<sup>&</sup>lt;sup>91</sup> "Services for William Mooser Jr.," San Francisco Chronicle, 11 August 1969, page 36.

### Description

Velasco, located at the southeast corner of the Sunnydale housing development, is comprised of two, two-story, rectangular-plan, wood-frame buildings attached by an open stairwell. A second stairwell is located at the east end of the building. Exterior walls are clad in stucco and the east-west oriented gable roofs are clad in asphalt shingles. Glazing consists of replacement aluminum one-over one double-hung sash and metal awning-over-fixed sash windows in wood frames. Triangular wood vents are located beneath the gable peaks. Second-story residential units are accessed via a covered exterior corridor enclosed with a metal mesh fence and metal railing. Landscape features along the south elevation consist of exposed aggregate concrete planters and paving juxtaposed with smooth concrete paving and red and blue checkerboard paving tiles. Two clusters of mature trees are located at the northeast and southeast lot lines. The buildings contain a combination of studio, one- and two-bedroom units of senior housing.

#### Condition and Alterations

Circa conducted a site visit to the property in September 2008 and found the development to be in good condition. Some window openings had been covered with plywood boards and it appears that some of the original window sashes have been replaced. SFHA records indicate that from 1992 to 2005 work completed at Velasco included site improvements and deck repairs, mechanical upgrades and installation of security lighting and improvements to the property office.

#### **Evaluation**

Velasco housing development has not been previously evaluated for listing on the National or California Registers or for local listing.

At the time of this writing, the Velasco is 46 years old. In general, in order to qualify for listing on the National or California Registers, a property must be 50 years old, meet one of the four criteria for significance and retain integrity. Unless the property demonstrates exceptional significance, a property less than 50 years old is not eligible for listing. However, the California Office of Historic Preservation recommends the recordation of properties 45 years or older, recognizing that there is commonly a five year lag between resource identification and the date that planning decisions are made. As criterion for the NRHP and the CRHR are the same, an evaluation using both is provided below:

Under Criterion A/1, archival research yielded no information indicating that Velasco housing development is strongly associated with an event or pattern of events important to local or regional history, or to the cultural heritage of California or the United States. The development was one of a number of housing developments constructed as part of SFHA's post-WWII campaign to replace temporary war housing and address the need for public housing in the city. As mere association with historic events or trends is not enough in and of itself, to qualify under this criterion, and the property's specific association must be considered important as well, the development does not appear to be eligible for listing under Criterion A/1.

The subject property also does not appear to be eligible under Criterion B/2 for association with persons significant in local, state or national history. Though designed by Bay Area architect William Mooser Jr., the building is not a notable example of his work. The property is therefore not eligible for listing under Criterion B/2.

The subject property does not notably embody the distinctive characteristics of a type, period, region or method of construction, or represent the work of a master or possess high artistic values. While representative of its period, the overall architectural design displays no exceptional design characteristics. Despite its original design by William Mooser Jr., a property is not eligible as the work of a master simply because it was designed by a prominent architect and the subject property does not appear to be eligible under Criterion C/3.

Archival research provided no indication that the property has the potential to yield exceptionally important information important to prehistory or history; therefore the property is not eligible for the CRHR under Criterion D/4.

#### Conclusion

Out of 15 SFHA properties evaluated for the purposes of this study, 12 have been found ineligible for listing on the NRHP or the CRHR. These include the following housing developments: Ping Yuen North, Potrero Terrace, Potrero Annex, Sunnydale, Westbrook, Alemany, Hunters Point East and Hunters Point West, Hunters View, Alice Griffith, Rosa Parks and Velasco. The previous evaluations for three SFHA properties (Holly Courts, Westside Courts and Ping Yuen) were confirmed; these properties remain eligible for listing on the NRHP and CRHR as historic districts.

### **Bibliography and Resources**

Carey & Co. Architecture, Inc. for the San Francisco Housing Authority (SFHA):

- Historic Resources Evaluation, Hunters View Housing Development, San Francisco, CA (26 July 2001, Updated 10 September 2007).
- Historic Resources Evaluation, Potrero Annex Housing Development, San Francisco, CA (22 June 2001).
- Historic Resources Evaluation, Potrero Terrace Housing Development, San Francisco, CA (25 May 2001).
- Historic Resources Evaluation, Ping Yuen Housing Development, San Francisco, CA (22 June 2001).
- Historic Resources Evaluation, Holly Courts Housing Development, San Francisco, CA (25 May 2001).
- Historic Resources Evaluation, SFHA Properties, 1961-1971, San Francisco, CA (16 December 2002).

Dr. Knox Mellon, Office of Historic Preservation in Sacramento, to Daryl Higashi, Mayor's Office of Housing in San Francisco, 25 September 2001 (Letter regarding SFHA properties and historic status).

McAlester, Virginia and Lee. A Field Guide to American Houses. New York: Alfred A. Knopf, 2002.

San Francisco Housing Authority: Original drawings and selected project files for Ping Yuen North, Rosa Parks Senior Housing, Velasco and Alice Griffith.

State of California, Department of Parks and Recreation. *California Historical Landmarks*. Sacramento: 1979 (revised 1990), with supplements

State of California, Department of Parks and Recreation. *California Inventory of Historic Resources*. Sacramento: March 1976.

State of California, Department of Parks and Recreation. *California Points of Historical Interest*. Sacramento: May 1992, with supplements.

U.S. Department of Interior, National Park Service. "How to Apply National Register Criteria for Evaluation." *National Register Bulletin* 15. Washington, D.C.: U.S Government Printing Office, 1991

U.S. Department of Interior, National Park Service. *The Secretary of the Interior's Standards for the Treatment of Historic Properties.* Washington, D.C.: U.S Government Printing Office, 1995.

### **Useful Websites**

### Office of Historic Preservation:

http://ohp.parks.ca.gov/

### **California State Historical Building Code:**

http://ohp.parks.ca.gov/

### **Secretary of Interior Standards for Treatments of Historic Properties:**

http://www.cr.nps.gov/hps/tps/secstan1.htm

### National Park Service: Technical Preservation Services:

http://www.cr.nps.gov/hps/tps/index.htm

### **Preservation Briefs:**

http://www.cr.nps.gov/hps/tps/briefs/presbhom.htm

### **Preservation Tech Notes:**

http://www.cr.nps.gov/hps/tps/technotes/tnhome.htm

### **National Register Bulletins:**

http://www.cr.nps.gov/nr/publications/bulletins.htm

# **APPENDIX A: PHOTOGRAPHS**

**Holly Courts (100 Appleton Avenue)** 



Looking west up Highland Avenue



Fenced backyards



Central Axis

Westside Courts (2501 Sutter Street)



Looking north across Post Street



Looking south on Broderick Street



Looking east into parking area from Baker Street

Ping Yuen (655-895 Pacific Avenue)



655 Pacific Avenue



795 Pacific Avenue



895 Pacific Avenue (rear courtyard/garden area)

# Ping Yuen North (838 Pacific Avenue)



Looking west on Pacific Avenue



Primary (south) elevation



# **Potrero Terrace (1095 Connecticut Street)**



Looking southwest from Connecticut Street and 25th Street



Concrete steps and walkways



Looking up Connecticut Street

# Potrero Annex (Missouri Street at 23<sup>rd</sup> Street)



Front elevation



Rear elevation



Concrete walkways and steps

# Sunnydale (1654 Sunnydale Avenue)



Two-story building along Sunnydale Avenue, primary elevation



Two-story building along Hahn Street, primary elevation



Concrete walkways and common space

Westbrook Apartments (90 Kiska Road)



Looking downhill (northeast) from Northridge Road



Looking uphill (southwest) from Northridge Road



Typical elevation



Front elevation, typical



Looking northwest toward playground from Alemany Blvd.



Community Garden

# Hunters Point West/A-UW/LW (1065 Oakdale Avenue)



Primary elevation, building on Oakdale Avenue



Rear elevation on Oakdale Avenue



Looking into interior courtyards from Oakdale Avenue

**Hunters Point East/A-E (Kirkwood Avenue at Dormitory Road)** 



Front elevation, building at corner of Jerrold Avenue and Earl Streets



Rear elevation, building at corner of Jerrold Avenue and Earl Streets

**Hunters View (125 West Point Road)** 



Looking west on West Point Road



Typical elevation



Interior walkways

# Alice Griffith (Griffith Street at Gilman Street)



Typical front elevation



Typical front elevation



Rear elevation

Rosa Parks Apartments (1251 Turk Street)



Primary (north) elevation



Looking northwest from Buchanan Street and Golden Gate Avenue



Secondary entrance along Webster Street

# Velasco (Velasco Avenue at Castillo Street)



West wing



North wing

Appendix 4.6C HRER, Carey & Co., Inc. Historic

Resources Evaluation, Potrero Annex Housing Development, San Francisco,

California (June 22, 2001)

### HISTORIC RESOURCE EVALUATION

# Potrero Terrace Housing Development San Francisco, California DRAFT

May 25, 2001



Prepared for the San Francisco Housing Authority



CAREY & CO. INC. ARCHITECTURE

# HISTORIC RESOURCE EVALUATION

Potrero Terrace San Francisco, California DRAFT

May 25, 2001

Prepared for the San Francisco Housing Authority

Prepared by
Carey & Co. Inc.
Old Engine Co. No. 2
460 Bush Street
San Francisco

# Potrero Terrace HISTORIC RESOURCE EVALUATION

San Francisco, California DRAFT

# TABLE OF CONTENTS

Introduction	
METHODOLOGY	
SUMMARY	
DESCRIPTION	
CONDITION AND ALTERATIONS	
HISTORICAL BACKGROUND	
EVALUATION	8
BIBLIOGRAPHY	
PRIMARY RECORD FORM	Included
PHOTOGRAPHS	Included
Drawings	Included
CREDITS	Included



### POTRERO TERRACE San Francisco, California

# HISTORIC RESOURCE EVALUATION DRAFT May 25, 2001

#### INTRODUCTION

At the request of the San Francisco Housing Authority (SFHA), Carey & Co. has undertaken a historic resource evaluation of Potrero Terrace housing complex located in San Francisco. This evaluation report is intended to serve as a determination of the complex's historic significance as a compliance measure of Section 106 of the National Historic Preservation Act (NHPA). The SFHA has various rehabilitation projects planned for this housing complex, and these federally-funded projects (by the Department of Housing and Urban Development) have triggered this Section 106 review process.

#### **METHODOLOGY**

Carey & Co. prepared this evaluation by visiting the site to inspect the property, taking photographs, and conducting archival historic research. During the site visit Carey & Co. evaluated the existing conditions, historic features, and architectural significance of the residence. The site visit was carried out on May 15, 2001. Because all the residential units are occupied, the interiors were not surveyed. Carey & Co. also conducted archival research on Potrero Terrace and the history of housing projects in general at the San Francisco Public Library History Room, the University of California at Berkeley's Bancroft Library and College of Environmental Design Library, and the SFHA's drawing archives at the Egbert Avenue offices. Although original architectural drawings and specifications were found at the SFHA offices on Egbert Avenue, administrative records pertaining to the individual housing projects were not available.

#### SUMMARY

Our evaluation was based on the eligibility criteria for the National Register of Historic Places (NRHP), which requires that the resource be at least fifty years old (except under special circumstances), that it retain its historic integrity, and that it be significant under at least one of four criteria. These four criteria include: association with historic events, association with

important persons, distinctive design or physical characteristics, and the potential to provide important information about history or prehistory. In determining National Register eligibility, we weighed known historical associations, architectural merit, and the current level of integrity.

We have assigned the property a NRHP Status Code of 6Z, which indicates, in our opinion, that the property is ineligible for listing in the National Register through a complete evaluation process. After conducting extensive historic research and a site assessment of the property, Carey & Co. believes that Potrero Terrace, though over fifty years old, is neither architecturally remarkable nor associated with significant people or events, and therefore would not be eligible for a listing in the National Register.

#### DESCRIPTION

This housing complex consists of 469 units in 38 separate buildings located on a steep site at the south slope of Potrero Hill, bound by Wisconsin Street, 23<sup>rd</sup> Street, Texas Street, and 26<sup>th</sup> Street—the site is 17.6 acres total and slopes steeply down north to south, from 23<sup>rd</sup> Street to 26<sup>th</sup> Street. The footprint of each building is aligned with the natural topography so that they are each oriented according to the slope. This gives the appearance that the buildings are situated randomly on the site, but they actually follow the natural contours of the land to reduce the required amount of soil cut and fill and to help prevent erosion. There are three types of buildings–E, F, and G–of which there are five, fifteen, and eighteen, respectively. This complex has 27 one bedroom units, 387 two bedroom units, and 55 three bedroom units. There is also an Administration Building located at the corner of 25<sup>th</sup> and Connecticut.

Each of the buildings is rectangular in plan, constructed of reinforced poured-in-place concrete, and features a hipped, mission barrel tile roof. Because of the steep slope of the site, one elevation of each building is a full three levels, while the other elevation reveals only two levels. Units are accessed from both elevations. These rather simple buildings have minimal architectural articulation and detail. The three story elevations feature a second floor balcony with metal wire mesh railing. The windows vary from the original two-over-two double-hung wood sash windows to vinyl double-hung and aluminum sliding sash replacements. The entry doors are solid wood, while the second floor balcony doors are glazed aluminum with a sidelight and transom. The doors leading out to the balconies have a slightly depressed eight-inch border which articulates the opening. The exterior concrete walls have expressed form board lines creating a horizontal pattern at every elevation. The side elevations of the buildings feature a single entry door with wire mesh railing and a flat concrete awning projection above.

The "E" type building, which is the smallest of the three types, contains eight units. The "F" type building, of which there are two subtypes, contain either ten or eleven units. The "G" type buildings, of which there are three subtypes that vary according to window and door placement, each contain fifteen units.

The circulation between the buildings consists of concrete walkways, steps and retaining walls—T-shaped pipes with clotheslines strung between are for hanging wash. The landscaping is

minimal-between the concrete walkways is a combination of grass and dirt, with some mature trees extant.

#### CONDITION AND ALTERATIONS

The exterior of these buildings appear to be in good condition. However, the original landscape design for the complex does not remain, except for some trees. This is most probably a result of lack of maintenance and the natural attrition of plant material.

The architectural design of these buildings remains fairly intact, however certain alterations and improvements have removed original material and changed certain character-defining features of the buildings. In 1975 the interiors were completely modernized with modern finishes, new paint, and new appliances in the kitchen. The original entry doors, which were paneled and glazed wood, were replaced with the current solid wood doors in 1978. At this time many of the original two-over-two double-hung windows were also replaced with aluminum sliding sash or vinyl double-hung windows. Also, the original second level glazed entries leading onto the balconies were also replaced with the current glazed aluminum doors. New metal gutters and downspouts were installed in 1993, and an exterior security lighting system was put in during 1994. Construction work that is currently under way includes the replacement of the original mission barrel clay roof tiles with matching tiles, and the repair of concrete on the balconies and the installation of a floor membrane.

#### HISTORICAL BACKGROUND

History and Background of Public Housing in the United States

Confronting the problems of Depression-era unemployment and growing slums in America's cities, the federal government began a focused initiative to alleviate unsafe urban living conditions. In the early 1930s, through the Public Works Authority (PWA), the federal government built homes for low-income families illustrating the benefits of modern housing. Spurred on by critics of the nascent housing program, a 1935 court ruling established that the federal government could not appropriate private land for public housing. Because these new programs began in the East, no PWA projects were carried out on the West Coast.

Congress passed the United States Housing Act in 1937, establishing the U.S. Housing Authority (USHA) within the Department of the Interior. This act bypassed earlier court rulings on the legality of federal land confiscation by allowing funding for local housing authorities. Income limits guaranteed that the needlest people benefitted from the program while the mandated elimination of slums insured an increase in the quality, not quantity, of urban housing.

The first USHA secretary, Nathan Straus, believed that clearing slums was important, but that new construction had the potential to benefit the poor more quickly. He appointed Catherine Bauer, an influential supporter of modern public housing, to be in charge of slum clearance deferments. Priorities were set from the beginning, therefore, with the USHA's main emphasis

on the construction of new buildings. This policy had an immediate influence on which sites were chosen; some of the first projects tended to be located on empty lots at the edges of cities.

One of the strongest criticisms of the PWA projects was that designers included unnecessary luxuries in an effort to highlight the potential of "modern housing" to help eradicate slum conditions. In reaction to this, the USHA mandated cost limits of \$1000 per room or \$4000 per family unit, thereby impacting the decision-making processes of many local housing authorities. There was an increased reliance on "standardized unit plans," which, in conjunction with "restrictive budgets," "conspired to significantly inhibit creativity in housing design." Since the cost of land was included in the per room and per family unit calculations, the high cost of land in San Francisco made meeting the limitations particularly difficult. Indeed, in many cases the City and County of San Francisco had to contribute additional funds to cover expenditures that exceeded the federally-allocated budget.

Site planning was often seen as a way to make housing projects attractive and liveable without increasing costs. In 1939, Straus wrote,

In low-rent housing, it is in the plan of the project as a whole–in the relation of the buildings to each other and to the land–that we may provide both insurance against deterioration of the neighborhood and the opportunities for the growth of a better community life.<sup>2</sup>

For the most up-to-date ideas on public housing site planning, American designers looked to the "European planning and design philosophies" advanced by Catherine Bauer in her seminal book of 1934, Modern Housing.<sup>3</sup> According to Bauer, the English "super-block" was a large contiguous block of land, defined by multi-use roads along its edges but featuring small vehicle- or pedestrian-only pathways "indented into the periphery of the block." This concept allowed "very large economies in paving. . . and at the same time whole neighborhoods were rendered immune from traffic noise and dirt and dangers." Orientation toward sun and air flow was part of the German version of the super-block, Zeilenbau, in which parallel rows of buildings led to "[n]o closed courtyards, no traffic, no wasted pavement, and an open vista in two directions for every window and balcony." Despite topographical influences, Potrero Terrace and Sunnydale are the two examples of super-block-type site planning among San Francisco's five permanent pre-WWII housing projects.

Another way to arrange buildings on a site was referred to as a "court plan." Designers using this technique placed inward-facing buildings at the perimeter of the site, creating "spaciousness of effect and esthetically satisfying enclosed areas" between the buildings. Protected inner courtyards were considered safer for children and easier to maintain than lawns or gardens along the street, and the court plan tended to be chosen when sun, wind, and views were not programmatic considerations, such as on small sites in dense urban neighborhoods. In San Francisco, court plan-type site planning among the first five permanent projects can be see at Holly Courts, Westside Courts, and Valencia Gardens.

Landscape design was an important component of early housing project design however cost

limitations and maintenance requirements prohibited the use of many types of plantings. Only the varieties that were "thoroughly hardy and free from horticultural handicaps" were considered appropriate for the purposes of low-rent housing. Trees were not generally recommended due to the desire for maximum sun and wind and shrubs, flowers, and grass were discouraged because caring for these items was very expensive. Vines, on the other hand, added "the charm of green foliage" and helped reduce the harshness of unarticulated concrete facades. The federal government also looked favorably on landscape designs that included tenant-maintained areas, believing that this would reduce costs and promote civic pride.

While design and construction of housing projects was the responsibility of local housing authorities, the federal government provided advice and guidance through "education" books or pamphlets. One such book, entitled *Design of Low-Rent Housing Projects: Planning the Site* (1939), described how designers could work with different types of topographic situations. In one example, the preferred schemed for 320 families "on a very steep site in a large western city" lays the buildings along the site contours but cuts the roads across them. The sketch in the book is practically identical to the site plan for Potrero Terrace.<sup>10</sup>

As the economy improved in the late 1930s and early 1940s, the USHA experienced several budget cuts. Simultaneously, the country's increased involvement with World War II was leading to a housing shortage in cities as workers moved from outlying areas to take defense-related jobs. Eventually, in 1942, the program was folded into the Federal Public Housing Administration (FPHA). This new agency's role was much narrower; it was meant only to administer existing public housing projects and build temporary defense worker housing.

Debates erupted over the temporary nature of the new war-time construction. Private industry supported it because of the potential for a huge post-war housing market, however, public housing advocates believed that quality should not be compromised. In the end, income levels were raised to allow defense workers to occupy public housing legally, projects that were incomplete or only partially occupied by December 1941 were "reclassified" as defense worker housing, landscapes recently installed went unmaintained, and the slum clearance policy was eliminated. It was not until the 1950s that the conversion from temporary defense workers' housing back to permanent low-income public housing was completed.

### Public Housing in San Francisco

Like many other local housing authorities, the history of the San Francisco Housing Authority (SFHA) begins with the United States Housing Act of 1937. Empowered by this act, the California Legislature passed the Housing Authorities Law in 1938, which allowed local communities to create their own housing authorities and begin asking for federal funding. The SFHA was formed in 1938 and was among the first California cities to request USHA funding.

In addition to requesting funds, the SFHA's initial efforts were directed toward determining how great the need for public housing was at the time. With the first survey indicating that 46,000 homes in San Francisco were "substandard," the agency planned 11 public housing projects with a total of 2,855 units. <sup>11</sup> Five of these were undertaken before WWII (Holly Courts, Potrero Terrace, Sunnydale, Valencia Gardens, Westside Courts) and three were completed or partially

occupied before December 1941 (Holly Courts, Potrero Terrace, Sunnydale). Of these, two projects deserve particular attention: Holly Courts, because it was the first completed public housing project located west of the Rocky Mountains (May 1940) and was designed by Arthur Brown Jr., and, Westside Courts, because it was the only public housing project in San Francisco programmed specifically for African-American families.

Also like many other housing authorities, the SFHA undertook a public information campaign. This included brochures and pamphlets emphasizing modern conveniences, improved sanitary conditions, and careful planning. One of these, entitled *Holly Courts*, describes the highlighted project with typical language:

The things to notice in the architecture of Holly are the service and simplicity, service to fulfill the basic needs of the tenants in little as well as big factors, in a floor that can be swept easily as well as in walls that won't fall down: simplicity primarily to keep construction costs low. The two together are important to good architecture. . In spite of their rectangular simplicity and concrete construction, the buildings avoid austerity by the informality, their close relation to the play spaces, and their warm friendly color and texture. <sup>12</sup>

The war-related changes in public housing policies made the SFHA the largest landlord in the City, managing the five permanent projects as well as 10,000 new temporary housing units. It was not until the early 1950s that the SFHA returned to building permanent public housing projects.

The Development of Potrero Terrace

This housing project, designed by Frederick H. Meyer, Warren C. Perry, and John Bakewell, Jr. in 1939, was constructed in 1941, and the landscape was designed by Thomas D. Church. While Potrero Terrace was designed almost simultaneously with Holly Courts, it was a vastly different project in both size and scope. There were almost four times as many units at Potrero Terrace and it could not be designed with an enclosed plan because of the steeply sloping site. Additionally, there were no nearby parks or public transportation services, making both recreational and parking spaces a necessary part of the housing project program. Site coverage for Potrero Terrace was only 13.10%, while the density was also low at 27.4.13

The most prominent feature in the project is the site topography. The buildings are set along contour lines while roads run up the slope. One contemporary SFHA document focused much attention on the end result of this careful planning, saying the project had "[t]he aspect of a Mediterranean Hillside because of the view of the bay, the following of the contour lines, the simple form of the buildings, the [red] color of the tile roofs."

Potrero Terrace was designed by three architects: Frederick H. Meyer, Warren C. Perry, and John Bakewell Jr. At his death, Frederick H. Meyer was called "a pioneer of San Francisco architecture in this century." He began his career as a draftsman at the end of the nineteenth century. After the 1906 earthquake he designed the Humboldt Bank Building, the "first

important structure on Market Street," as well as the Monadnock Building.<sup>15</sup> He also designed projects in other California cities, such as the white terra cotta Bank of America building in Red Bluff, CA. Meyer is best known for his work with John Galen Howard and John Reid Jr. on the 1913 San Francisco Civic Auditorium.

Warren C. Perry was born in 1884 and attended the Ecole des Beaux Arts from 1908 until 1911. He spent three years working in the office of John Galen Howard, however, he spent most of his career as a faculty member and, later, as the Director of the School of Architecture at the University of California, Berkeley. He began his private practice in 1913, including buildings on the UC campus and a variety of residential projects. In an interview contemporaneous with the design and construction of Potrero Terrace, Perry said that he thought "good architecture has always been modern." <sup>16</sup>

John Bakewell Jr. was born in Topeka, Kansas in 1873. He came to the San Francisco Bay Area with his family in the 1880s and studied at the University of California, Berkeley under Bernard Maybeck. Phoebe Apperson Hearst loaned him money to go to the Ecole des Beaux Arts in Paris where he met Arthur Brown, Jr. He and Brown returned to San Francisco as partners in 1906, continuing together until 1928. From that time until his retirement in 1942, he worked in partnership with Ernest Weihe. Bakewell was acknowledged by Daniel Burnham for his help in the 1905 plan for San Francisco, and he served on the architectural commission of the Panama-Pacific International Exposition. Throughout his long career, Bakewell served primarily as a sophisticated and capable executive and supervising architect.

Thomas D. Church was the landscape architect for Potrero Terrace. While very little remains of Church's design due to lack of maintenance immediately after installation, plans for the project indicate that his design was somewhat formal, reflecting the urbane and elegant approach expected in a city development. He is considered a pioneer in modern landscape architecture who changed a diverse range of past styles into the Modernist designs of today. Church designed as many as 2,000 gardens in addition to housing developments and corporate and college campuses, including such well-known projects as the Memorial Court garden at the San Francisco War Memorial and Performing Arts Center and the Sunset magazine headquarters in Menlo Park. His work was influenced in part by his training in landscape architecture at the University of California at Berkeley and Harvard University.

Church's design style changed during the Depression, when he needed to develop landscapes that involved minimal maintenance. His gardens simplified traditional styles, using informal masses of plants and ground cover and also highlighted indoor-outdoor living, popular in California at that time. According to Michael Laurie, the chair of the department of landscape architecture at the University of California at Berkeley and an authority on Church's work, "Church was on the cutting edge of change to smaller, more functional, yet still artistic gardens. . . . Church developed a devoted following in part because he built gardens to last and because his designs took into account practical matters as well as the common man's desire for beauty."

#### **EVALUATION**

We have assigned the property a NRHP Status Code of 6Z, which indicates, in our opinion, that the property is ineligible for listing in the National Register through a complete evaluation process. After conducting extensive historic research and a site assessment of the property, Carey & Co. believes that Potrero Terrace, though over fifty years old, is neither architecturally remarkable nor associated with significant people or events, and therefore would not be eligible for a listing in the National Register.

As the USHA was developing and codifying their housing policies during the late 1930s, they released publications in order to promote a consistency of approach and design for the individual public housing projects around the country. For example, in their document *Design of Low-Rent Housing Projects: Planning the Site*, the USHA addressed all aspects of site selection, planning and design, and presented various hypothetical case studies which reflected these standardized policies. For most important areas of public housing development, including cost controls, management and tenant selection, the federal agency published materials to help guide the local housing authorities.

Because of these established standards, there is a broad consistency in the site planning and architectural design of extant historic public housing projects around the nation. While Potrero Terrace reflects the "super-block" approach to site planning on a steep slope, it is not necessarily a distinctive example of this planning type. Architecturally, the buildings are not significant and there are no historic people or events associated with the complex. Therefore, Potrero Terrace is not eligible for inclusion in the National Register under any of the NRHP criteria.

### NOTES

- 1. Robinson & Associates, Inc., and Jeffrey Shrimpton, Draft Historic Context: Public Housing in the United States, 1933-1949 (August 14, 1997) 68.
- 2. Nathan Straus, Foreword to U.S. Department of the Interior, U.S. Housing Authority, *Design of Low-Rent Housing Projects: Planning the Site* (Bulletin no. 11 on Policy and Procedure, 1939) 3.
- 3. Oakland Cultural Heritage Survey, State of California Historic Resources Inventory Form for Peralta Villa (August 1990) 8.
- 4. Catherine Bauer, Modern Housing (Boston & New York: Houghton Mifflin Company, 1934) 178.
- 5. Bauer 178.

- 6. Bauer 180-1.
- 7. U.S. Department of the Interior, U.S. Housing Authority 22.
- 8. U.S. Department of the Interior, U.S. Housing Authority 22.
- 9. U.S. Department of the Interior, U.S. Housing Authority 71.
- 10. U.S. Department of the Interior, U.S. Housing Authority 46-7.
- 11. "History of the Authority," San Francisco Housing Authority 1942-1943 Annual Report, no. 5 (April 15, 1943).
- 12. Holly Courts (San Francisco: San Francisco Housing Association, 1940) 1.
- 13. San Francisco public housing: a citizens' survey of five permanent projects: Holly Courts, Potrero Terrace, Sunnydale, Valencia Gardens and Westside Court (San Francisco: San Francisco Planning and Housing Association, 1946) 6.
- 14. "Frederick Meyer dies," Western Architect and Engineer 221, no. 4 (April 1961) 7.
- 15. "Frederick Meyer dies," 7.
- 16. Architect and Engineer 145, no. 3 (June 1941) 19.
- 17. "Church's Gardens," Historic Preservation, (January/February 1995) 74-79.
- 18. "Church's Gardens," 74-79.

# **BIBLIOGRAPHY**

"22 San Francisco Architects Awarded Housing Commissions." Architect and Engineer 144, no. 1 (January 1941): 52.

Architect and Engineer 145, no. 3 (June 1941): 19, 55.

Bauer, Catherine. Modern Housing. Boston & New York: Houghton Mifflin Company, 1934.

Carey & Co. Inc. Draft Historic Building Assessment Report for Valencia Gardens. 1997.

"Church's Gardens." Historic Preservation. (January/February 1995): 74-79.

"Frederick Meyer dies." Western Architect and Engineer 221, no. 4 (April 1961): 7.

Gebhard, David, Eric Sandweiss, and Robert Winter, eds. The Guide to Architecture in San Francisco and Northern California. Rev. ed. Salt Lake City: Peregrine Smith Books, 1985.

"History of the Authority." San Francisco Housing Authority 1942-1943 Annual Report, no. 5 (April 15, 1943).

Holly Courts. San Francisco: San Francisco Housing Association, 1940.

"Juvenile Delinquency in San Francisco Slums." Public Housing 2, no. 37 (April 30, 1941): 4.

Levy, John M. Contemporary Urban Planning. 4th ed. New Jersey: Prentice Hall, 1997.

Meyer, Frederick H., Warren C. Perry, John Bakewell, Jr. and Thomas D. Church. *Potrero Terrace [Drawings]*. San Francisco: San Francisco Housing Authority, August 17 and October 20, 1939.

Oakland Cultural Heritage Survey. State of California Historic Resources Inventory Form for Peralta Villa. August 1990.

Reed, Henry Hope. "Bakewell and Brown." Macmillan Encyclopedia of Architects. Adolf K. Placzek, ed. Vol. 1. New York: The Free Press, 1982.

Robinson & Associates, Inc., and Jeffrey Shrimpton. Draft Historic Context: Public Housing in the United States, 1933-1949. August 14, 1997.

San Francisco Housing Authority. Permanent Project Information [Fact Sheet].n.d.

San Francisco Housing Authority. San Francisco Housing Authority Developments [Fact Sheet]. Rev., 1997.

San Francisco public housing: a citizens' survey of five permanent projects: Holly Courts, Potrero Terrace, Sunnydale, Valencia Gardens and Westside Court. San Francisco: San Francisco Planning and Housing Association, 1946.

Straus, Nathan. "1941 Public Housing Program." Architect and Engineer 144, no. 2 (February 1941): 56.

Treib, Marc, ed. An Everyday Moderism: The Houses of William Wurster. Berkeley: University of California Press, 1995.

---. "Thomas Church: The Modernist Years." Studies in the History of Gardens and Designed Landscapes 20, no. 2 (Summer 2000): 130-156.

U.S. Department of the Interior. National Housing Agency. Federal Public Housing Authority. *Public Housing Design: a review of experience in low-rent housing.* 1946.

U.S. Department of the Interior. U.S. Housing Authority. *Design of Low-Rent Housing Projects: Planning the Site*. Bulletin no. 11 on Policy and Procedure, 1939.

State of California - The Resources DEPARTMENT OF PARKS AND REC		Primary #						
PRIMARY RECORD				ial				
TAININ TATALOGIA		NRHP Status Code 6Z						
	Other Listings _						THE PROPERTY OF	
	Review Code _	Reviewe	r				_ Date	
age of								
esource Name or #: Potrero Terrace  1. Other Identifier:								
	The Park of the State of the St		a. Cou	nty San I	Francisco			
b. USGS 7.5' Quad  c. Address 1095  d. UTM: (Give more than one for I		Date	Γ	• R	1/4 of	1/4 of Sec		B. N
c. Address	Connecticut	Ave.	City	San Fra	ncisco, CA	- 12 · · · · · · · · · · · · · · · · · ·	Zip	
d. UTM: (Give more than one for l	arge and/or linea	r feature)		Zone		rnE/		m
<ul> <li>e. Other Locational Data: (e.g. par Located on several blocks on the Street.</li> </ul>	oo, ii, iogai acco	iption, and and			ation, addition	u. 2, o.o. uo	appropriate	/
a. Description: (Describe resource ar This housing complex consists of bound by Wisconsin Street, 23rd	of 469 units in 3	8 separate build	ings loc	ated on a	a steep site at	the south slope	of Potrero	Hill,
north to south, from 23rd Street they are each oriented according but, rather, they follow the nature erosion. There are three types of complex has 27 one bedroom un	g to the slope. The ral contours of the f buildings—E, F	nis gives the app ne land to reduce , and G-of whic	earance e the rec h there	that the quired an are five,	buildings are nount of soil fifteen, and e	e situated rando cut and fill and eighteen, respec	mly on the s to help pre- tively. This	site, vent
Building located at the corner of			1 23 1111	ce bearoc	mi ums. The	ic is also all Ac	ministratio	ш
See Continuation Sheet.								
The second secon								
P3b. Resource Attributes: (List attribut								
P4. Resources Present:   Building	Structure	□ Object □ Sit	te 🗆	District	P5b. Des	of District Oc scription of Photo om 25th Street,	o: (View, dat	te, etc
					*P6. Date	e Constructed/Agehistoric 🛮 Hi iginal drawings	storic 🗆 Bo	
						ner and Address		
1		-43	1		440 Turl			
			100 0000		177	ncisco, CA 9410	02	
Old in the second					San i rai	icisco, CA 9410	02	
SIL SIL			65-2 100000		*P8. Rec Winslov	orded by:(Name v Hastie	, affiliation, a	ddres
The little was a super					Carey &	Co. Inc.		
DE LEGISLA					460 Bus	h Street		
					San Fran	ncisco, CA 9410	08	
F 1						e Recorded: 5/2		
	9				* P1 0. Su Intensiv	urvey Type: (Desc e	cribe)	
P 1 1. Report Citation: (Cite survey repo		Potre	ero Terr	ace Histo	oric Resource	Evaluation		
r i i. Report Citation: (Cite survey repo	orvother sources	none ) Four	ao i cii	acc Ilist	or ic resource	Lyaidation		
AU	n Man 🗆 C	1-1-b NA	B.O.		Chart	D 1111 - Ct - t		
Attachments: ☐ NONE ☐ Location ☐ Archaeological Record ☐ Distri ☐ Photograph Record ☐ Other: (Lis	ict Record ☐ Lir	ketch Map lear Feature Reco	⊠ Cor	ntinuation filling Stat	on Record	Building, Structu  ☐ Rock Art Reco		
DPR 523A (1/95)	9188						*Required int	format

State of California - The Resources Auncy DEPARTMENT OF PARKS AND RECREATION CONTINUATION SHEET				Primary # _ HRI # Trinomial			
Page 2	of 2	*Recorded by	Winslow Hastie		*Date 5-24-01	⊠ Continuation	☐ Update
*Resource	e Name or #	Potrero Terrace					A

# Description, Continued.

Each of the buildings is rectangular in plan, constructed of reinforced poured-in-place concrete, and features a hipped, mission barrel tile roof. Because of the steep slope of the site, one elevation of each building is a full three levels, while the other elevation reveals only two levels. Units are accessed from both elevations. These rather simple buildings have minimal architectural articulation and detail. The three story elevations feature a second floor balcony with metal wire mesh railing. The windows vary from the original two-over-two double-hung wood sash windows to vinyl double-hung and aluminum sliding sash replacements. The entry doors are solid wood, while the second floor balcony doors are glazed aluminum with a sidelight and transom. The doors leading out to the balconies have a slightly depressed eight-inch border which articulates the opening. The exterior concrete walls have expressed form board lines creating a horizontal pattern at every elevation. The side elevations of the buildings feature a single entry door with wire mesh railing and a flat concrete awning projection above.

The "E" type building, which is the smallest of the three types, contains eight units. The "F" type building, of which there are two subtypes, contain either ten and eleven units. The "G" type buildings, of which there are three subtypes that vary according to window and door placement, each contain fifteen units.

The circulation between the buildings consists of concrete walkways, steps and retaining walls—T-shaped pipes with clotheslines strung between are for hanging wash. The landscaping is minimal—between the concrete walkways is a combination of grass and dirt, with some mature trees extant.



Photo 1: Rear Elevation of Building, View South



Photo 2: Front Elevation of Two Buildings, View North



Photo 3: Side Elevation with Original Windows




Photo 4: Building Layout according to Site Topography, View North



Photo 5: Detail of Front Elevation with Balcony


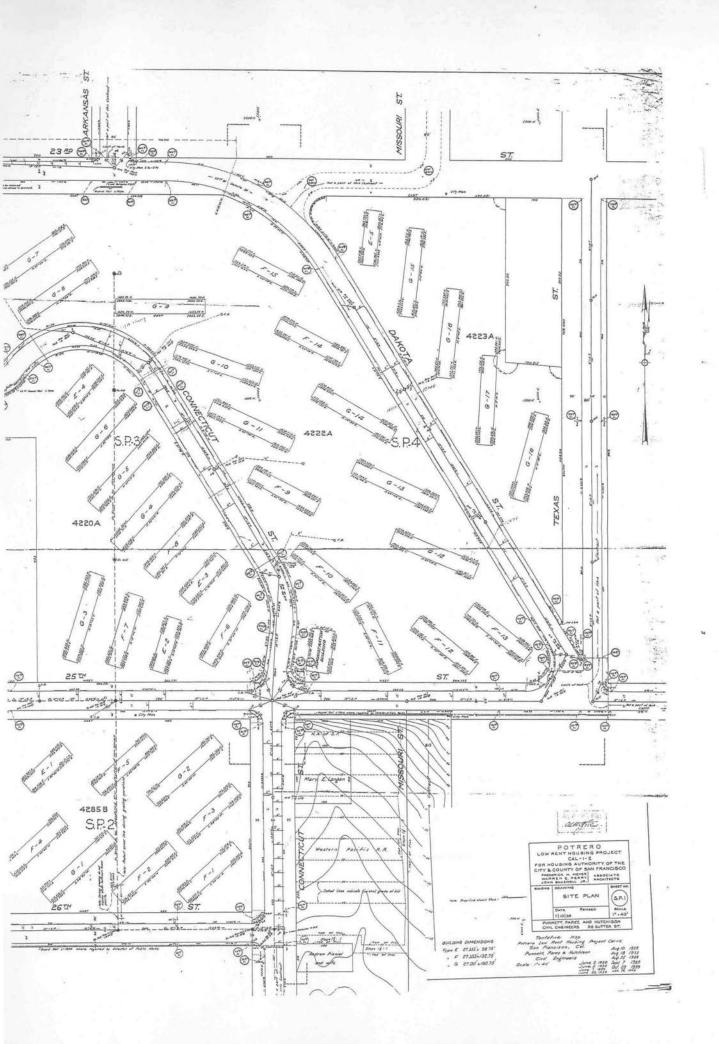
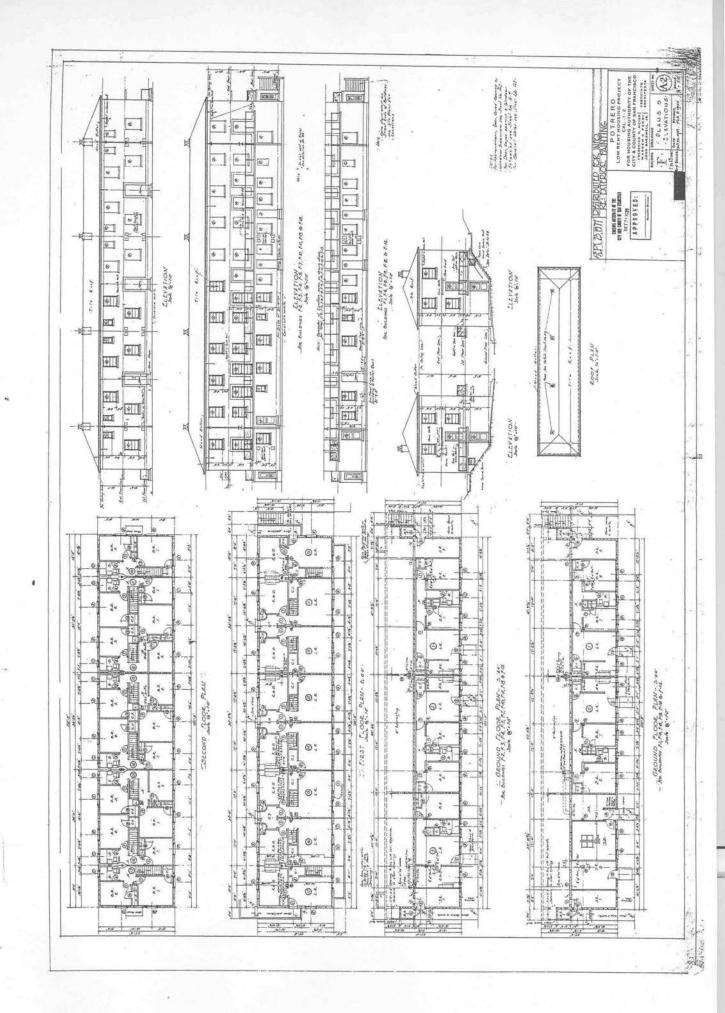


Photo 6: Laundry Area at Rear of Building





# **CREDITS**

The following individuals participated in this historic resource evaluation report:

Carey & Co. Inc.

Alice Carey, Principal

Hisashi B. Sugaya, Project Manager Winslow Hastie, Preservation Planner Sarah M. Dreller, Architectural Historian Appendix 4.6D Landscape Analysis. Carey & Co., Inc. Potrero Terrace and Potrero Annex Housing Project, Thomas Church and Douglas Baylis Landscape Design, March 31, 2011



Potrero Terrace and Potrero Annex Housing Project Thomas Church and Douglas Baylis Landscape Design San Francisco, California

**Integrity Analysis** 

May 31, 2011

#### INTRODUCTION

Carey & Co. previously prepared an evaluation report for the Potrero Terrace Housing Project in 2004 and Potrero Annex in 2001. In those reports, Carey & Co. determined that the original landscape designs of Thomas Church for the former and Douglas Baylis for the latter no longer retained sufficient integrity to be considered historic. The San Francisco Planning Department has now requested that this assertion be documented with further research and evaluation. Curtis Development & Consulting has requested Carey & Co.'s assistance in completing this task. This report provides background on Thomas Church and Douglas Bayliss, their approach to the landscape design for Potrero Terrace and Annex, and an integrity evaluation of Thomas Church's landscape.

#### **SUMMARY OF FINDINGS**

Additional research confirms that Thomas Church and Douglas Bayliss's landscape designs for Potrero Terrace Housing Project and Potrero Annex retain poor integrity. Thomas Church used hearty perennial trees and shrubs with white, yellow, red, and blue flowers to create hedge-lined buildings and pathways combined with open spaces dotted with groups of shade trees. Today, some of the groups of trees stand, but the hedges are nearly all gone and the landscape is generally barren. While little historical evidence exists to determine exactly how Baylis designed Potrero Annex, the available documentation indicates that the less than half of the original planting scheme still stands. Again, the landscape appears largely barren. These alterations have substantially and adversely impacted the landscapes' integrity of design, materials, workmanship, feeling, and association to the extent that they no longer express their historical significance.

#### **METHODOLOGY**

Carey & Company conducted a site to Potrero Terrace and Potrero Annex housing projects on May 31, 2011. The San Francisco Housing Authority provided Carey & Co. with Thomas Church's original plans for the Potrero Terrace Housing Project and what is left of the original plans by Douglas Baylis for Potrero Annex. Carey & Co. compared the original plans with historic photographs and the site visit to determine the integrity of the landscape designs. Other resources include an oral history project about Thomas Church and essays about his life and work, Carey & Co.'s previous evaluations of the two housing projects, historic maps, and professional publications.

This report includes 2 Appendices:

Appendix A: Thomas Church's 1939 Potrero Terrace drawings
Appendix B: Douglas Baylis's original drawings for Potrero Annex

#### BACKGROUND: THOMAS CHURCH & DOUGLAS BAYLIS

Thomas Church (1902-1976) lived and worked in the Bay Area from the 1930s on and became one of the most influential mid-century landscape architects. He was operating a successful firm when the release of his 1955 book *Gardens are for People*, spread his name and the California-style garden all over the world. Central to Church's design philosophy was that gardens and landscaped areas should be designed to respond to how people would use and interact with the space. He endorsed a casual style of outdoor living consistent with the California climate, and intended to promote health among the people who used his spaces. Stylistically, Church's designs feature rectangular and circle geometric forms, and amorphous areas that engage with the pure geometry. Curlicue elements are frequently used to enclose and define space. His landscapes work with the existing topography, rather than against it, and feature just enough cultivation to distinguish them from wild spaces.<sup>1</sup>

Douglas Baylis (1915-1971) designed the landscape for Potrero Annex. After graduating from the University of California, Berkeley, in 1941, he found work in the offices of Thomas Church, who was already recognized as the father of the California modernist school of landscape architecture and who was working on a number of public housing projects for the City of San Francisco. After about four years with Church, Baylis opened his own firm with his wife, Maggie Baylis. His projects during the next two decades included San Francisco Civic Center Plaza, International Business Machines Headquarters near San Jose, Washington Square in the North Beach neighborhood of San Francisco, Portsmouth Square and Ping Yuen Housing Project in San Francisco's Chinatown, Candlestick Park, and several BART stations. Baylis served as campus landscape architect at the University of California, Berkeley, and lectured and wrote on a variety of topics.<sup>2</sup>

<sup>&</sup>lt;sup>1</sup> Marc Treib, ed., *Thomas Church Landscape Architect* (San Francisco: William Stout Publishers, 2003), ix. <sup>2</sup> College of Environmental Design Archives, "Douglas Baylis (1915-1971), Maggie Baylis (1912-1997),"

http://www.ced.berkeley.edu/cedarchives/profiles/baylis.htm (accessed May 20, 2011); Carey & Co., "Potrero Annex: Historic Resource Evaluation," July 26, 2001, p. 11.

# THOMAS CHURCH'S POTRERO TERRACE HOUSING PROJECT LANDSCAPE DESIGN

Church's simple, low-maintenance design for Potrero Terrace intended to soften and humanize the relentlessly rectilinear rows of the large public housing development. Potrero Terrace consisted of thirty-eight buildings and an office building arranged at angles to the streetscape, which diverged from the urban grid and sloped towards the San Francisco Bay. The buildings were all identical – three-story, hiproofed structures with stucco cladding, wood sash, one-over-one double hung windows. Porches with wrought-iron balustrades span the length of the primary façade of each building. Lines from the form boards and colorful paint provide the only other decoration.




Fig. 1. Top left: View of Potrero Terrace under construction, taken from 26<sup>th</sup> Street and facing north, 1941. Top Right: A freshly landscaped unit of Potrero Terrace at the corner of 26<sup>th</sup> Street and Connecticut, 1941. Courtesy of SFPL. Bottom left: Silver Wattle tree; four such trees stood asymmetrically along the verge. Bottom center: *Rhaphiolespis ovata*; a dense, full-width hedge of this plant was planted along the base of the primary façade. Bottom right: Yunnan Fire Thorn plants, which produced small red berries, were densely planted in the foreground and to the immediate northwest of the parking area seen here.

Church's design for the Potrero Terrace Housing Project was consistent with his broader body of work and used a combination of trees, hedges and ground cover to create pleasant spaces that worked with the architecture. According to the original designs for the housing project, Church combined formal hedges to define parking and living spaces, with informal clusters of trees – mostly Monterey pines, olive trees, and a variety of acacia trees – located in the open spaces. Hedges of Tarata, Blue Veronica, and Australian Tea trees framed the parking areas and lined the pathways that led from the parking spaces to the buildings. Each building featured a tree at either end of the primary façade, creating natural columns, and dense hedge rows across the entire width of the façade. Similar hedge rows were planted on the rear

side of each unit, and expansive yards with a defined central play area were planned beyond the hedges. At various locations the hedges were supposed to be arranged into curlicues. All of the trees and plants were of the hearty, low-maintenance type that bloomed in red, white, yellow, and blue during the spring. The plants were not deciduous, so they always offered a textured landscape in various shades of green.




Fig. 2. Example of original Thomas Church planting scheme

### DOUGLAS BAYLIS'S POTRERO ANNEX HOUSING PROJECT LANDSCAPE DESIGN

Little is known about the original landscape design for Potrero Annex. A single sheet of the original plans has survived, and it does not include a key to the types of trees, plants, and bushes. No historic photos or maps were found. The existing evidence, however, indicates that Baylis designed an informal landscape fairly densely filled with trees. Hedges do not appear to have been part of his design. Particularly compared to Church's adjacent design for Potrero Terrace, Baylis did not include significant fields of open space; the steep, narrow site of Potrero Annex likely made such a spatial design impossible. Carey & Co. did not find any historic photos to illustrate the Baylis landscape.

# THE EXISTING LANDSCAPES



Figs. 3 & 4. Above: Thomas Church plan for trees and hedges, 1939. Trees are represented by green circles, and hedges are represented in orange. The white circles represent trees that were not contracted; whether or not some or all were planted is unclear. Below: An approximation of what is left of Church's planting scheme. Note: A number of trees have survived, but virtually none of the hedges have survived. This block at 26<sup>th</sup> and Connecticut Streets retains more integrity than most of the Potrero Terrace site. Plans courtesy of SFHA.



Fig. 5 Corner unit at  $26^{th}$  Street and Connecticut, shown in the historical photos in Fig. 1. A few shrubs remain, but all of the trees are gone, as is most of the ground cover and all of the hedges that were planted along the façade of the building. Photo by Carey & Co., May 31, 2011.



Figs. 5 & 6. The above photos are the Connecticut Street building featured in Fig. 2. The tree is the only element of Church's landscape that appears to have survived. Photos by Carey & Co., May 31, 2011.



Fig. 6. This is the view west up Connecticut Street featured in Fig. 2. Photo by Carey & Co., May  $31,\,2011.$ 



Fig. 7. This photo shows the typical landscaping behind a building. While these were generally open spaces, hedges often lined them and trees were planted close to the buildings. Note that virtually no formal plantings remain. Photo by Carey & Co., May 31, 2011.



Fig. 8. Church's original designs show hedges lining the parking areas and pathways to buildings. Here stands one of the most landscaped parking areas; only one hedge remains. Photo by Carey & Co., May 31, 2011.

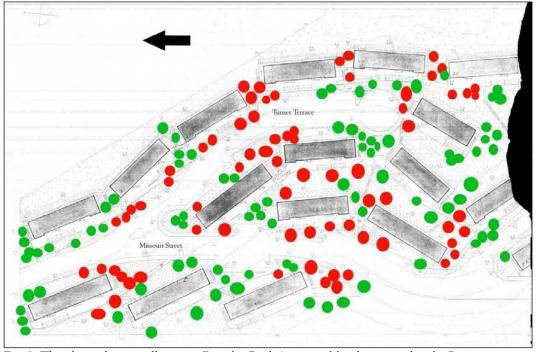


Fig. 9. The above drawing illustrates Douglas Baylis's original landscaping plan for Potrero Annex. The green circles indicate what remains of the tree planting scheme, while the red circles indicate what has disappeared. The green circles may be generous. Drawings courtesy of SFHA.



Fig. 10. While little original documentation of Baylis's design for the Potrero Annex remains, it clearly called for a more densely planted landscape. Some original trees still stand, as seen in the background. Photo by Carey & Co., May 31, 2011.



Fig. 11. Again, a few shrubs that likely date to or are in keeping with Baylis's design remain, but they now grow out of context. May 31, 2011.

#### **CONCLUSION**

The existing landscape designed by master architect Thomas Church for Potrero Terrace does not retain historical integrity, as there is too little remaining historic fabric to convey the original design's significance. The character defining features of the original plan, as evidenced by the drawings, include the use of a combination of trees, hedges, and ground cover to arrange space, to distinguish between public and privates spaces, and to subdivide public areas into spaces for people to use. A number of trees still stand, though probably only about half of those originally planned for, and virtually none of the hedges and ground cover remains. No area captures the complete balance between the informal trees in public areas and formal hedges lining pathways from parking areas to buildings. Out of the seven qualities of integrity described by the National Park Service, the landscape retains its integrity of location and setting because the topography and architecture are still essentially the same. Otherwise, the landscape does not retain its integrity of design, materials, workmanship, feeling, or association.

Similarly, the landscape the Douglas Baylis designed for Potrero Annex retains poor integrity. Although only a vague planting scheme remains of Baylis's original plans, it clearly shows a landscape filled with trees, softening the stark architecture and likely creating shade. Few of these trees remain. Like the Church landscape at Potrero Terrace, the Baylis landscape at Potrero Annex appears to retain integrity of location and setting, as the hillside setting and mid-century architecture remain largely unchanged. Integrity of design, materials, workmanship, feeling, and association, however, are poor.

### **BIBLIOGRAPHY**

	"Housing:	San	Erongiago	D:14	T ~~~	Dont	Lamas,	" Anabitant	62	Enginean	/ II.	- 10/2	۱. 1 و	25
·	r rousing:	San	Francisco	Dullas .	LOW	Rent	riomes.	Architect	6	cngmeer	(Jui)	/ 12 <b>4</b> 4	): 10	-2).

Bayliss, Douglas. ["Potrero Annex Housing Project for Housing Authority of San Francisco.] Housing Authority of San Francisco.

Carey & Co., Inc. "Potrero Annex Housing Development, San Francisco, California, Draft, May 25, 2001." Prepared for the San Francisco Housing Authority. May 25, 2001.

"Potrero Terrace Housing Projec	t,"
---------------------------------	-----

Church, Thomas. "Potrero Low Rent Housing Project for Housing Authority of the City & County of San Francisco." 1939. San Francisco Housing Authority.

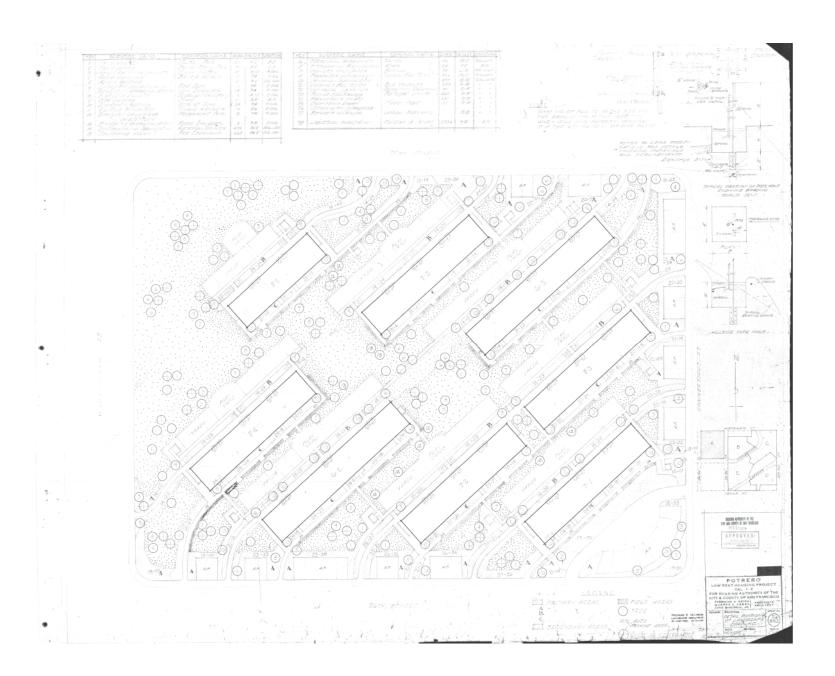
Royston, Robert. "A Landscape Architect Considers Changes in Practices Since His Church Apprenticeship," in *Thomas D. Church, Landscape Architect*. Interviews conducted by Suzanne B. Riess, Regional Oral History Office. Berkeley: University of California Regents, 1978.

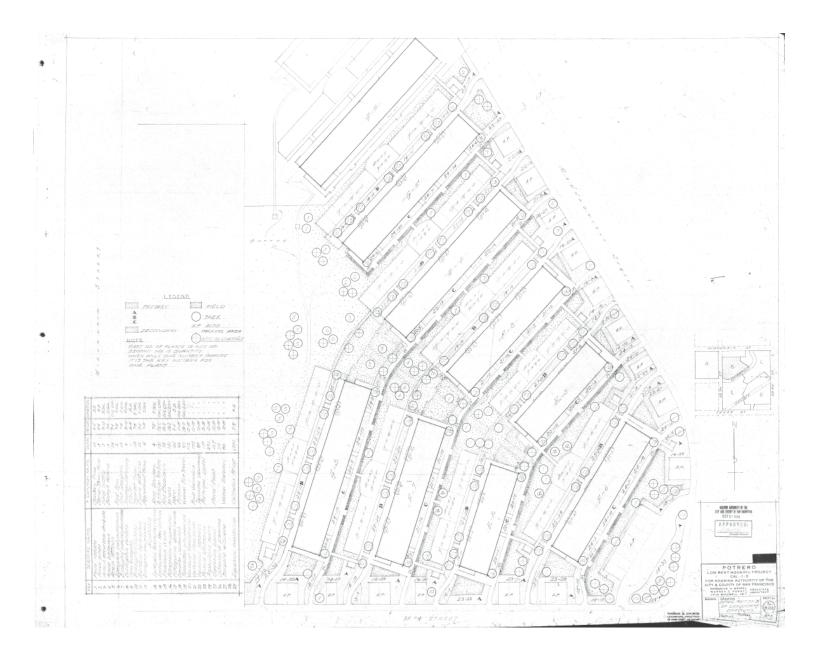
Sanborn Fire Insurance Co. "San Francisco" (1950), sheet 623.

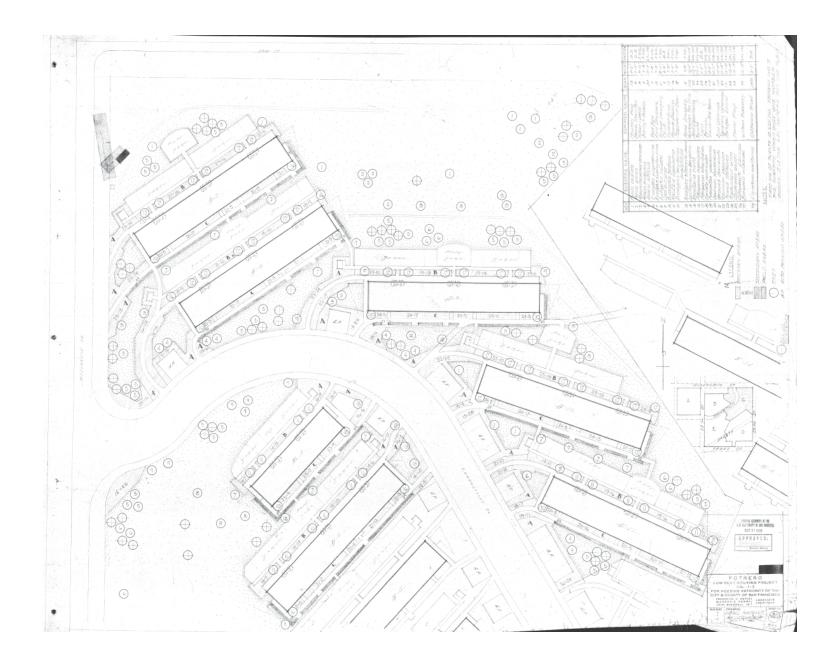
Treib, Marc, ed., Thomas Church Landscape Architect. San Francisco: William Stout Publishers, 2003.

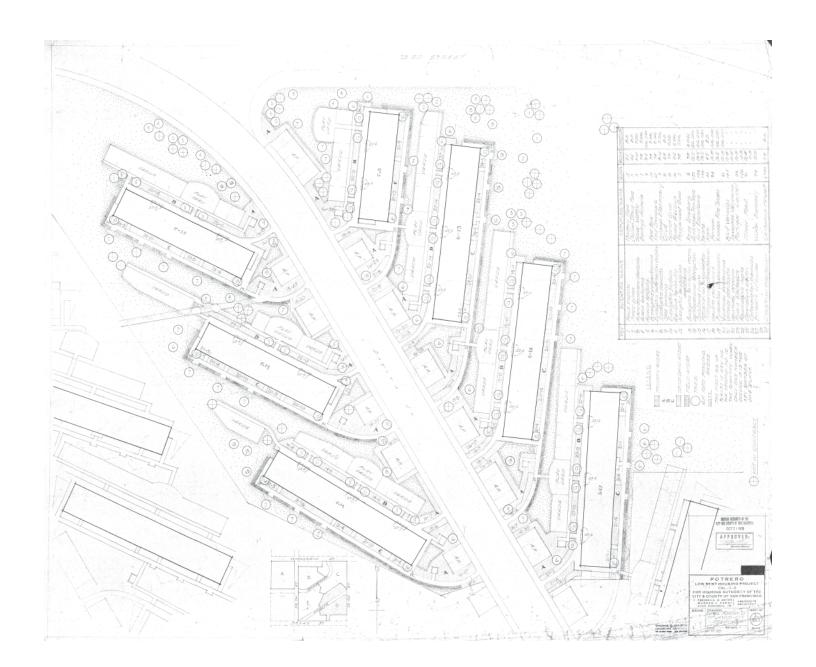
# Appendix A Potrero Terrace Original Thomas Church Drawings

Potrero Terrace Housing Project & Potrero Annex Landscape Design Analysis





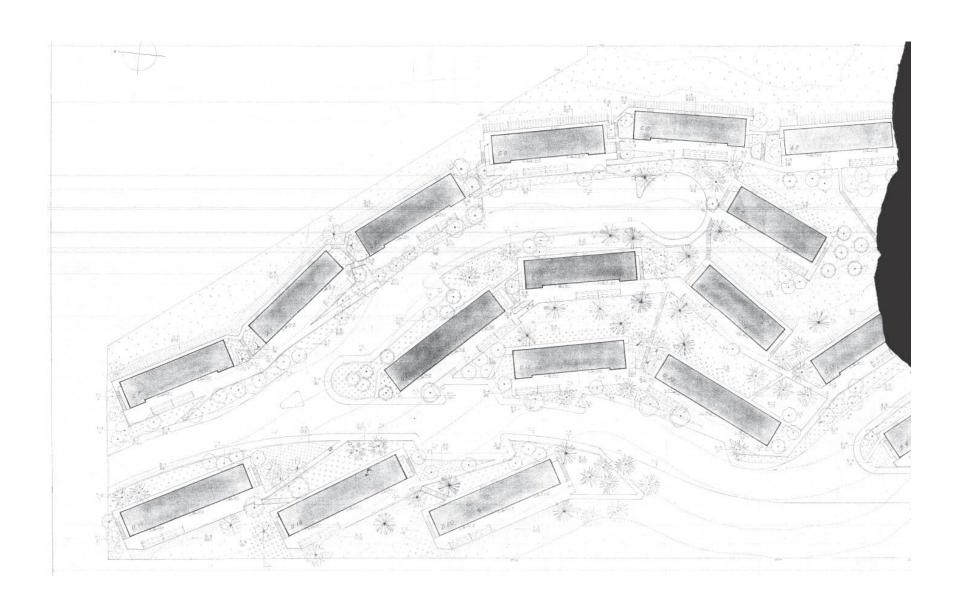






Appendix B
Potrero Annex Original Douglas Baylis Drawings

Potrero Terrace Housing Project & Potrero Annex Landscape Design Analysis



Appendix 4.6E NWIC. Northwest Info Center. October

24, 2011.re: Rapid response record search results for the proposed Potrero

**HOPE SF Master Plan NEPA project.** 

**NWIC File No: 11-0390** 



MARIN MENDOCINO MONTEREY NAPA SOLANO SAN BENITO SONOMA SAN FRANCISCO YOLO

SAN MATEO SANTA CLARA SANTA CRUZ

**Northwest Information Center** Sonoma State University 150 Professional Center Drive, Suite E. Rohnert Park, California 94928-3609 Tel: 707.588.8455 Email: leigh.jordan@sonoma.edu

http://www.sonoma.edu/nwic

NWIC File No.: 11-0390

October 24, 2011

Erin Efner **Atkins** 475 Sansome Street, Suite 2000 San Francisco, CA 94111

Re: Rapid response record search results for the proposed Potrero HOPE SF Master Plan NEPA project.

Dear Ms. Efner:

Per your request received by our office on October 6, 2011, a rapid response records search was conducted for the above referenced project by reviewing pertinent Northwest Information Center (NWIC) base maps that reference cultural resources records and reports, historic-period maps, and literature for San Francisco County. Please note that use of the term cultural resources includes archaeological resources and historical buildings and/or structures.

Your project is subject to federal requirements, and, therefore, has an Area of Potential Effects (APE). As specified in your request, your APE is a ¼ mile radius. Therefore, if you or the Federal Agency later identifies a larger APE than the one that we used, you will need to resubmit the records search with a map that clearly depicts the appropriate APE.

Review of this information indicates that there have been no cultural resource studies that cover the Potrero HOPE SF Master Plan NEPA project area. There have been eleven "Other Reports" that included the project area. "Other reports" are reports with little or no field work and/or missing maps or inadequate locational information (see enclosed Report Listing). This project area contains no recorded archaeological resources. Local, state and federal inventories include no recorded buildings or structures within the proposed project area, however there are several listings within the APE. Local listings include three properties within the APE, the Dogpatch District, and the Kerrigan House (Landmark #48) and Potrero Hills Neighborhood House (Landmark #86). The State Office of Historic Preservation's Historic Properties Directory (OHP

HPD) indicated sixteen historic properties within the APE. See enclosed OHP HPD pages. Following is a summary of these properties with their status codes (please note that one or more properties are listed with one or more status codes):

- 3 properties with 3D, meaning they appear eligible for the NR as a contributor to a NR eligible district through survey evaluation.
- 2 properties with 5D2, meaning these properties are contributors to a district that is eligible for local listing or designation.
- 1 property with 5S2, meaning this individual property is eligible for local listing or designation.
- 2 properties with 6L, meaning they were determined ineligible for Local Listing or designation through local government review process; may warrant special consideration in local planning.
- 3 properties with 6Y, meaning they were determined ineligible for the NR by consensus through Section 106 process, but have not been evaluated for the CR or Local Listing.
- 4 properties with 6Z, meaning they were found ineligible for the NR, CR, or local designation through survey evaluation.
- 1 property with 7N1, meaning it needs to be reevaluated, may become eligible for NR with restoration or when meets other specific conditions.

In addition to these inventories, the NWIC base maps show no recorded buildings or structures in the project area.

At the time of Euroamerican contact the Native Americans that lived in the area were speakers of the Ramaytush language, part of the Costanoan language family (Levy 1978:485). There are no Native American resources in or adjacent to the proposed project area referenced in the ethnographic literature.

Based on an evaluation of the environmental setting and features associated with known sites, Native American resources in this part of San Francisco County have been found in low lying areas marginal to the San Francisco Bayshore. The Potrero HOPE SF Master Plan NEPA project area contains hillside terraces on Potrero Hill. Given the dissimilarity of one or more of these environmental factors, there is a low potential of identifying unrecorded Native American resources in the proposed Potrero HOPE SF Master Plan NEPA project area.

Review of historical literature and maps indicated the possibility of historic-period archaeological resources within the Potrero HOPE SF Master Plan NEPA project area. The 1915 USGS San Francisco topographic quadrangle map indicated approximately

fifteen buildings within the project area. With this in mind, there is a moderate to high potential of identifying unrecorded historic-period archaeological resources in the proposed Potrero HOPE SF Master Plan NEPA project area.

The 1956 USGS San Francisco North 7.5-minute topographic quadrangle depicts an urban area indicating numerous buildings or structures within the Potrero HOPE SF Master Plan NEPA project area. These unrecorded buildings/structures meet the Office of Historic Preservation's minimum age standard that buildings, structures, and objects 45 years or older may be of historical value.

# **RECOMMENDATIONS:**

- 1) There is a low possibility of identifying Native American archaeological resources and a moderate to high possibility of identifying historic-period archaeological resources in the project area. We recommend a qualified archaeologist conduct further archival and field study to identify cultural resources. Field study may include, but is not limited to, pedestrian survey, hand auger sampling, shovel test units, or geoarchaeological analyses as well as other common methods used to identify the presence of archaeological resources. Please refer to the list of consultants who meet the Secretary of Interior's Standards at <a href="http://www.chrisinfo.org">http://www.chrisinfo.org</a>.
- 2) Our research indicates that there may be several unrecorded historic properties in the project area and there are sixteen recorded historic properties and possibly several unrecorded historic properties in the APE. Therefore, it is recommended that the agency responsible for Section 106 compliance consult with the Office of Historic Preservation regarding potential impacts to these buildings or structures:

Project Review and Compliance Unit Office of Historic Preservation P.O. Box 942896 Sacramento, CA 94296-0001 (916) 653-6624

- Review for possible historic-period buildings or structures has included only those sources listed in the attached bibliography and should not be considered comprehensive.
- 4) If archaeological resources are encountered <u>during construction</u>, work should be temporarily halted in the vicinity of the discovered materials and workers should avoid altering the materials and their context until a qualified professional archaeologist has evaluated the situation and provided appropriate recommendations. <u>Project personnel</u>

should not collect cultural resources. Native American resources include chert or obsidian flakes, projectile points, mortars, and pestles; and dark friable soil containing shell and bone dietary debris, heat-affected rock, or human burials. Historic-period resources include stone or adobe foundations or walls; structures and remains with square nails; and refuse deposits or bottle dumps, often located in old wells or privies.

5) It is recommended that any identified cultural resources be recorded on DPR 523 historic resource recordation forms, available online from the Office of Historic Preservation's website: http://ohp.parks.ca.gov/default.asp?page\_id=1069

Thank you for using our services. Please contact this office if you have any questions, (707) 588-8455.

Sincerely,

Jillian Guldenbrein Researcher

#### LITERATURE REVIEWED

In addition to archaeological maps and site records on file at the Northwest Information Center of the Historical Resources Information System, the following literature was reviewed:

#### Bowman, J.N.

- 1951 Adobe Houses in the San Francisco Bay Region. In Geologic Guidebook of the San Francisco Bay Counties, Bulletin 154. California Division of Mines, Ferry Building, San Francisco, CA.
- City and County of San Francisco, Department of City Planning
  - 1992 The Preservation Element of the Master Plan: Proposal for Citizen Review. City and County of San Francisco, Department of City Planning, San Francisco, CA.
- Gebhard, David, Roger Montgomery, Robert Winter, John Woodbridge, and Sally Woodbridge 1973 A Guide to Architecture in San Francisco and Northern California. Peregrine Smith, Inc., Santa Barbara, CA.
- Helley, E.J., K.R. Lajoie, W.E. Spangle, and M.L. Blair
  - 1979 Flatland Deposits of the San Francisco Bay Region Their Geology and Engineering Properties, and Their Importance to Comprehensive Planning. Geological Survey Professional Paper 943. United States Geological Survey and Department of Housing and Urban Development.
- Hoover, Mildred Brooke, Hero Eugene Rensch, and Ethel Rensch, revised by William N. Abeloe 1966 *Historic Spots in California*. Third Edition. Stanford University Press, Stanford, CA.
- Hoover, Mildred Brooke, Hero Eugene Rensch, and Ethel Rensch, William N. Abeloe, revised by Douglas E. Kyle
  - 1990 Historic Spots in California. Fourth Edition. Stanford University Press, Stanford, CA.

#### Hope, Andrew

2005 Caltrans Statewide Historic Bridge Inventory Update. Caltrans, Division of Environmental Analysis, Sacramento, CA.

#### Kroeber, A.L.

1925 Handbook of the Indians of California. Bureau of American Ethnology, Bulletin 78, Smithsonian Institution, Washington, D.C. (Reprint by Dover Publications, Inc., New York, 1976).

#### Levy, Richard

1978 Costanoan. In California, edited by Robert F. Heizer, pp. 485-495. Handbook of North American Indians, vol. 8, William C. Sturtevant, general editor. Smithsonian Institution, Washington, D.C.

#### Milliken, Randall

1995 A Time of Little Choice: The Disintegration of Tribal Culture in the San Francisco Bay Area 1769-1810. Ballena Press Anthropological Papers No. 43, Menlo Park.

- Myers, William A. (editor)
  - 1977 Historic Civil Engineering Landmarks of San Francisco and Northern California.

    Prepared by The History and Heritage Committee, San Francisco Section, American Society of Civil Engineers. Pacific Gas and Electric Company, San Francisco.
- Nelson, N.C.
  - 1909 Shellmounds of the San Francisco Bay Region. University of California Publications in American Archaeology and Ethnology 7(4):309-356. Berkeley. (Reprint by Kraus Reprint Corporation, New York, 1964).
- Nichols, Donald R., and Nancy A. Wright
  - 1971 Preliminary Map of Historic Margins of Marshland, San Francisco Bay, California. U.S. Geological Survey Open File Map. U.S. Department of the Interior, Geological Survey in cooperation with the U.S. Department of Housing and Urban Development, Washington, D.C.
- Olmsted, Roger, Nancy Olmsted, David Fredrickson and Vance Bente 1982 San Francisco Bayside: Historical Cultural Resource Survey. Resource Consultants, San Francisco, CA.
- Rudo, Mark Ogden
  - 1982 The Prehistory of San Francisco. Unpublished Master of Arts Thesis, Department of Anthropology, San Francisco State University, San Francisco, CA.
- State of California Department of Parks and Recreation
  - 1976 California Inventory of Historic Resources. State of California Department of Parks and Recreation, Sacramento.
- State of California Office of Historic Preservation \*\*
  - 2011 Historic Properties Directory. Listing by City (through August 2011). State of California Office of Historic Preservation, Sacramento.
- Swan, Christopher
  - 1973 Cable Car. Ten Speed Press, Berkeley, CA.
- Williams, James C.
  - 1997 Energy and the Making of Modern California. The University of Akron Press, Akron, OH.
- Woodbridge, Sally B.
  - 1988 California Architecture: Historic American Buildings Survey. Chronicle Books, San Francisco, CA.
- \*\*Note that the Office of Historic Preservation's Historic Properties Directory includes National Register, State Registered Landmarks, California Points of Historical Interest, and the California Register of Historical Resources as well as Certified Local Government surveys that have undergone Section 106 review.

Appendix 4.6F Programmatic Agreement. CCSF, CHRO, Advisory Council on Historic Preservation Re: Historic Properties Affected by use of Revenue from HUD

# PROGRAMMATIC AGREEMENT (PA) BY AND AMONG

# THE CITY AND COUNTY OF SAN FRANCISCO, THE CALIFORNIA STATE HISTORIC PRESERVATION OFFICER, AND THE ADVISORY COUNCIL ON HISTORIC PRESERVATION REGARDING HISTORIC PROPERTIES AFFECTED BY USE OF REVENUE FROM THE DEPARTMENT OF HOUSING AND URBAN DEVELOPMENT PART 58 PROGRAMS

WHEREAS, the City and County of San Francisco ("City"), a "Responsible Entity" under 24 C.F.R. Part 58, proposes to administer and fund projects and programs (hereinafter referred to as "Undertakings," as defined in 36 C.F.R. 800.16y) in the City and County of San Francisco with monies from the U.S. Department of Housing and Urban Development ("HUD") programs ("Programs") delegated to the City pursuant to 24 C.F.R. Part 58 or any other pertinent HUD regulations; and

WHEREAS, pursuant to the Housing and Community Development Act of 1974, as amended, HUD has delegated to the City its responsibility to request the comments of the Advisory Council on Historic Preservation (ACHP) pursuant to Section 106 of the National Historic Preservation Act of 1966, as amended, (16 U.S.C. §470f); and

WHEREAS, the City has determined that the implementation of these Undertakings and Programs may have an effect on properties included in or eligible for inclusion in the National Register of Historic Places ("Historic Properties") and has consulted with the California State Historic Preservation Officer ("SHPO") and the Advisory Council on Historic Preservation ("ACHP") pursuant to Section 800.14(b) of the regulations, 36 C.F.R. Part 800, implementing Section 106 of the National Historic Preservation Act (16 U.S.C. 470f) ("Act"); and

WHEREAS, the City is a Certified Local Government ("CLG") pursuant to Section 101 of the Act and its implementing regulations found at 36 CFR Part 61; and as such has a qualified staff in the employ of the San Francisco Planning Department which possesses the professional expertise necessary to evaluate properties which may be significant in the fields of architecture, history and archeology; this staff meets the appropriate qualifications set forth in 36 CFR Part 61, Appendix A and is knowledgeable in work relevant to the locale; and

WHEREAS, in light of these qualifications, the San Francisco Planning Department will provide oversight for the implementation, monitoring and reporting activities contemplated by this Undertaking; and

WHEREAS the Planning Department has created a workplan for a Comprehensive Citywide Cultural and Historical Resource Survey (Survey Plan) which is designed to complete cultural resource surveys in all active area plans and update and verify all pre-existing survey information within the area plans, as well as initiate independent surveys throughout the city while also developing a citywide context statement for San Francisco; and

WHEREAS, the Mayor's Office of Community Development, the Mayor's Office of Housing and the Planning Department will execute a Memorandum of Understanding (MOU) that will set

forth any additional procedures that may be necessary to implement Section 106 Review of Undertakings covered by this Agreement; and

WHEREAS, pursuant to the ACHP"s Section 106 regulations, "Protection of Historic and Cultural Properties" ("Regulations") (36 CFR §800.2(c), the City has requested the comments of the ACHP; and

WHEREAS, pursuant to the Council"s Section 106 regulations, the City has conducted outreach and has actively sought and requested the comments and participation of Indian tribes that attach religious and cultural significance to historic properties that may be affected by Undertakings funded under the terms of this Agreement; and these Tribes did not respond to our requests to engage in such consultation; and,

WHEREAS, the City will continue to conduct outreach and will actively seek and request the comments and participation of Indian tribes that attach religious and cultural significance to historic properties that may be affected by Undertakings funded under the terms of this Agreement; and

WHEREAS, pursuant to the Council's Section 106 Regulations, the City has considered the nature of the program and its likely effects on historic properties and has taken steps to involve individuals, organizations and entities likely to be effected by the Undertaking; and

WHEREAS, pursuant to the Council's Section 106 Regulations, the City has arranged for public participation appropriate to the subject matter and scope of the Programmatic Agreement by providing notice to the public and has held hearings before the Landmarks Preservation Board concerning the Undertaking for the purpose of informing the public and including them in the consultation process; and

WHEREAS, subrecipients receiving Part 58 funds, which are the subject matter of this agreement, by, from or through the City agree as a condition of receiving funding to comply fully with the requirements of the National Historic Preservation Act of 1966 (16 U.S.C. 470) and the procedures set forth in 36 C.F.R. Part 800 on the Historic Preservation Procedures for Protection of Historic Properties; and

WHEREAS, the goals and objectives of this Programmatic Agreement are to (1) provide a coordinated, clear and efficient process for implementation of Section 106, (2) identify and protect historic resources while facilitating the production of affordable housing and the construction of and rehabilitation of community and public facilities, (3) provide an orderly process for the resolution of conflicts, consideration of feasible alternatives and appropriate mitigation, (5) maintain the confidence of the public in the City as a Certified Local Government and (6) provide for public participation in the local implementation of Section 106; and

NOW, THEREFORE, the City, the SHPO, and the ACHP agree that the Undertakings shall be administered in accordance with the following stipulations to satisfy the City's Section 106 responsibilities for all individual Undertakings of the Programs.

#### **STIPULATIONS**

The City will ensure that the following measures are carried out:

#### I. TERMINATION OF EXISTING MEMORANDUM OF UNDERSTANDING.

A. The Memorandum of Agreement (MOA) entered into on September 16, 1982 by the Advisory Council on Historic Preservation, the California State Historic Preservation Officer and the City and County of San Francisco is hereby terminated by mutual agreement and is no longer in effect as of the effective date of this Programmatic Agreement. The stipulations agreed to in the MOA are replaced in their entirety by the stipulations agreed to in this PA.

#### II. APPLICABILITY OF THE PROGRAMMATIC AGREEMENT

- A. The City shall comply with the stipulations set forth in this Programmatic Agreement ("PA") for all Undertakings that (1) are assisted in whole or in part by revenues from the HUD Programs subject to 24 CFR Part 58 and that (2) can result in changes in the character or use of any Historic Properties that are located in an Undertaking"s Area of Potential Effect ("APE"), as defined in Stipulation VI, below.
- B. The review process established by this PA shall be completed before the City's final approval of any application for assistance under these Programs, before a property is altered by either the City or a property owner, and before the City or a property owner initiates construction or makes an irrevocable commitment to construction that may affect a property that is fifty (50) years of age or older, or that is otherwise eligible for listing in the National Register of Historic Places.
- C. Any Undertaking not qualifying for review under the terms of this PA but nevertheless subject to Section 106 of the National Historic Preservation Act (16 U.S.C. 470f) shall be reviewed in accordance with 36 CFR Part 800, even if such Undertaking involves a building, structure, site or object that is less than 50 years old.

# III. COORDINATION WITH OTHER FEDERAL AGENCIES –36 CFR §800.2

A. Other Federal agencies providing permits, licenses, or financial assistance for Program activities covered under the terms of this Agreement may, with the concurrence of the City and SHPO, satisfy their Section 106 responsibilities by accepting and complying with the terms of this Agreement. In such situations, the City and the Federal Agency shall notify the SHPO and ACHP in writing of their intent to use this Agreement to achieve compliance with Section 106 requirements. If the SHPO and ACHP do not respond within 21 days of receipt of such a notice of intent, the City and other Federal agency will assume SHPO and ACHP concurrence, as referenced above. Copies of all such notification letters

shall be maintained in the files established by Certified Staff for each such undertaking.

# IV. UNDERTAKINGS NOT REQUIRING REVIEW BY THE SHPO OR THE ACHP

The following Undertakings do not require review by SHPO or ACHP and no signatory is required by this PA to determine the National Register of Historic Places ("NRHP") eligibility of properties affected by these Undertakings.

- A. Undertakings only affecting properties that are less than fifty (50) years old.
- B. Undertakings limited exclusively to interior portions of single-family residential properties where the proposed work will not be visible from the property's exterior.
- C. Undertakings limited exclusively to the activities listed in Appendix "A" of this PA. Undertakings not so limited shall be reviewed pursuant to this PA. Undertakings involving Historic Properties but nevertheless exempt from review pursuant to Appendix "A" shall be designed to conform to the greatest extent feasible with the California State Historic Building Code, [State of California, Title 24, Building Standards, Part 8 ("SHBC")] as well as Secretary of the Interior's Standards for the Treatment of Historic Properties with Guidelines for Preserving, Rehabilitating, Restoring & Reconstructing Historic Building, 1995.
- D. The City shall document actions taken pursuant to this Stipulation in the manner prescribed in Stipulation XIX.A.

# V. CERTIFIED LOCAL GOVERNMENT COORDINATION; CITY STAFFING

- A. The responsibilities of the City under the terms of this PA shall be coordinated by assigned individual(s) employed by the San Francisco Planning Department who meet the Secretary of the Interior"s Professional Qualification Standards in History and Architectural History found at 36 CFR Part 61, Appendix A.
- B. All such reviews, as required under this PA, shall be carried out by or under the direction of the City"s CLG Coordinator. The City shall allocate appropriate staff as necessary to ensure that its responsibilities under this PA are carried out. Such staff shall monitor, in keeping with the City"s standard environmental review, permit, and inspection processes, Undertakings included in Appendix A of this PA and shall certify that the manner in which they are implemented is consistent with the content of Appendix A. Such staff shall also certify that all other work subject to this PA is carried out in compliance with the PA's terms and shall include such certification in the documentation required pursuant to Stipulation XIX, "Documentation and Reporting of Activities", below.

#### VI. AREA OF POTENTIAL EFFECTS

- A. The Area of Potential Effects ("APE") for Undertakings covered by this PA shall be limited to the legal lot lines of a property when the Undertaking consists exclusively of rehabilitating a property"s interior or exterior features.
- B. Improvements to Infrastructure. The Area of Potential Effects for general construction and installation of infrastructure shall be as follows:
  - 1. Water and sewer lines, the APE shall be the trunk of the sewer and water line:
  - 2. Curb Cuts for disability access; the actual curb area under construction shall be the APE;
  - 3. Pavements; the APE shall be the pavement structure and pavement base.
  - 4. In all other infrastructure improvements the APE shall be analogous in purpose, structure and location to the APE of those listed in subsections 1 through 3 above.
- C. In all other cases, the City shall determine and document the area of potential effects, in accordance with 36 CFR §800.16(d).
- D. If a member of the public objects to the manner or scope in which the APE for an Undertaking has been delineated, the City shall seek to resolve the dispute in accordance with the procedures set forth in Stipulation XIV.C

#### VII. IDENTIFICATION AND EVALUATION OF HISTORIC PROPERTIES

- A. The City shall review all existing information on any property within an Undertaking"s APE, as required by 36 C.F.R. 800.4, to determine if such properties may be Historic Properties. At a minimum the City shall:
  - 1. Review the current listing of the NRHP.
  - 2. Review lists of Historic Properties maintained by the City and SHPO, and the Northwest Information Center of the California Historical Resources Information System, Sonoma State University, Rohnert Park, California, or its successors and any other information available in the City's Planning Department records pertaining to any property within an Undertaking's APE.
  - 3. Visit the site and evaluate in accordance with the Section 106 process.
  - 4. If the property is one to which Indian Tribes attach religious and cultural significance, those Indian tribes will be consulted by the City regarding the Undertaking.

- 5. The City shall consult with the San Francisco Landmarks Preservation Advisory Board ("LPAB") when necessary to determine the significance of a resource.
- B. If a property is listed or has already been determined eligible for listing in the NRHP, the City shall proceed in accordance with Stipulation VIII, unless exempted by Stipulation IV.
- C. If the CITY, in consultation with the SHPO, has determined a property to be ineligible for listing in the NRHP within a period of five (5) years prior to the City"s approval of an Undertaking covered by this PA and if no other provision of this PA requires the City to take further steps with respect to the Undertaking, the City shall document the actions taken in the manner prescribed by Stipulation XIX.A and may authorize the Undertaking to proceed without further review.
- D. Unless exempt pursuant to Stipulation IV or to Sections B. and C. of this Stipulation, the City shall evaluate all properties that may be affected by an Undertaking using the National Register Criteria set forth in 36 CFR Section 60.4. All evaluations shall be documented by the City on a State of California Historic Resources Inventory Form DPR 523.
  - 1. If the City determines that the property is eligible for inclusion in the NRHP, the determination shall be documented on a State of California Historic Resources Inventory Form DPR 523 and submitted by the City to the SHPO for review.
    - a. If the SHPO concurs in the determination, the property shall be considered a Historic Property under this PA.
    - b. If the SHPO does not concur in the determination, the City and the SHPO shall immediately consult for a period of time not to exceed ten (10) calendar days to resolve this disagreement. If the disagreement cannot be resolved within this time frame, the City shall obtain a determination of NRHP eligibility from the Keeper of the National Register in accordance with 36 CFR Section 800.4(c)(2). The Keeper's determination shall be final and binding on the parties of this PA.
    - c. If the SHPO does not respond to the City's determination within fifteen (15) calendar days following receipt, the City may assume that the SHPO does not object to the determination and shall proceed in accordance with any other applicable requirements of this PA.
  - 2. If the City determines that the property is not eligible for inclusion in the NRHP, the City may proceed in accordance with any other applicable

requirements of this PA. The City is not required to submit such determination individually to the SHPO for review but shall submit a list of such properties semi-annually as part of the documentation required pursuant to Stipulation XIX. Such properties shall not be considered Historic Properties under this PA for a period of five (5) years following the date of the determination and need not be reevaluated during this time frame, unless any signatory to this PA notifies the other signatories in writing that changing perceptions of significance justify a reevaluation.

#### VIII. TREATMENT OF HISTORIC PROPERTIES

A. Section B (Rehabilitation – Option 1) of this Stipulation shall be followed when an Undertaking does NOT involve investment tax credits pursuant to Section 47 of the Internal Revenue Code of 1986, as amended ("IRC"), when Part 2 certification under the IRC is denied, or when an Undertaking is not changed in accordance with any conditions attached to Part 2 certification under the IRC. Otherwise, Section C (Rehabilitation – Option 2 – IRC) of this Stipulation shall be followed.

# B. Rehabilitation – Option 1

The City shall ensure that scopes of work, plans and specification for Undertakings that may affect Historic Properties and that are not exempt from review under this PA conform to the recommended approaches in the Secretary of the Interior's Standards for the Treatment of Historic Properties with Guidelines for Preserving, Rehabilitating, Restoring & Reconstructing Historic Building, 1995 ("Standards") and to the greatest feasible extent, to the SHBC.

- 1. The City shall review appropriate project documents to determine conformance of the Undertaking with the Standards and SHBC.
  - a. If the City determines that the Undertaking conforms to the Standards and the SHBC and if no other provisions of this PA require the City to take further steps with respect to the Undertaking, the City shall document the actions taken in the manner prescribed by Stipulation XIX.A and may authorize the Undertaking to proceed without further review.
  - b. If the City determines that the Undertaking does not conform to the Standards and SHBC, the City shall recommend changes to ensure that the Undertaking conforms to the Standards and the SHBC. If the recommended changes are adopted, the City shall determine that the Undertaking conforms to the Standards and SHBC. If no other provisions of this PA require the City to take further steps with respect to the Undertaking, the City shall document the

- actions taken in the manner prescribed by Stipulation XIX.A and may authorize the Undertaking to proceed without further review.
- c. If the Undertaking is not changed to conform to the Standards and the SHBC, the City and the SHPO shall consult for a period of time not to exceed thirty (30) calendar days to develop a Standard Mitigation Measures Agreement ("SMMA") in accordance with Stipulation IX unless the SHPO recommends that development of a SMMA is not appropriate. If a SMMA is developed and executed by the City and the SHPO, and if no other provision of the PA requires the City to take further steps with respect to the Undertaking, the City shall document the actions taken in the manner prescribed by Stipulation XIX.A and may authorize the Undertaking to proceed without further review.
- d. When the Undertaking does not meet the Standards and the SHBC and the SHPO recommends that development of a SMMA is not appropriate, the City shall immediately notify the ACHP and initiate the consultation process set forth in 36 CF R Section 800.6.

## C. Rehabilitation – Option 2 – IRC

- 1. If the owner of a property subject to the terms of this PA applies for investment tax credits pursuant to the IRC, the City shall ensure that the following measures are implemented before authorizing the Undertaking to proceed:
  - a. If the property owner applies to the National Park Service ("NPS") for Part 1 Certification and is denied certification, no further review of the Undertaking is required as of effective the date of NPS denial, unless the Undertaking may affect other Historic Properties. If no other Historic Properties may be affected, the City may determine in writing that there are no Historic Properties within the Undertaking's APE. If no other provisions of the PA require the City to take further steps with respect to the Undertaking, the City shall document the actions taken in the manner prescribed by Stipulation XIX.A and may authorize the Undertaking to proceed without further review.
  - b. If the property owner submits a Part 2 Historic Preservation Certification Application to NPS, the review required by the certification process shall supersede the Option 1 review specified above. If the Undertaking receives Part 2 Certification from NPS without conditions, it shall be deemed to conform to the Standards and will require no further review under this PA. If the Undertaking is certified with conditions, the City shall require that

the Undertaking be changed in accordance with the conditions before granting any discretionary approval. If the Undertaking is changed accordingly, no further review under this PA will be required. The City shall document the successful completion of the Part 2 Certification Process in the manner prescribed by Stipulation XIX.A. and may authorize the Undertaking to proceed.

- c. If Part 2 Certification is denied or if the Undertaking is not changed in accordance with conditions attached to the certification, review of the Undertaking shall proceed in accordance with Section B.1.c or Section B.1.d of this Stipulation.
- D. Relocation of Historic Properties Individual Properties and Historic District Contributors
  - 1. If relocation of a Historic Property is an Undertaking or part of an Undertaking subject to this PA and the Historic Property contributes to a historic district, every reasonable effort shall be made by the City to relocate the Property within the same historic district. Before approving any relocation, the City shall forward to the SHPO documentation that explains the need for relocation, describes the relocation site, indicates why the proposed relocation site was selected, states whether the relocation site contains archeological properties, and summarizes the alternatives to relocation that were considered. If the SHPO does not respond to the City's submittal within thirty (30) calendar days following receipt, and if no other provision of this PA requires the City to take further steps with respect to the Undertaking, the City shall document the actions taken in the manner prescribed by Stipulation XIX.A. and may authorize the Undertaking to proceed without further review.
    - a. If the SHPO agrees to the relocation as proposed and if no other provision of this PA requires the City to take further steps with respect to the Undertaking, the City shall document the actions taken in the manner prescribed by Stipulation XIX.A. and may authorize the Undertaking to proceed without further review.
    - b. If the SHPO does not agree to the relocation as proposed, the City and the SHPO shall consult for a period of time not to exceed thirty (30) calendar days to identify a mutually acceptable relocation site. If the City and SHPO identify a mutually acceptable relocation site and if no other provision of this PA requires the City to take further steps with respect to the Undertaking, the City shall document the actions taken in the manner prescribed by Stipulation XIX.A. and may authorize the Undertaking to proceed without further review.

- c. Any relocation of Historic Properties pursuant to this PA shall be carried out in accordance with the recognized approaches in *Moving Historic Buildings* (John Obed Curtis, reprinted 1991 by W. Patram for the International Association of Structural Movers, IASM, P.O. Box 1213) by a professional mover who has the capability to move historic properties properly.
- d. If no mutually acceptable relocation site is identified, the City and the SHPO shall consult to develop a SMMA in accordance with Stipulation IX unless the SHPO recommends that a SMMA is not appropriate. If a SMMA is developed and no other provisions of this PA require the City to take further steps with respect to the Undertaking, the City shall document the actions taken in the manner prescribed by Stipulation XIX.A and may authorize the Undertaking to proceed without further review.
- e. When no mutually acceptable relocation site is identified or the SHPO recommends that a SMMA is not appropriate, the City shall immediately notify the ACHP and initiate the consultation process set forth in 36 CFR Section 800.6.

#### E. Demolition

- 1. If demolition of an Historic Property is an Undertaking or part of an Undertaking subject to this PA, the City shall forward documentation to the SHPO that explains the need for demolition, includes an independent structural analysis of the Historic Property (if demolition of the property is required in whole or in part due to a lack of structural integrity), summarizes alternatives considered, discusses future plans for the site, sets forth a mitigation plan and includes comments received from the public. If the SHPO does not respond to the City's submittal within 30 (thirty) calendar days following receipt, the City shall initiated the consultation process set forth in 36 CFR Section 800.6.
- 2. If the SHPO agrees to the proposed demolition and determines that development and execution of a SMMA in accordance with Stipulation IX is appropriate, the City and the SHPO shall proceed with development and execution of a SMMA. If no other provision of this PA requires the City to take further steps with respect to the Undertaking, the City shall document the actions taken in the manner prescribed by Stipulation XIX.A and may authorize the Undertaking to proceed without further review.
- 3. When the SHPO does not agree to the proposed demolition or determines that development of a SMMA is not appropriate, the City shall immediately notify the ACHP and initiate the consultation process set forth in 36 CFR Section 800.6.

- F. New Construction and Relocation of Non-Historic Properties
  - 1. The City shall ensure that the design of any new construction, in-fill construction or construction of additions to Historic Properties is compatible with the historic qualities of the Historic Property, of any historic district or of adjacent historic buildings in terms of size, scale, massing, color, features, and materials and that the design is responsive to the recommended approaches for new construction set forth in the Standards. In addition, the City shall ensure that any proposal to move a non-historic property next to a Historic Property or into a historic district as well as any subsequent work on the exterior of the non-historic property responsive to the recommendations set forth in "District/Neighborhood" section of the Standards.
    - a. The City shall review appropriate project documents to determine conformance of the Undertaking to the design requirements set forth in Section F.1 of this Stipulation VIII.
    - b. If the City determines that the Undertaking conforms and if no other provision of the PA requires the City to take further steps with respect to the Undertaking, the City shall document the actions taken in the manner prescribed by Stipulation XIX.A and may authorize the Undertaking to proceed without further review.
    - c. If the City determines that the Undertaking does not conform or would otherwise result in an adverse effect to Historic Properties, the City shall recommend changes to ensure that the Undertaking conforms or that adverse effects can be avoided. If the recommended changes are adopted, the City shall determine that the Undertaking conforms to the design requirements set forth in Section F.1 of this Stipulation VIII and will not otherwise adversely affect Historic Properties. If no other provisions of this PA require the City to take further steps with respect to the Undertaking, the City shall document the actions taken in the manner prescribed by Stipulation XIX.A and may authorize the Undertaking to proceed without further review.
    - d. If the recommended changes are not adopted, the City and the SHPO shall consult for a period of time not to exceed thirty (30) calendar days to develop a SMMA in accordance with Stipulation IX. unless the SHPO recommends that the development of a SMMA is not appropriate. If a SMMA is developed and executed and no other provision of the PA requires the City to take further steps with respect to the Undertaking, the City shall document the

- actions taken in the manner prescribed by Stipulation XIX.A and may authorize the Undertaking to proceed without further review.
- e. When an Undertaking does not conform to the design requirements set forth in Section F.1 of this Stipulation VIII., will otherwise adversely affect Historic Properties, or the SHPO recommends that development of a SMMA is not appropriate, the City shall immediately notify the ACHP and initiate the consultation process set forth in 36 CFR Section 800.6.

#### IX. RESOLUTION OF ADVERSE EFFECTS

- A. When required by the terms of this PA, the City and the SHPO shall consult for a period of time not to exceed thirty (30) calendar days to determine if Historic Properties affected by an Undertaking should be treated in accordance with the Standard Mitigation Measures set forth in Appendix B of this PA or if the consultation process set forth in 36 SFR Section 800.6 should be initiated.
  - 1. As part of this consultation, the City shall provide the SHPO with documentation that may include but may not necessarily be limited to an alternatives analysis, recent independent structural analyses or other assessments of a Historic Property"s condition, cost estimates for rehabilitation, information about any economic, social or program-related considerations that should be taken into account, marketing studies and a draft SMMA prepared in accordance with Appendix B of this PA.
  - 2. If the City and the SHPO determine that the effects of the Undertaking may be resolved by executing and implementing a SMMA, the City and SHPO shall execute and the City shall implement a SMMA developed in compliance with Appendix B of this PA. The City shall promptly furnish the SHPO with a copy of the fully executed SMMA. If no other provision of this PA requires the City to take further steps; with respect to the Undertaking, the City shall document the actions taken in the manner prescribed by Stipulation XIX.A and may authorize the Undertaking to proceed without further review.
  - 3. If the City and the SHPO cannot agree on the terms of a SMMA or if the SHPO does not respond to the City's request for consultation within the time frame applicable to this consultation, the City shall notify the ACHP and initiate the consultation process set forth in 36 CFR Section 800.6.
  - B. The City and the SHPO shall not execute a SMMA under any of the following circumstances without first completing the consultation process set forth in 36 CFR Section 800.6:

- 1. When the SHPO determines that a SMMA is not appropriate for the Undertaking:
- 2. When the SHPO fails to respond within the time frame applicable to this consultation;
- 3. When the Undertaking will adversely affect a National Historic Landmark;
- 4. When human remains are present within the Undertakings APE.

#### X. EMERGENCY UNDERTAKINGS

- A. This Stipulation shall apply only to situations in which a duly authorized local official has determined in accordance with applicable law, that an imminent threat to the public health and safety exists and that such threat must be removed forthwith ("Emergency Conditions").
- B. When the City determines that Emergency Conditions require immediate demolition of a Historic Property in connection with an activity subject to this PA, the City shall in writing, concurrently notify the Council, the Landmarks Preservation Advisory Board, the State Historic Preservation Officer and any Indian Tribe that may attach religious and cultural significance of the proposed removal and afford these parties a maximum of seven (7) days to comment on the proposed demolition. Any notification by the City shall be accompanied by documentation that includes, but is not limited to, a description of the Emergency Conditions, the name location and significance of the affected Historic Property, an assessment of the historic Property's current condition supplemented by photographs, and the date by which the Emergency Conditions must be abated. If the City determines that circumstances do not permit seven days for comment, the City shall notify the Council, the SHPO, the LPAB and the Indian tribe and invite any comments within the time available
- C. The City shall require that any mitigation measures recommended by the Council, the LPAB, the SHPO and any affected Indian Tribe be implemented if the City deems such measures to be feasible.
- D. The City shall document the actions taken pursuant to this Stipulation in the manner prescribed by Stipulation XIX.A.
- E. Immediate rescue and salvage operations conducted to preserve life and property are exempt from the provisions of Section 106. [36 CFR §800.12(d)].

#### XI. CONSIDERATION AND TREATMENT OF ARCHEOLOGICAL RESOURCES

- A. The following types of ground-disturbing activities have the potential to affect archeological resources:
  - 1. Ground disturbing site preparation, such as grading or excavation, in connection with property relocation or new construction.
  - 2. Footing and foundation work occurring more than two feet from any existing footings or foundations, including soils improvement/densification techniques.
  - 3. Installation of underground utilities such as sewer and water lines, storm drains, electrical, gas or leach lines and septic tanks, except where installation is restricted to areas previously disturbed by installation of these utilities.
  - 4. Installation of underground irrigation or sprinkler systems, except where installation is restricted to areas previously disturbed by such systems.
- B. When an Undertaking may include the foregoing types of ground-disturbing activities and the Undertaking does not qualify as an exception under this provision, the City shall request that the Northwest Information Center of the California Historical Resources Information System at Sonoma State University, Rohnert Park, California ("IC") conduct a records search for the Undertaking"s APE.

#### 1. Exceptions

- a. The City is NOT required to request the IC for a records search under the following circumstances:
  - i. When the ground-disturbing activities set forth in Sections A.2, A.3 and A.4 of this stipulation will occur exclusively within the legal lot lines of a parcel used as a single family residence, or
  - ii. When the ground-disturbing activities set forth in the Sections A.2, A.3 and A.4 of this stipulation will be outside the legal lot lines of a single family residence and will be confined to areas previously disturbed by such activities.
- C. Unless the IC informs the City that an archeological property is located within the Undertaking"s APE or recommends that a qualified archeologist conduct a survey or an archival research of the APE, no further consideration of archeological resources by the City is required. If no other provision of this PA requires the City to take further steps with respect to the Undertaking, the City shall document the actions taken in the manner prescribed by Stipulation XIX.A and may authorize the Undertaking to proceed without further review.

- D. If the IC informs the City that an archeological property is located within the Undertaking"s APE or recommends that a survey be conducted, the City shall promptly furnish the SHPO with a copy of the IC"s response and request the comments of the SHPO.
  - 1. If the SHPO recommends that the APE should be surveyed or subject to archival research, the City shall engage a qualified archeologist to conduct the survey of the APE and prepare a written report.
  - 2. If the SHPO recommends that a survey is not necessary and the Undertaking"s APE does not contain a known archeological resource, no further consideration of such resources by the City is required. If no other provisions of this PA require the City to take further steps with respect to the Undertaking, the City shall document the actions taken in the manner prescribed by Stipulation XIX.A and may authorize the Undertaking to proceed without further review.
  - 3. If the Undertaking"s APE contains known archeological resources or such resources are identified through a survey, the City shall cause the Undertaking to be redesigned if feasible to avoid said resources and shall notify the SHPO of these actions. If no other provisions of this PA require the City to take further steps with respect to the Undertaking, the City shall document the actions taken in the manner prescribed by Stipulation XIX.A and may authorize the Undertaking to proceed without further review.
  - 4. If the Undertaking cannot be redesigned to avoid the resources, the City shall engage a qualified archeologist to evaluate the resources in accordance with the NRHP Criteria set forth in 36 CFR Section 60.4. This evaluation shall be documented by the archeologist in a written report submitted to the SHPO for review.
    - a. If the SHPO informs the City that the resources are Historic Properties, the City shall engage a qualified archeologist to develop a written data recovery and artifact disposition/curation plan that is consistent with the *Secretary of the Interior's Standards and Guidelines for Archeological Documentation* (36 CFR Part 61, Appendix A) that takes into account the ACHP"s publication, *Treatment of Archeological Properties* and subsequent revisions made by the ACHP as well as any applicable SHPO guidance, and whose disposition/curation provisions are consistent with applicable state law. Once approved by the SHPO, the City shall ensure that the plan is implemented by a qualified archeologist and that the results of the data recovery are documented in writing by the archaeologist in accordance with

applicable professional standards and guidelines. When data recovery has been completed and if no other provisions of this PA require the City to take further steps in respect to the Undertaking, the City shall document the actions taken in the manner prescribed by Stipulation XIX.A. and may authorize the Undertaking to proceed.

- b. If the SHPO informs the City that the resources are not Historic Properties, no further consideration of these resources by the City is required. If no other provision of the PA requires the City to take further steps with respect to the Undertaking, the City shall document the actions taken in the manner prescribed by Stipulation XIX.A and may authorize the Undertaking to proceed.
- E. As used in this Stipulation, "qualified archeologist" means a person who at a minimum meets the *Secretary of the Interior's Professional Qualifications Standards* (36 CFR Part 61, Appendix A) for archeology.
- F. The SHPO shall respond to any request for comments submitted under this Stipulation within fifteen (15) calendar days following receipt. The City may assume that the SHPO does not object to any action deemed by the City to be appropriate under this Stipulation if the SHPO fails to respond within this time frame. If no other provisions of the PA require the City to take further steps in respect to the Undertaking, the City shall document the actions taken in the manner prescribed by Stipulation XIX.A and may authorize the Undertaking to proceed.

#### XII. REVIEW OF CHANGES TO APPROVED UNDERTAKINGS

- A. The City shall promptly notify the SHPO upon discovery if:
  - 1. Previously approved scopes of work, plans or specifications for an Undertaking are changed so that, (a) the Undertaking is no longer exempt from review pursuant to Stipulation IV.C and (b) the nature of the change is such that the terms of the PA require the City to consult the SHPO about the modified Undertaking; or
  - 2. Amendments to previously executed SMMAs are proposed.
- B. If such changes or amendments are proposed and if not otherwise precluded by other Stipulations in the PA, the City and the SHPO shall comply with the provisions of Stipulation VIII in making any such changes or amendments to the Undertaking or to any SMMA.

#### XIII. DISCOVERIES AND UNANTICIPATED EFFECTS

- A. The City shall notify the SHPO as soon as possible if it appears that an Undertaking may affect a previously unidentified property that may be eligible for inclusion in the NRHP or affect a known Historic Property in an unanticipated manner. The City may suspend construction of all or part of the Undertaking in the vicinity of the discovery and require that reasonable measures be taken to avoid or minimize harm to the property until the City concludes consultation with the SHPO.
- B. If the newly discovered property has not previously been included in or determined eligible for inclusion in the NRHP, the City may assume that the property is eligible for purposes of this PA. The City shall notify the SHPO at the earliest possible time and consult to develop actions that take the effects of the Undertaking on the property into account. The City shall notify the SHPO of any time constraints, and the City and the SHPO shall mutually agree on the time frames for this consultation. The City shall provide the SHPO with written recommendations that take the effect of the Undertaking into account. If the SHPO does not object to the City"s recommendations within the agreed upon time frame, the City shall require the scope of work for the Undertaking to be modified as necessary to implement its recommendations.

#### XIV. PUBLIC INVOLVEMENT

- A. The City shall identify any public interest in the Undertakings subject to this PA; by informing the public about Historic Properties when complying with the public participation requirements set forth in 24 CFR Part 58 and in the regulations for any other Program delegated by HUD to the City as may be applicable.
- B. The City or the SHPO shall invite interested persons to participate in the development of SMMAs pursuant to Stipulation VIII and IX and to participate as interested parties whenever this PA mandates the consultation set forth in 36 CFR Section 800.6.
- C. The City shall, except where appropriate to protect confidentiality concerns of affected parties, provide the public with information about an undertaking and its effects on historic properties and seek public comment and input. Members of the public may also provide views on their own initiative for the agency official to consider in decision-making. The City may use the agency's procedures for public involvement under the National Environmental Policy Act or other program requirements in lieu of public involvement requirements in subpart B of 36 CFR part 800, if they provide adequate opportunities for public involvement consistent with that subpart.
- D. At any time during implementation of the measures stipulated in this PA, should a member of the public raise an objection pertaining to delineation of an APE or to

treatment of a Historic Property, the City shall notify the SHPO immediately of the objection and then proceed to consider the objection and consult, as needed, with the objecting party and the SHPO, for a period of time not to exceed fifteen (15) calendar days. If the City is unable to resolve the conflict, the City shall forward all documentation relevant to the dispute to the ACHP in accordance with 36 C.F.R. Section 800.2(b)(2). The City, in reaching a final decision regarding the dispute, shall take any ACHP comment provided into account. The City shall also consult with its Certified Local Government (CLG) Coordinator. The City's responsibility to carry out all other actions under this PA that are not the subject of the dispute shall remain unchanged.

1. If the objection pertains to a decision by the City and the SHPO to implement a SMMA pursuant to Stipulations VIII Or IX, the City shall immediately suspend work on the Undertaking and shall initiate consultation with the SHPO and the ACHP pursuant to 36 CFR Section 800.6.

## XV. TIME PERIODS FOR SHPO REVIEW

Unless otherwise stipulated, the SHPO shall respond within thirty (30) calendar days of receipt to any documentation submitted by the City pursuant to the requirements of this PA. If the SHPO does not respond within this time frame or within the time frames otherwise stipulated by this PA, the City shall proceed in accordance with the specific Stipulation(s) that apply to the SHPO review of the documentation submitted.

# XVI. DISPUTE RESOLUTION

- A. Should any signatory object within the time frames specified in this PA to any plans, specifications, documents or actions provided for review pursuant to this PA, the City shall consult with the objecting party to resolve the objection. If the City determines within fifteen (15) calendar days of receipt of any such objection that such objection cannot be resolved, the City shall forward all documentation relevant to the dispute to the ACHP in accordance with 36 C.F.R. 800.2(b)(2).
  - 1. Within thirty (30) calendar days after receipt of all pertinent documentation, the ACHP will either:
    - a. Provide the City with recommendations or comments that the City shall take into account in reaching a final decision regarding the dispute, or
    - b. Notify the City that it will comment in accordance with 36 CFR Section 800.7(c) and proceed to comment.

- 2. If the ACHP fails to provide recommendations or to comment within the specified time period, the City may implement that portion of the Undertaking subject to dispute under this Stipulation in accordance with any documentation as submitted and amended by the City.
- 3. Any ACHP comments provided to the City in response to such a request shall be taken into account by the City in accordance with 36 CFR 800.7(c)(4) with reference to the subject of the dispute. Any recommendation or comment provided by the ACHP will be interpreted to pertain only to the subject of the dispute. The responsibility of the City to carry out all actions under this PA that are not the subject of the dispute shall remain unchanged.

#### XVII. ANTICIPATORY DEMOLITION

The City agrees that it will not assist any party in avoiding the requirements of this PA or the National Historic Preservation Act, or, having legal power to prevent it, allow a significant adverse effect to an Historic Property to occur except when any such significant adverse effect is part of an approved SMMA. (National Historic Preservation Act of 1966, §110k) The City may, after consultation with the ACHP, determine that circumstances justify granting such assistance despite the adverse effects created or permitted by the party to be assisted.

#### XVIII. MONITORING

The SHPO and the ACHP may monitor or review activities carried out pursuant to this PA, and the ACHP shall review any activities if requested. The City shall cooperate with the SHPO and the ACHP in carrying out these monitoring and review activities by making all relevant non-privileged files available for inspection, upon reasonable notice from the SHPO and ACHP.

#### XIX. DOCUMENTATION, REPORTING AND REVIEW OF ACTIVITIES

- A. The City shall document in writing all actions taken pursuant to this PA, retain this documentation in its projects files, and include such documentation as necessary in the Programmatic Agreement Compliance Report(s) ("PACR") required pursuant to Section B of this Stipulation.
- B. The City shall provide the SHPO and the ACHP with a PACR on June 30 and December 31 of every year so long as this PA is in effect. The City shall also offer copies of PACR to the San Francisco area office of the U.S. Department of Housing and Urban Development (HUD) and shall provide HUD with copies, if HUD so requests.
  - 1. The PACR shall: summarize activities carried out under the terms of this PA; list by property address all Undertakings, excluding those set forth in Appendix A, that were reviewed pursuant to the PA; and document all decisions made with respect to "Identification and Evaluation of Historic

Properties", "Treatment of Historic Properties", "Resolutions of Adverse Effects", and "Considerations and Treatment of Archeological Resources", include copies of all SMMAs and present the views of the City regarding the usefulness of this PA in promoting the efficiency and effectiveness of both the Programs and the consideration of Historic Properties.

- C. The City shall make PACR"s available for public inspection and comment and invite the public to submit any comments to the ACHP, the SHPO and the City.
- D. The signatories to this PA shall review PACR"s and any comments submitted pursuant to Section C of this Stipulation. Based on that review, the signatories will determine whether this PA should be amended in accordance with Stipulations XX.

#### XX. AMENDMENTS

- A. Any party to this PA may request that it be amended whereupon the parties shall consult in accordance with 36 C.F.R. Sections 800.14 to consider such amendments
- B. Any resulting amendments or addenda shall be developed and executed by the parties in the same manner as the original PA.

#### XXI. CITY STAFFING

- A. The Certified Local Government Coordinator, for purposes of this agreement, must meet the minimum professional qualifications for history or architectural history as defined in 36 C.F.R. Part 61.
- B. The City will assign staff to assure that work is carried out as planned, and will maintain records for each project that documents compliance with the terms of this PA, and will retain the services of an Archeological Consultant ("AC") as the need may arise in accordance with Section IV.C of this PA.

#### XXII. TERMINATION

Any party to this PA may terminate the PA by providing one hundred eighty (180) calendar days notice to the other consulting parties, provided that the consulting parties shall consult during the period before termination to seek agreement on amendments or other actions that would avoid termination. In the event of termination, the City will comply with 36 C.F.R. Section 800 with respect to individual Undertakings covered by this PA.

#### XXIII. FAILURE TO COMPLY WITH THE PROGRAMMATIC AGREEMENT

In the event the City cannot carry out the terms of this PA, the City shall not take or sanction any action or make any commitment that would result in an adverse effect to Historic Properties or that would foreclose the ACHP"s consideration of modifications or alternatives to the Undertakings, and the City will comply with 36 C.F.R. Section 800 with regard to each individual Undertaking subject to this PA.

EXECUTION AND IMPLEMENTATION of this PA evidences that the City and County of San Francisco has afforded the ACHP a reasonable opportunity to comment on these Programs and that the City has satisfied its Section 106 responsibilities for all individual Undertakings of the Programs covered by this PA.

A DVISORY COLINCIL ON HISTORIC DRESERVATION

ADV	ISORT COUNCIL ON HISTORIC I RESERVATION		
By:	John Fowler, Executive Director.	Date:	
CITY	AND COUNTY OF SAN FRANCISCO		
By:	Gavin Newsom, Mayor	Date:	
APPI	ROVED AS TO FORM		
By:	DEPUTY CITY ATTORNEY CITY AND COUNTY OF SAN FRANCISCO	Date:	
CAL	IFORNIA STATE HISTORIC PRESERVATION OFFICER		
By:	Milford Wayne Donaldson	Date:	

#### APPENDIX A

The following Undertakings require only administrative review by the CITY and not the SHPO or the ACHP pursuant to Stipulation IV of this PA.

- 1. Demolition and rehabilitation of facilities that are not Historic Properties, except when a proposed addition of such facilities may affect a surrounding or adjacent historic district;
- 2. Repair, replacement and installation of the following systems provided that such work does not affect the exterior of a property or require new duct installation throughout the interior:
  - a. electrical work;
  - b. plumbing pipes and fixtures, including water heaters;
  - c. heating and air conditioning system improvements;
  - d. fire and smoke detector system installation;
  - e. sprinkler system installation;
  - f. ventilation system installation;
  - g. interior elevator or wheelchair conveying system; and
  - h. bathroom improvements where work is restricted to an existing bathroom.
- 3. Repair or partial replacement of porches, decks, cornices, exterior siding, doors, thresholds, balustrades, stairs, or other trim when the repair or replacement is done inkind to closely match existing material and form;
- 4. Installation of new shelf space or improvement of such, and repair, replacement, and installation of cabinets, countertops, and appliances;
- 5. Repair or replacement of fencing, gates and freestanding exterior walls when work is done in-kind to match existing materials and form;
- 6. Repair, replacement or installation of windows and storm windows (exterior, interior, metal or wood) provided these match the shape, size and materials of the historic windows and provided that, for storm windows, the meeting rail coincides with that of the historic window. Color should match trim. If reproduction of damaged elements must be accomplished with new materials then any reproduction or replacement shall be in kind;
- 7. Installation of new window jambs, jamb liners, and screens;
- 8. Caulking, weather-stripping, reglazing and repainting of windows;
- 9. Roof repair or replacement of historic roofing with materials that closely match existing materials and forms. Cement asbestos shingles may be replaced with asphalt-based shingles;
- 10. Repair, replacement or installation of gutters and down spouts;

- 11. Repainting and refinishing of exterior or interior surfaces, including but not limited to walls, floors, and ceilings, provided that harmful surface preparation treatments including but not limited to water blasting, sandblasting, and chemical removal are not used and that work is done in-kind to match existing material and form;
- 12. Repair or replacement of awnings and signs when work is done in-kind to closely match the existing material and form;
- 13. Installation of insulation, with the exception of area formaldehyde form insulation or any other thermal insulation with a water content into wall cavities, provided that decorative interior plaster or woodwork or exterior siding is not altered by this work item;
- 14. Installation or replacement of security devices, including dead bolts, door locks, window latches, security grilles, surveillance cameras and door peepholes, and electronic security systems;
- 15. Installation of grab bars, handrails, guardrails and minor interior and exterior modifications for disabled accessibility;
- 16. Modifications of and improvements to path of travel for persons with disabilities from, to and within a building, structure, playground, or park.
- 17. Repair or replacement of interior stairs when work is done in-kind to match existing material and form;
- 18. Replacement of non-significant flat stock trim
- 19. Repair or replacement of existing roads, driveways, sidewalks, curbs, curb ramps, speed bumps and gutters provided that work is done in-kin to closely match existing materials and forms and provided that there are only minimal changes in the dimensions and configurations of these features;
- 20. Repair, replacement and installation of the following, regardless of their location within or adjacent to an historic district:
  - a. Park furniture, including benches, picnic tables, chairs, planter boxes, barbecue pits and trellises.
  - b. Outdoor yard improvements, including play structure, matting, fencing, gates, play ground lighting, drinking fountain, play ground equipments, path of travel and ramps.
  - c. Landscaping, including tree planting, tree pruning, shrub removal, play court resurfacing or sodding, irrigation, murals and painting of game lines for school play yards and grounds.

- 21. Repair, replacement or installation of water, gas, storm, and sewer lines when the work qualifies as an exemption pursuant to Stipulation XI.B.
- 22. Acquisition of properties which is limited to the legal transfer of ownership with no physical improvements proposed;
- 23. Temporary bracing or shoring;
- 24. Anchoring of masonry walls to floor systems so long as anchors are embedded and concealed from exterior view such as in the HILTI systems;
- 25. Stabilization of foundations and addition of foundation bolts;
- 26. Rental and installation of scaffolding;
- 27. Installation of temporary, reversible barriers such as chain link fences and polyethylene sheeting or tarps;
- 28. Repair and replacement of any interior or exterior elements when the repair or replacement is done in-kind to closely match existing materials.

# APPENDIX B STANDARD MITIGATION MEASURES AND ADVERSE EFFECTS

When deemed appropriate by the City in consultation with the SHPO, the City and the SHPO may develop and execute without ACHP participation a written Standard Mitigation Measures Agreement ("SMMA") that includes one or more of the following Standard Mitigation Measures (SMMs) for Undertakings not listed in Stipulation IX.B. The City must submit copies of all fully executed SMMA's to the SHPO and retain copies of all such SMMA's in accordance with Stipulations IX.A.2 and XIX.A of this PA.

- A. Prior to demolition, alteration or relocation of an Historic Property, the City shall:
  - 1. Contact the Historic American Buildings Survey (HABS)/Historic Area Engineering Record (HAER)/Historic American Landscape Survey (HALS) Coordinator, Oakland office of the Pacific Western Regional Office of the National Park Service, or its successor to determine what level and kind of recordation is required for the Property. Unless otherwise agreed to by HABS/HAER, the City shall ensure that all documentation is completed and accepted by HABS/HAER before it authorizes the activity that would adversely affect the Property to proceed, and that copies of this documentation are made available to the SHPO and to appropriate local archives designated by the SHPO; OR
  - 2. Record the Property in accordance with a Recordation Plan ("RP") developed by the SHPO.
    - a. At a minimum, RPs shall establish recordation methods and standards.
    - b. The City shall consult with the SHPO to identify appropriate archives where the City will deposit copies of the recordation materials.
    - c. The City and the SHPO may mutually agree to waive the recordation requirement if the affected Historic Properties will be substantially repaired in accordance with the Standards.
- B. The City, in consultation with the SHPO, shall identify appropriate parties to receive salvaged architectural features. The City shall ensure that significant architectural features are salvaged before demolition or alteration and that they are property stored and protected. When feasible and appropriate, salvaged architectural features shall be reused in other preservation projects.
- C. The City shall ensure that, where the SHPO has determined that the treatment of the Historic Properties or the design of the new buildings cannot feasibly meet the Standards or any SHPO-approved design guidelines, the work shall be carried out in

- accordance with construction documents or work write-ups that have been reviewed and approved by the SHPO.
- D. The City shall ensure that a Marketing Plan ("MP") proposed either by the City or the SHPO is implemented before demolition or relocation of Historic Properties is authorized. The MP shall include those elements specified in Items 1-4, pages 33-34 of the ACHP"s Publication, Preparing Agreement Documents (1989). The City shall review all purchase offers in consultation with the SHPO.

# APPENDIX C DEFINITIONS

"Act"	"Act" means the National Historic Preservation		
	Act of 1966, as amended, 16 U.S.C. §470.		
"ACHP"	"ACHP" means the Advisory Council on		
	Historic Preservation or a Council member or		
	employee designated to act for the Council.		
"Agency Official"	"Agency Official" means the Federal agency		
	head or a designee with authority over a		
	specific Undertaking, including any State or		
	local government official who has been		
	delegated legal responsibility for compliance		
	with §106 and §110(f) in accordance with law.		
"Archaeological Site Records and Literature	"Archaeological Site Records and Literature		
Search" (ARLS)	Search" means the document search for the		
	Undertaking"s APE completed by the Eastern		
	Archaeological Information Center of the		
	California Historical Resources Information		
	System at the University of California,		
	Riverside ("IC"), or its successors.		
"Area of Potential Effects" (APE)	"Area of Potential Effects" means the		
	geographic area or areas within which an		
	Undertaking may cause changes in the		
	character or use of historic properties, if any		
	such properties exist.		
"Certified Local Government"	"Certified Local Government" means a city or		
	county that has been certified by the National		
	Park Service pursuant to §101 of the National		
	Historic Preservation Act and its implementing		
	regulations found at 36 CFR Part 61.		
"City"	"City" means the City and County of San		
	Francisco.		
"Historic Property"	"Historic Property" means any prehistoric or		
	historic district, site, building, structure, or		
	object included in, or eligible for inclusion in,		
	the National Register of Historic Places. The		
	term includes, for purposes of this PA,		
	artifacts, records, and remains that are related		
	to and located within such properties. The		
	term "eligible for inclusion in the National		
	Register" includes both properties formally		
	determined as such by the Secretary of the		
	Interior and all other properties that meet		
	National Register of Historic Places listing		
	criteria.		

"Local Government"	"Local Government" means a city, county,		
Local Government			
	parish, township, municipality, borough, or		
	other general purpose political subdivision of a		
	State.		
"National Register Criteria"	"National Register Criteria" means the criteria		
	established by the Secretary of the Interior for		
	use in evaluating the eligibility of properties		
	for the National Register (36 CFR Part 60).		
"National Register of Historic Places" (NRHP)	"National Register of Historic Places" (NRHP)		
, , ,	maintained by the Secretary of the Interior and		
	administered by the National Parks Service, is		
	the official list of the Nation"s cultural		
	resources worthy of preservation.		
"National Register"	"National Register" means the National		
National Register	Register of Historic Places maintained by the		
(C) 1:	Secretary of the Interior.		
"Programmatic Agreement Compliance	"Programmatic Agreement Compliance		
Report" (PACR)	Report" (PACR) means the report provided		
	twice a year to the SHPO, ACHP, and U.S.		
	Department of Housing and Urban		
	Development ("HUD") which summarizes		
	activities carried out under the terms of the		
	Programmatic Agreement.		
"Programmatic Agreement" (PA)	"Programmatic Agreement" means the		
	agreement pursuant to 36 CFR §800.14(b),		
	between the City, SHPO and Advisory Council		
	on Historic Preservation to allow for expedited		
	review of HUD funded projects affecting		
	cultural resources.		
"Secretary"	"Secretary" means the Secretary of the Interior		
"Standard Mitigation Measures Agreement"	"Standard Mitigation Measures Agreement"		
(SMMA)	means the mitigation agreement executed		
(SIVIVIA)			
	between the City and the SHPO without ACHP		
((2) 1 1 2	participation.		
"Standards"	"Standards" meant the Secretary of the		
	Interior's Standards for the Treatment of		
	Historic Properties with Guidelines for		
	Preserving, Rehabilitating, Restoring, &		
	Reconstructing Historic Buildings.		
"State Historic Preservation Officer" (SHPO)	"State Historic Preservation Officer" means the		
	State historic rieservation Officer means the		
	official appointed or designated pursuant to		
	official appointed or designated pursuant to		
	official appointed or designated pursuant to §101(b)(1) of the Act to administer the State		
	official appointed or designated pursuant to §101(b)(1) of the Act to administer the State Historic Preservation program or a		
	official appointed or designated pursuant to \$101(b)(1) of the Act to administer the State Historic Preservation program or a representative designated to act for the State		
"Undertaking"	official appointed or designated pursuant to §101(b)(1) of the Act to administer the State Historic Preservation program or a		

Program that can result in changes in the
character or use of historic properties, if any
such historic properties are located in the area
of potential effects. The project, activity, or
program must be under the direct or indirect
jurisdiction of a Federal agency or licensed or
assisted by a Federal agency. Undertakings
include new and continuing projects, activities,
or programs and any of their elements not
previously considered under Section 106.

Appendix 4.6G SHPO Concurrence. October 11, 2012.
RE: Potrero Housing Complex, 1033
Texas Street and 1106-1120 Wisconsin
Street, Determination of Eligibility.

HUD120921C

# OFFICE OF HISTORIC PRESERVATION DEPARTMENT OF PARKS AND RECREATION

1725 23<sup>rd</sup> Street, Suite 100 SACRAMENTO, CA 95816-7100 (916) 445-7000 Fax: (916) 445-7053 calshpo@parks.ca.gov www.ohp.parks.ca.gov

October 11, 2012



REPLY TO: HUD120921C

Olson Lee Director Mayor's Office of Housing City and County of San Francisco 1 South Van Ness Avenue San Francisco, CA 94103

Dear Mr. Lee:

RE: POTRERO HILL HOUSING COMPLEX, 1033 TEXAS STREET AND 1106-1120 WISCONSIN STREET, DETERMINATIONS OF ELIGIBILITY

Thank you for consulting me pursuant to Stipulation VII of the Programmatic Agreement by and among the City and County of San Francisco, the California Historic Preservation Officer, and the Advisory Council on Historic Preservation Regarding Historic Properties Affected by Use of Revenue from the Department of Housing and Urban Development Part 58 Programs.

The City has determined that two properties within the Area of Potential Effects for the undertaking known as the redevelopment of the Potrero Housing Complex on the southeast slope of Potrero Hill.

The City has determined that the residential property located at 1033 Texas Street is eligible for inclusion in the National Register of Historic Places under criterion C at the local level of significance as an important example of a Folk Victorian type in San Francisco. I do not object to your determination.

The City has also determined that Starr King Elementary School located at 1106-1120 Wisconsin Street is eligible for inclusion in the National Register of Historic Places under criterion C at the local level of significance as an important example of Mid-Century Modern architecture in San Francisco. I do not object to your determination.

If you have questions, do not hesitate to contact Lucinda Woodward, Supervisor of the Local Government Unit, at (915) 445-7028 or at <a href="mailto:lwoodward@parks.ca.gov">lwoodward@parks.ca.gov</a>.

Sincerely.

Jenan Saunders

Acting State Historic Preservation Officer

Appendix 4.6H Stipulation XI Letter. February 11, 2014. SHPO. NWIC File No. 11-0390. HUD120921C

# Mayor's Office of Housing and Community Development

City and County of San Francisco



Edwin M. Lee Mayor

Olson Lee
Director

February 11, 2014

Carol Roland-Nawi, Ph.D State Historic Preservation Officer Attn: Lucinda Woodward Office of Historic Preservation California Department of Parks and Recreation 1725 23rd Street, Suite 100 Sacramento, CA 95816

Re: Potereo HOPE SF Master Plan

NWIC File Number: 11-0390

HUD12O921C

Dear Dr. Roland-Nawi:

The Mayor's Office of Housing of the City and County of San Francisco is proposing to redevelop the Potrero Housing Complex on the southeast slope of Potrero Hill in San Francisco. The proposed project would replace 606 existing housing units; incorporate additional affordable housing and market-rate homes into the community; and add amenities such as open space, retail opportunities, and neighborhood services. Including the 606 public housing units, the proposed project would build up to 1,700 homes. The Potrero Housing Complex was evaluated for eligibility in the National Register of Historic Places in July 2011 and was determined ineligible for listing by the San Francisco Planning Department.

The development of the Undertaking would involve federal funds subject to regulation by 24 CFR Part 58 and thus would be subject to the Programmatic Agreement executed in January 2007 by and among the City and County of San Francisco, the California State Historic Preservation Officer, and the Advisory Council on Historic Preservation Regarding Historic Properties Affected By Use Of Revenue From The Department Of Housing And Urban Development Part 58 Programs (2007 PA).

#### IDENTIFICATION AND EVALUATION OF HISTORIC PROPERTIES

On October 11, 2012 your office advised MOH that it did not object to our determination of eligibility of certain properties within the Area of Potential Effects. I have enclosed that letter for your convenience..

1 South Van Ness Avenue – Fifth Floor, San Francisco, CA 94103 Phone: (415) 701-5500 Fax: (415) 701-5501 TDD: (415) 701-5503 • www.sfgov.org/moh

#### CONSIDERATION AND TREATMENT OF ARCHEOLOGICAL RESOURCES

The Undertaking will involve ground disturbing activities that have the potential to affect archeological resources. Per Stipulation XI of the PA, (Consideration And Treatment Of Archeological Resources) MOHCD requested that the Northwest Information Center of the California Historical Resources System at Sonoma State University, Rohnert Park, California, ("IC") conduct a records search for the Undertakings APE. The IC responded on Ocotber 24, 2011, and recommended that that a qualified archaeologist conduct further archival and field study to identify cultural resources.

In accordance with Stipulation XI.D, I am requesting your comments on this recommendation. Enclosed with this letter please find a copy of the IC letter.

Sincerely,

Eugene T. Flannery Environmental Compliance Manager Mayor's Office of Housing and Community Development

Enclosures